#### ORIGINAL PAPER

# Soft bottom species richness and diversity as a function of depth and iceberg scour in Arctic glacial Kongsfjorden (Svalbard)

Jürgen Laudien · Marko Herrmann · Wolf E. Arntz

Received: 5 April 2006 / Revised: 29 January 2007 / Accepted: 5 February 2007 © Springer-Verlag 2007

Abstract Macrozoobenthic soft-sediment communities of central Arctic Kongsfjorden inhabiting six depth zones between 5 and 30 m were sampled using SCUBA-diving during June-August 2003 and analysed comparatively. About 63 taxa were found, nine of which had not been reported for Kongsfjorden and four for Svalbard. Suspension feeding or surface and sub-surface detritivorous polychaetes and deposit-feeding amphipods were dominant. Only 11 of the 63 taxa (45 species and additional 18 families not further identified) inhabited the complete depth range. Biomass ranged from 3.5 to 25.0 g ash free dry mass  $m^{-2}$  and mean Shannon diversity (Log e) was 2.06. Similarity clustering from abundance and biomass data showed a significant difference between the shallow station (5 m) and the rest. The latter formed two sub-groups (10-20 and 25-30 m). Depth is irrevocably correlated with icescouring. Thus the differences in diversity together with the predicted iceberg scour intensity support the 'intermediate disturbance hypothesis' indicating that habitats impacted by moderate iceberg scouring enable higher diversity. In contrast, biotopes frequently affected only host pioneer communities, while mature, less diverse assemblages dominate depths of low impact.

J. Laudien (⋈) · M. Herrmann · W. E. Arntz Alfred Wegener Institute for Polar and Marine Research, P.O. Box 120161, 27515 Bremerhaven, Germany e-mail: Juergen.Laudien@awi.de

M. Herrmann

e-mail: Marko.Herrmann@awi.de

W. E. Arntz

e-mail: Wolf.Arntz@awi.de

**Keywords** Biodiversity · Feeding modes · Ice-scouring · Intermediate disturbance hypothesis · Macrozoobenthos · Soft-sediment

#### Introduction

Descriptions of species assemblages and biodiversity are crucial to understand faunistic community modifications in the frame of global and regional environmental changes. Marine species diversity in the northern hemisphere generally declines from low to high latitudes (Thorson 1957; Brattegard and Holthe 1997; Roy et al. 1998; Gray 2001). However, environmental and biotope complexity may favour biodiversity on small scale. Furthermore, intermediate biological and physical disturbance increases diversity (Connell 1978; Connell and Keough 1985; Zacharias and Roff 2001). In this vein coastal shallow water communities are particularly attractive for biodiversity studies since these sites are primarily affected by environmental changes and serve as small-scale in situ laboratories (Dayton 1990; Arntz et al. 1997).

Shallow coastal communities within the polar range experience relatively constant temperatures and salinity, but have seasonal pulses of primary production and siltation. The light regime, currents and water depth are further structuring factors. Water depth is important (e.g. Gutt et al. 1999; Sahade et al. 1998; Barnes and Brockington 2003) however often superposed by other factors (Gulliksen and Svensen 2004) like therewith-connected iceberg scouring. As a disruptive force this has a huge structuring effect on benthic communities, both in the Antarctic (e.g. Conlan et al. 1998; Peck et al. 1999; Gutt 2001; Gutt and Piepenburg 2003) and the Arctic (e.g. Holte et al. 1996; Barnes 1999; Weslawski et al. 1999; Laudien et al. 2004). The



impact on benthic communities varies, however, with latitude, geography, depth, site exposure, local current regimes and substrates reflected in a high variability both on temporal and regional scales.

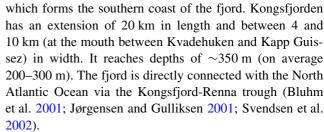
The Arctic glacial Kongsfjorden (northwest Spitsbergen) receives icebergs (including bergy bits sensu Armstrong et al. 1966) calved from five tidewater glaciers (Liestøl 1988; Dowdeswell and Forsberg 1992) including Kongsbreen, which is the most active glacier in the Svalbard archipelago (Lefauconnier et al. 1994). Regularly, icebergs score the benthic realm leading to ploughing up of the sediment and thus strongly affecting the benthic faunal distribution and diversity in small-scale (e.g. Holte et al. 1996; Wlodarska et al. 1996). Benthic soft bottom communities populating these unstable bottoms at medium and deeper zones have been described from several glacial or glaciofluvial fjords of Spitsbergen (e.g. Gulliksen et al. 1984; Kendall and Aschan 1993; Wlodarska-Kowalczuk et al. 1998). However, information on benthic communities inhabiting grounds shallower than 25 m is scarce and covers Hornsund and Skoddebukta (Gromisz 1983; Włodarska et al. 1996) whereas Sahade et al. (2004) analysed only soft sediment macroepifauna of shallow Kongsfjorden. Descriptions of macrozoobenthic infaunal communities of this fjord exist from areas exceeding 30 m depth, available for ship operations (Wlodarska-Kowalczuk et al. 1998, 2005; Kendall et al. 2003; Włodarska-Kowalczuk and Pearson 2004). Shallow water soft bottom macrofaunal communities have only recently received attention but, were not sampled quantitatively (Kaczmarek et al. 2005).

With the present study we aim to quantitatively describe macrobenthic soft-sediment epi- and infaunal associations of six contiguous zones from 5 to 30 m. We compare the taxonomic and zoogeographical composition, biomass and diversity as well as feeding modes of the dominating species. Dissimilarities in communities are determined by cluster analysis using abundance and biomass data. Assuming that biodiversity is modulated by iceberg scouring and in line with the 'intermediate disturbance hypothesis' (Connell 1978), benthic habitats impacted by moderate iceberg scouring should enable higher diversity. In contrast, biotopes frequently affected by scouring should primarily host pioneer communities.

### Materials and methods

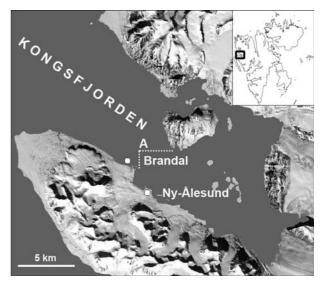
Study area

Sampling was carried out at Brandal (78°58.53'N, 11°51.35'E), a site located in central, glacial Kongsfjorden (west coast of Spitsbergen, Arctic). The study area is situated on the north-eastern edge of the Brøgger Peninsula,



Semidiurnal tides of the fjord system range between 1.5 and 2 m and only weak currents prevail. Mean sea surface temperature slightly exceeds 0°C, while maximal values may reach 6°C in summer; the temperature at the 20 m isobath is 3.6°C (Bluhm et al. 2001). During summer the 34 isohaline is located at 5 m depth. Icebergs and growlers are present throughout the year and rarely exceed 20 m in length or 5 m in height (Dowdeswell and Forsberg 1992). A comprehensive description of the physical environment can be found in Svendsen et al. (2002) and Hanelt et al. (2004); ecological information on Kongsjorden is broadly compiled in Hop et al. (2002).

Off Brandal (Fig. 1), the extensive flat soft-sediment bottom of apparently uniform character slopes only slowly within the first 50 m from the coast, followed by a steeper incline. Sediments consist of a sand-clay mixture of quite homogenous granulometric characteristics throughout the fjord (Wlodarska-Kowalczuk and Pearson 2004) and appear well oxygenated. In a nearby station (<1 km distance) M. Zajaczkowski (unpublished data, fide Wlodarska-Kowalczuk and Pearson 2004) measured a POC/PON value of 7.6, which indicates the existence of fresh marine detritus. Irregularly ice-transported boulders can be found forming



**Fig. 1** Landsat TM image of Kongsfjorden on Spitsbergen, Svalbard archipelago (modified from Svendsen et al. 2002). The study site Brandal, the village Ny-Ålesund and transect A of Dowdeswell and Forsberg (1992, see Discussion) are indicated



substrate for hard-bottom fauna and flora (e.g. *Acrosiphonia* aff. *flagellata*, *Laminaria digitata* and *Phycodrys rubens*) communities in the soft bottom habitat (Whittington et al. 1997; Lippert et al. 2001).

#### Macrozoobenthos

Five replicated soft bottom samples were collected along six isobathic transects (5, 10, 15, 20, 25 and 30 m) using SCUBA-diving. A quadratic metal frame (20 cm side length and 20 cm deep) was used to surround a small area of soft bottom, which was thereafter removed by an airlift system. This device was constructed using a pvc tube (6 cm in diameter and 80 cm of length with an "n"-shaped end at the upper edge), a compressed-air injection unit connected to a 200 bar dive tank and an attached retaining bag (0.5 mm mesh size). The collected material was immediately separated in the laboratory and species preserved in 70% ethanol. Thereafter, organisms were identified and counted under a binocular microscope. Species accumulation curves (sensu Gray 2001) were plotted to exploit the cumulative number of different species observed—as each a priori ordered new sample is added-against increased sampling area. The plots indicate the minimum number of cores needed to detect >90% of the soft bottom fauna (Magurran 2004). After blotting on filter paper biomass (including shells) of the different taxa was assessed from a preserved sub-sample before drying to mass constancy at 60°C, estimations of the dry mass (DM) and ignition in a muffle furnace at 500°C for 24 h for ash free dry mass (AFDM). Percentages of species in comparison to the total faunal abundances were estimated for the five bathymetric zones separately. For each sample the Shannon-Wiener diversity index (H', Log e) was determined from abundance data. Thereafter, multivariate community analyses were employed utilizing the PRIMER Version 6 package (Clarke and Gorley 2006). Before calculating Bray-Curtis similarities, data were square root transformed. Using group average linkage, sample classifications were achieved and thereafter samples related to each other identified based on the resulting dendrogram. By means of a similarity analysis (one-way ANOSIM, 95% confidence interval, Clarke and Gorley 2006) statistical differences were identified. Thereafter, SIMPER (Clarke and Gorley 2006) was used to identify characteristic species, which are contributing most to the statistical dissimilarity among samples. Differences in species richness between the six bathymetric transects were tested using one-way ANOVA. Furthermore, species were classified into five feeding modes (omnivores, carnivores, sub-surface detritivores, surface detritivores and suspension feeders) according to the literature (Syvitski et al. 1989; Aitken 1990; Gromisz and Legezynska 1992; Schmid and Piepenburg 1993). Species were assigned to four zoogeographical groups (Arctic, Arctic-boreal, boreal and cosmopolitan) according to the literature (Gajewska 1948; Rózycki 1991; Weslawski 1991; Anisimova et al. 1992; Gromisz and Legezynska 1992). All data of this study are available via the internet (Herrmann 2004; Herrmann and Laudien 2004).

### Results

Species-accumulation curves (sensu Gray 2001; Fig. 2) show that the five replicates sampled were sufficient to include >90% of the soft-sediment species as they already level at 3–4 cores. Annelids comprise 79%, molluscs 11%, crustaceans 8%, echinoderms 1%, and others (including priapulids, sipunculids, anthozoans and ascidians) contribute less than 1% of the 45 known species and additional 18 families not further identified. Concerning the number of individuals, annelids made up 84% of the specimens, molluscs 10%, crustaceans 3%, echinoderms 1%, and others <2%. Table 1 summarizes all taxa and their biomasses, also showing that eleven species populated the full depth range studied. The bulk of amphipods (80%) inhabited the 5 m depth zone in association with the bivalve Cyrtodaria siliqua, which was only found at shallow depth. In contrast the bivalve Ciliatocardium ciliatum, the gastropod Oenopota sp. and the polychaetes Amphitrite cirrata and Orbinia sp. only occurred at 30 m.

The SIMPER analyses revealed that *Scoloplos armiger* (11–22%) and *Dipolydora quadrilobata* (14–31%) characterize the community of all other depth zones, while the shallow habitat was dominated by *Crassicorophium crassicorne* (32%) and *Spio armata* (26%). *Euchone analis* dominated at 10 and 15 m (14 and 10%), *S. armata* at 10 and 20–30 m (11–14%) and *Chaetozone setosa* at 20–30 m (11–14%). Only five species were categorized as Arctic species, 34 as Arctic-boreal, and 20 as cosmopolitans (three taxa could not be classified). The whole depth range was

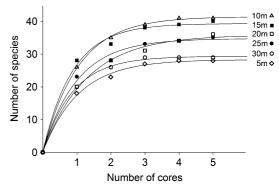


Fig. 2 Species-accumulation curves of six depths (5–30 m) showing that curves flatten out at 3–4 cores



**Table 1** Mean abundance (A, individuals m<sup>-2</sup>) and biomass (B, g AFDM m<sup>-2</sup>), nd not determined

Taxon	5m		10m		15m		20m		25m		30m	
	$\overline{A}$	В	Ā	В	Ā	В	Ā	В	Ā	В	Ā	В
Priapulida												
Priapulus caudatus <sup>d</sup>			21	0.085	10	0.042	21	0.085	21	0.085		
Sipunculida												
Sipunculida indet.					10	n.d.						
Anthozoa												
Edwardsia fusca <sup>a,d</sup>			63	8.682	10	1.447	10	1.447				
Mollusca												
Astarte borealis									10	3.104		
Astarte sulcata <sup>a,d</sup>	21	0.075	21	0.075	31	0.113	10	0.038				
Axinopsida orbiculata <sup>d</sup>	10	0.003	10	0.003	271	0.073	10	0.003	302	0.081	326	0.087
Chaetoderma nitidulum <sup>d</sup>									10	n.d.		
Ciliatocardium ciliatum <sup>d</sup>											13	n.d.
Crenella decussata <sup>d</sup>	21	0.001	313	0.148	448	0.196	73	0.051	156	0.077	273	0.129
Cryptonatica affinis <sup>d</sup>			10	0.012	21	0.024						
Cylichna cf. arctica <sup>a,d</sup>	52	0.060	21	0.024	73	0.083	52	0.060	10	0.012	26	0.030
Cyrtodaria siliqua <sup>b,d</sup>	52	0.040										
Hiatella rugosa <sup>b,d</sup>	42	0.635	52	0.005	135	0.040	115	0.203			39	0.005
Liocyma fluctuosa <sup>d</sup>	73	0.378	10	0.054	10	0.054	10	0.054				
Macoma sp.			31	0.035	31	0.035	21	0.023	52	0.058	13	0.014
Montacuta sp. <sup>d</sup>	94	0.011					42	0.029			78	0.008
Oenopota simplex <sup>a,d</sup>	42	0.048	21	0.024	10	0.012	10	0.012				
Oenopota sp.d											26	0.030
Polinices pallidus <sup>d</sup>									10	0.012	13	0.015
Serripes groenlandicus <sup>d</sup>			31	0.882	42	1.176	10	0.294	31	0.882		
Thracia septentrionalis <sup>a,d</sup>	10	0.002	10	0.002	10	0.002			10	0.002	13	0.003
Polychaeta												
Ampharete cf. baltica					42	0.045	31	0.034	229	0.249	378	0.410
Amphitrite cirrata											13	1.679
Apistobranchus tullbergi <sup>d</sup>					10	n.d.			10	n.d.	65	n.d.
Brada villosa <sup>d</sup>			52	0.117	21	0.298	10	0.006	31	0.005		
Chaetozone setosa <sup>d</sup>	10	0.004	354	0.151	531	0.351	635	0.572	781	0.234	469	0.141
Chone sp.					10	0.073	42	0.291	52	0.363		
Dipolydora quadrilobata <sup>a</sup>	73	0.012	1188	0.198	2344	0.390	1906	0.317	3583	0.596	2018	0.336
Eteone spetsbergensis			10	0.127								
Eteone flava			94	0.247	198	0.668	198	0.623	135	0.397	117	0.344
Euchone analis <sup>d</sup>	167	0.435	1031	1.278	1000	1.039	365	0.540	167	0.208	117	0.146
Glycera capitata <sup>d</sup>							10	n.d.				
Lumbrineris sp.	10	0.133	73	0.933	83	1.066	31	0.400	146	1.865	130	1.665
Maldanidae 1 indet. <sup>c</sup>									31	0.299		
Maldanidae 2 indet.			177	1.692	417	3.982	271	2.588	188	1.792	65	0.622
Marenzelleria wireni <sup>b</sup>	10	0.017	10	0.017								
Ophelia limacina <sup>d</sup>	10	n.d.	52	n.d.	42	n.d.			21	n.d.		
Ophelina sp.	10	n.d.	83	n.d.	63	n.d.	10	n.d.	73	n.d.	39	n.d.
Orbinia sp.											13	0.259
Paraonidae indet.									10	n.d.		
Phyllodoce groenlandica <sup>d</sup>			52	1.935	42	1.781	10	0.393				



Table 1 continued

Taxon	5m		10m		15m		20m		25m		30m	
	$\overline{A}$	В	$\overline{A}$	В	$\overline{A}$	В	Ā	В	$\overline{A}$	В	$\overline{A}$	В
Polynoinae indet.			31	0.098	21	0.065					13	0.041
Praxillella praetermissa <sup>d</sup>	10	n.d.	31	n.d.			21	n.d.				
Scalibregma inflatum	21	0.121	21	0.121			10	0.060	10	0.060	39	0.227
Scoloplos armiger <sup>d</sup>	83	0.138	1271	2.097	1927	1.985	1906	2.217	1167	0.612	534	0.280
Sigalionidae indet.					21	0.344	10	0.172			13	0.215
Spio armata	365	0.317	385	0.335	323	0.281	750	0.652	1083	0.942	508	0.442
Spio filicornis			10	0.028	10	0.028	21	0.056	42	0.111		
Travisia forbesii <sup>d</sup>	115	0.699	156	0.783	167	0.349	63	0.082	42	0.019	13	0.006
Crustacea												
Anonyx nugax <sup>d</sup>	63	0.167	10	0.066					10	0.066	26	0.165
Crassicorophium crassicorne <sup>a,d</sup>	729	0.079	10	0.001								
Onisimus edwardsi <sup>d</sup>	31	0.009			10	0.003	10	0.003	21	0.006		
Paroediceros lynceus <sup>d</sup>	42	0.066	10	0.016								
Protomedia sp. <sup>a</sup>	42	0.013	10	0.003			21	0.006			52	0.016
Priscilla armata <sup>b</sup>	52	0.011	10	0.002								
Monoculodes sp.									31	n.d.		
Ischyrocerus megalops			10	0.003	21	0.007						
Synidothea nodulosa <sup>a,d</sup>			21	0.048	31	0.071			21	0.048		
Sclerocrangon boreas <sup>d</sup>									10	1.65		
Echinodermata												
Chiridota laevis			31	1.936	104	6.442	21	1.290				
Holothuroidea indet.					10	n.d.						
Ophiura robusta <sup>d</sup>			135	0.801	208	1.232	31	0.185	10	0.062		
Ascidiacea												
Pelonaia corrugata			21	0.830	31	1.246	10	0.415				

<sup>&</sup>lt;sup>a</sup> Taxon not reported for Kongsfjorden

characterised by a similar zoogeographical species composition with around 8% Arctic representatives, 58% Arctic-boreal and 34% cosmopolitans, which is consistent with biogeographical relationships of macroalgae in the same fjord (Wiencke et al. 2004).

The overall mean macrozoobenthos abundance was 6,296 individuals m<sup>-2</sup> with minimal values at 5 m depth (2,260 individuals m<sup>-2</sup> and 28 species), followed by the 30 m transect (5,443 individuals m<sup>-2</sup> and 29 species). Intermediate depths showed increased abundances and species richness (10 m: 5,969 individuals m<sup>-2</sup> and 42 species; 15 m: 8,802 individuals m<sup>-2</sup>, 41 species; 20 m: 6,781 individuals m<sup>-2</sup>, 36 species; 25 m: 8,521 individuals m<sup>-2</sup> and 35 species) (Fig. 3; Table 1). Species richness differed significantly between the shallowest and the 10 and 15 m transects, respectively (ANOVA, P < 0.05). Mean diversity was 2.06 (0.12 SE), and ranged between 1.85 (0.28 SE) at

25 m and 2.19 (0.29 SE) at 10 m. Highest evenness was detected at 5 m (0.82  $\pm$  0.01 SE) and lowest at 25 m (0.67  $\pm$  0.02 SE). Minimal biomass was 3.5 g m $^{-2}$  (5 m) and maximum biomass 25.0 g m $^{-2}$  (15 m) AFDM.

The cluster analysis of both abundance and biomass data indicated a huge difference between the 5 m samples and all other transects (Fig. 4, dendrogram for biomasses appears similar and is therefore not shown). The latter group can be sub-divided into the medium depth stations (10–20 m) and the deeper stations (25, 30 m).

## Discussion

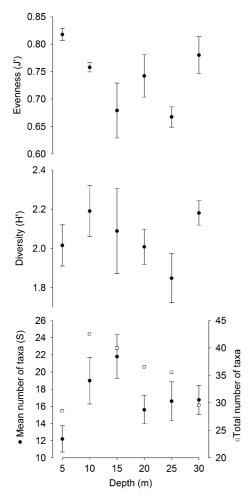
The soft-sediment off Brandal, Kongsfjorden was inhabited by 63 taxa. Nine of these had not previously been identified and published for this fjord and four (the polychaete worm



<sup>&</sup>lt;sup>b</sup> Taxon not reported for Svalbard according to Gulliksen et al. (1999), Kaczmarek et al. (2005) and http://www.iopan.gda.pl/projects/biodaff/ EMBS-04.html

<sup>&</sup>lt;sup>c</sup> Most likely *Praxillella praetermissa* (A. Bick, Univ. Rostock, personal communication)

<sup>&</sup>lt;sup>d</sup> Referencexemplar (for numbers see Herrmann 2004) of the Museum für Naturkunde der Humboldt-Universität zu Berlin



**Fig. 3** Evenness (J'), Shannon diversity (H', Log e) as well as mean  $(filled\ circle)$  and total  $(open\ square)$  number of taxa of macrobenthos at six different depths  $(5-30\ \text{m})$  of the soft bottom habitat Brandal (Kongsfjorden, Spitsbergen)

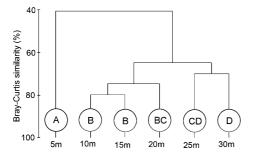


Fig. 4 Dendrogram resulting from cluster analysis of Bray–Curtis similarities using abundance data of soft bottom macrobenthos. Depth zones sharing a letter do not differ significantly (one-way ANOSIM, P < 0.05)

Marenzelleria wireni, the amphipod Priscilla armata and the bivalves Hiatella rugosa, C. siliqua) had not been reported for Svalbard yet. However, 45% of the present taxa were also found inhabiting shallow soft bottoms located between 5 and 50 m depth near Blomstrand Island

(distance 5.6 km), Gluudneset (distance 6.3 km) and Dyrevika-Conwaybreen glacial bay (distance 11.0 km) (Kaczmarek et al. 2005). In spite of this, the common taxa constitute a relatively low fraction (23%) of the 122 benthic macroinvertebrates composing the soft bottom association inhabiting the central Kongsfjorden coast recorded during the previous study (Kaczmarek et al. 2005). The present investigation, however, analysed the sand-clay bottom in a narrower depth range (5–30 m versus 5–50 m depth), included a smaller sampling area (two orders of magnitude less), sampled quantitatively by a suction device versus dredging and did not aim to present an overall description of the soft bottom benthos of Kongsfjorden. The main objective of the study was to describe the fauna quantitatively and detect possible diversity dissimilarities between bathymetric zones differently affected by ice-scouring.

Both shallow water surveys revealed that *Axinopsida orbiculata* is an abundant bivalve, which was presently found already at 5 m. However, this thyasirid bivalve increased its density towards deeper stations. Hence, it was also recorded on soft bottoms of Kongsfjorden between 50 and 70 m (Wlodarska-Kowalczuk et al. 1998) and characterises the species association transitional between the glacial bay community impacted strongly through inorganic sedimentation and the associations inhabiting the central basin and experiencing low levels of sedimentation (Wlodarska-Kowalczuk and Pearson 2004; Wlodarska-Kowalczuk et al. 2005).

The present abundances of the polychaetes C. setosa and Paraonidae indet. at 25 m (781 and 10 individuals m<sup>-2</sup>) are agreement with abundances of 739 11 individuals m<sup>-2</sup>, respectively, recorded in the deeper study (Wlodarska-Kowalczuk et al. 1998). The former polychaete species was the most abundant taxon in the shallow water dredging survey (Kaczmarek et al. 2005) but ranked after D. quadrilobata, S. armiger and S. armata only in fourth position in the present study. It can be found throughout the fjord with increasing dominance towards the glaciers (Wlodarska-Kowalczuk and Pearson 2004; Wlodarska-Kowalczuk et al. 2005) and has been identified as typical in open coastal glacial bays and fjords of Spitsbergen (Kenall and Aschan 1993, Wlodarska-Kowalczuk et al. 1998; Wlodarska-Kowalczuk and Pearson 2004). The bivalves Macoma sp. and Liocyma fluctuosa were only found in the present and previous shallow sub-tidal Kongsfjorden study located further away from the main glacier outflows (Kaczmarek et al. 2005). They were also recorded in Julibukta, Skoddebukta and Bettybukta (Wlodarska-Kowalczuk et al. 1998) but not in the Kongsfjorden survey carried out up to 1 nautical mile (nm) from the glacier fringe. The distance of the sampling location in relation to the glacier front may explain this pattern: both bivalves require coarser sediments (Ockelmann 1958) and less turbid



waters (Kaczmarek et al. 2005) and thus sites, where they were observed are located at greater distance from the glaciers (Brandal is  $\sim$ 8.5 nm off the glacier). Svendsen et al. (2002) detected maximum fluxes of particulate inorganic matter (PIM, 800 g m<sup>-2</sup> day<sup>-1</sup>) in front of the Kongsbreen glacier fringe during a study conducted along Kongsfjorden. The sediment load dropped steadily with distance and was lower than  $20 \text{ g m}^{-2} \text{ day}^{-1}$  at 5.5 nm from the glacier margin. Sedimentation has been shown to have a structuring effect on the distribution of macrobenthic communities (Gorlich et al. 1987; Wlodarska-Kowalczuk and Pearson 2004; Wlodarska-Kowalczuk et al. 2005) and especially on bivalves as inorganic material is particularly stressful to most suspension feeders. It affects their feeding and respiration by clogging the filtering organs and may hinder settlement of larvae (e.g. Moore 1977). Similarly the polychaete worms *Ophelina* sp. and *Maldanidae* 1 indet (unfortunately only parts of the animals were available for taxonomy but most likely they belong to Praxillella praetermissa, A. Bick, personal communication) were abundant in the present Kongsfjorden study and also occurred in fjords sampled at a distance of at least 1.7 nm from the glacier front (Wlodarska-Kowalczuk et al. 1998). This is in line with the observed decrease in species richness along the Kongsfjorden axis towards the glacial sediment source (Kaczmarek et al. 2005). Similar patterns were found on the way to the glacial margins or glaciofluvial outflows in Arctic fjords both for soft and hard bottom communities (Farrow et al. 1983; Kendall 1994; Holte et al. 1996; Wlodarska et al. 1996) and for benthic decapods off the South Patagonian Icefield (Mutschke and Gorny 1999). Likewise, in Potter Cove (King George Island, South Shetlands), where a large amount of PIM is washed from a glacier into the bay (Klöser et al. 1994), an ascidian dominated community is substituting the high Antarctic sponge community, as the former active filter feeders are able to irrigate their filtration unit by mantel contraction in contrast to sponges, which cannot effectively clean their filtering chambers (Sahade et al. 1998).

The soft bottom fauna was dominated by polychaetes and molluscs, both in species number (28 and 18) and individuals (4,544 and 820 individuals m<sup>-2</sup>). Crustaceans inhabited the sediment only in lesser numbers (ten species, 78 individuals m<sup>-2</sup>) revealing a proportion of annelids: molluscs: crustaceans = 8:5:2.9. In contrast to our results and that of Görlich et al. (1987) who also discovered low percentages of crustaceans in glacier-impacted parts of Hornsund, as did Holte et al. (1996) in Gronfjord and Adventfjord, Kaczmarek et al. (2005) recorded a much higher percentage of crustaceans during their dredging survey in Kongsfjorden. The latter sampled indeed a much larger area and reached 50 m depth. For scarce and highly mobile species like crustaceans, dredging might be an

appropriate tool (Syvitsky et al. 1989; Wlodarska et al. 1996; Kaczmarek et al. 2005). The shortcomings of this method are, however, that it does not sample quantitatively and the gear does not penetrate deeply enough into the sediment to collect the majority of the burrowing animals (Holme 1964). This is apparent through the observation that although the sampling area exceeded the present one by two magnitudes, the total number of all 11 common polychaete species collected during the dredging-survey is much lower compared to the present survey. The airlift system operated by scientific divers as used during this study may be a more adequate quantitative method compared to grab-sampling. The latter method revealed even lower proportions of crustaceans, though at deeper bottoms (annelids: molluscs: crustaceans = 8:5:1; Wlodarska-Kowalczuk et al. 1998) and did not sample any necrophagous amphipods (Wlodarska-Kowalczuk and Pearson 2004), although they were collected in the same area by dredging (Kaczmarek et al. 2005).

The soft-sediment fauna is dominated by detritivorous and suspension feeding polychaetes (D. quadrilobata, S. armata and E. analis) and the sub-surface detritivorous polychaete S. armiger, which was also the numerically dominating species in a nearby intertidal and sub-tidal habitat (Bick and Arlt 2005). Furthermore the surface detritivorous and carnivorous amphipod C. crassicorne showed high individual abundances. While  $\sim$ 73% of the fauna collected in the inner basin (38–83 m) was deposit feeding and sub-surface detritivourous (Wlodarska-Kowalczuk et al. 2005), this fraction diminished to 36% at the present site, but at shallower depth (5–30 m) (Fig. 5). Furthermore, suspension feeders became more dominant (from 20.5%, Wlodarska-Kowalczuk et al. 2005 to 27%, present study), which may reflect the reduced impact of PIM sedimentation compared to the areas near the glacier front. This observation is consistent with the common trend that deposit feeders become more prominent with a declining distance to the glacier fringe and intensified glacier activity (Farrow et al.

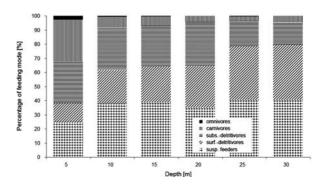


Fig. 5 Percentage of feeding modes of soft bottom macrobenthos at six different depths (5–30 m) at Brandal (Kongsfjorden, Spitsbergen)



1983; Syvitski et al. 1989; Wlodarska-Kowalczuk and Pearson 2004).

Biomass was significantly higher compared to estimates of Wlodarska-Kowalczuk et al. (1998) from their deeper sampling (50-70 m), which was additionally closer to the glacier front (51 and 248 g m<sup>-2</sup> wet mass and 3.5 and 25.0 g m<sup>-2</sup> AFDM: this study; 6 and 11 g m<sup>-2</sup> wet formalin mass: former study). This again supports the observation that effects of sedimentation structure the faunal community. Additionally, decreasing biomasses near the glacial sediment source have also been related to a shortage of food available to the sub-surface detritivorous fauna since primary production is decreased and the proportion of organic matter in the sediment reduced due to a high sedimentation rate (Görlich et al. 1987). The distinctive sampling method (van Veen grab in the former study) and a very small number of samples (N = 2) were also mentioned by Kowalczuk et al. (1998) as possible reasons for underestimations. However, biomass estimates of the study including 23 cores reaching 380 m revealed an even lower mean biomass (4.34  $\pm$  3.77 SD g m<sup>-2</sup> wet formalin mass; Wlodarska-Kowalczuk et al. 2005). The present shallow-water soft bottom biomass values are, however, about one order of magnitude lower than estimates from hard bottom fauna of Kongsfjorden (380-2,300 g m<sup>-2</sup> wet mass; Jørgensen and Gulliksen 2001), which is to be expected since the soft bottom species are relatively small sized.

Shannon diversity ranged between 1.85 and 2.19. Lowest diversity was found in shallow areas and this value is in agreement with 1.64 estimated for even shallower macrofaunal communities (<1 m depth, A. Bick personal communication) analysed by Bick and Arlt (2005). Our highest values were estimated at 10 m. These results are in the range of the dredging survey of Kongsfjorden (Kaczmarek et al. 2005) and very compatible with estimates reported from different Spitsbergen glacial or glaciofluvial bays (Table 2). Dissimilarities in diversity of analogous habitats have been explained again with variable inorganic sedimentation rates (Kendall and Aschan 1993; Wlodarska et al. 1996). However, differences detected during the present study along the depth range between 5 and 30 m must be the consequence of other factors since the maximum distance between the two outer transects was less than 100 m. Thus, differences in sedimentation levels should be negligible and the present observations are somehow related to water depth. Species richness (for 508 species pooled) of the soft bottom fauna from the deeper Norwegian continental shelf is not correlated with water depth or median grain size (Ellingsen 2002) and regression analyses indicated that patterns of change in the macrofauna of Kongsfjorden were unrelated to depth (38-380 m) (Włodarska-Kowalczuk et al. 2005). It is not clear if this result can be applied to shallow water, because it is impossible to discriminate

**Table 2** Ranges of Shannon index (H', Log e), from different glacial or glaciofluvial Spitsbergen bays at sampling depths ranging from 2 to 80 m, modified from Wlodarska-Kowalczuk et al. (1998)

Site	Depth	H'
Kongsfjord (present study)	5–30	1.85-2.19
$Kongsfjord^b$	50-70	1.49
Kongsfjord <sup>c</sup>	5-50	0.57-2.84
Skoddebukta <sup>b</sup>	30–75	1.49-2.54
Yoldiabukta <sup>b</sup>	57–75	1.26-1.48
Julibukta <sup>b</sup>	30-50	2.22-2.30
$Ekmanfjord^b \\$	30-55	2.22-2.31
Tempelfjord <sup>b</sup>	40-80	1.85-2.01
Bettybukta <sup>b</sup>	40-80	0.43-2.11
$Sassenfjord^{d} \\$	30-95	2.6-2.9
Hornsund at Hyrnebreen <sup>e</sup>	5-53	$0.7-1.38^{a}$
Hornsund at Storbreen <sup>e</sup>	18-37	1.2-2.07 <sup>a</sup>
Skoddebukta <sup>f</sup>	2-60	0.38-2.49
Van Mijenfjord <sup>g</sup>	25–75	$2-2.5^{a}$
Raudfjord <sup>g</sup>	25–75	$2.7-3.2^{a}$
Adventfjord <sup>h</sup>	26–52	1.38-1.79

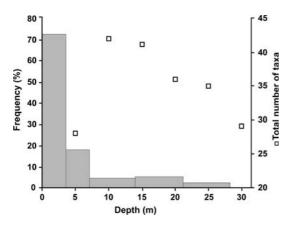
- <sup>a</sup> Values taken from graphs
- b Wlodarska-Kowalczuk et al. (1998)
- c Kaczmarek et al. (2005)
- d Kendall and Aschan (1993)
- <sup>e</sup> Gromisz (1983)
- f Wlodarska et al. (1996)
- g Gulliksen et al. (1984)
- <sup>h</sup> Holte et al. (1996)

between water depth and the frequency and level of disturbance caused by iceberg scouring (which is irrevocably correlated with water depth). Large scratches where the benthos is gouged by grounded ice can be commonly observed in the shallow part of the study site (personal observation). Besides the erasure of the benthos, ice scour also modulates the seafloor topography and bottom current flow, changes the sediment characteristics and yields in resuspension followed by sediment transport (Woodworth-Lynas et al. 1991; Peck et al. 1999; Gutt 2001). Biological ramifications are the drop out of benthic biomass, changes in abundance and diversity patterns, and modified community structure and function (Conlan et al. 1998; Gutt 2001; Conlan and Kvitek 2005). The probability for an iceberg to ground can be indirectly estimated from the relationship of its freeboard and given assumptions regarding the shape and density of the respective iceberg. For our study area Dowdeswell and Forsberg (1992) observed along their transect "A" (Fig. 1) that the percentage of icebergs with a freeboard high enough to scour the ground at 5 m was 17%, while 4% could plough the ground at 10–15 m depth and only 0.5% could scour below 21 m (values taken from their

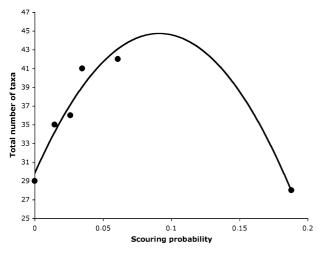


Fig. 3). Although the scouring frequency was only estimated indirectly it is highly correlated with depth, consequently shallow zones are more frequently disturbed by scouring than deeper areas.

The observed patterns of species richness (Fig. 6) support the 'intermediate disturbance hypothesis' (Connell 1978; Huston 1979). Figure 7 illustrates the distribution of the observed total species numbers with scouring probability calculated from Dowdeswell and Forsberg (1992). All three parameters of the superimposed polynomial function fitted to the data of the six depth zones are significant (P < 0.02). This supports our hypothesis that zones scarcely impacted by scouring show low species richness (SR<sub>S</sub> sensu Gray 2000), which may be caused by competitive



**Fig. 6** Iceberg depth-frequencies (*grey* bars, calculated from Dowdeswell and Forsberg 1992, their Fig. 3) and total number of soft bottom taxa (*open square*) from Brandal



**Fig. 7** Distribution of observed total species number with scouring probability calculated from Dowdeswell and Forsberg (1992). Superimposed is the polynomial function fitted to the data (x = scouring probability and y = total species number): y = 35.01 + 133.65x - 1794.23 (x - 0.05)<sup>2</sup>;  $R^2 = 0.96$  following an idea of Brey and Gerdes (1997), all three parameters are significant (P < 0.02)

exclusion of species, explaining the lower total number of taxa at 30 m (29 species). With a rising, moderate intensity and rate of scouring in intermediate water depths the competition is relaxed and recolonization, first of species with lecithotrophic or planktotrophic larvae (Bick and Arlt 2005) takes place, which is reflected in higher species richness (intermediate depth zones: 35-42 species) and more diverse living strategies. In frequently disturbed areas most icebergs ground in shallower areas, since the freeboard of the majority of icebergs is small—species start to be eliminated by stress (5 m: 28 species) resulting again in declining diversity and biomass (minimal biomass was  $3.5 \text{ g m}^{-2}$  AFDM at 5 m). The latter pattern is often observed in areas severely disturbed (glacial sedimentation: Wlodarska-Kowalczuk et al. 2005; fluvial sedimentation: Aller and Stupakoff 1996; organic enrichment: Pearson and Rosenberg 1978; fish trawling: Jennings et al. 2001; deepsea nodule mining: Ingole et al. 2001). Therefore, species richness of the Kongsfjorden soft bottom community is highest at intermediate levels of scouring impact assuming that at medium depth the competition for space and food (Wilson 1991) of dominating species is moderated by the disturbance, which reduces the depression of sub-ordinate species. Thus, species of a lower level in the competitive hierarchy would reemerge (Valdivia et al. 2005). This hypothesis is supported by observations from Barrow Strait along the exposed coast of Cornwallis Island (high Arctic Canada): Conlan and Kvitek (2005) analysed benthic communities of a chronically, although infrequently scoured, area and an ice-protected community comparatively and revealed that the former was more species-rich, abundant and massive. However, early and late colonists co-existed throughout the 9 years of monitoring suggesting that the higher recruitment rate of opportunists counterbalances the enhanced competitive powers of later colonists (Reice 1994). The significant correlation of these community parameters with the time elapsed after the disturbance (1.1 events km<sup>-1</sup> year<sup>-1</sup>) also supports the intermediate disturbance hypothesis, whereby succession occurs as the period passed since the disturbance took place, creating high diversity over all scours of different ages combined (Conlan and Kvitek 2005).

Antarctic icebergs are much larger and scouring activity reaches bottoms down to 400 m depths. The biological consequences are nevertheless similar as in the high Antarctic, too, communities belonging to a variety of simultaneous stages of recolonization inhabit the impacted grounds and thus beta-diversity increases on a larger scale (Gutt and Piepenburg 2003). At Signy Island for example nearshore diversity is greatest where scour frequency is moderate, i.e. about once every 10 years (Barnes 1999).

Further chronic glacier related disturbances to the benthic realm are natural glacial sedimentation accompanied by



low input levels of organic material. Along Kongsfjorden Wlodarska-Kowalczuk et al. (2005) showed that the number of species was highest in the zone, which was moderately impacted. Here the faunal community consists of small, disturbance-tolerant species and larger long-living species preferably inhabiting undisturbed bottoms, a pattern which is also consistent with the predictions of the intermediate disturbance hypothesis.

Future work should comprise sampling sites along a larger depth scale and include the direct quantification of disturbance resulting from scouring icebergs calved from tidewater glaciers, before generality can be attached to our results.

Acknowledgements This work would not have been possible without the cold water adapted scientific diving group of the Alfred Wegener Institute for Polar and Marine Research (AWI). Our deepest thanks are expressed for support during the field work, especially to Saskia Brandt, Tilman Alpermann, Drs. Jose Velez, Ricardo Sahade and Michael Assmann. We are also very grateful to Dr. Andreas Bick who was a great help in identifying polychaetes, Dr. Jørgen Berge who supported the identification of amphipods and Dr. Jon-Arne Sneli for this help with the identification of the molluscs. Chris Everett corrected the English. Two anonymous reviewers made comments, which improved the original manuscript considerably.

#### References

- Aitken AE (1990) Fossilization potential of Arctic fjord and continental shelf benthic macrofaunas. Geol Soc Spec Publ 53:155–180
- Aller JY, Stupakoff I (1996) The distribution and seasonal characteristics of benthic communities on the Amazon shelf as indicators of physical processes. Cont Shelf Res 16(5–6):717–751
- Arntz WE, Gutt J, Klages M (1997) Antarctic marine biodiversity: an overview. In: Battaglia B, Valencia J, Walton D (eds) Antarctic communities. Proceedings of the 6th SCAR biology symposium, Venice 1994. Cambridge University Press, Cambridge pp 3–14
- Anisimova NA, Presler P, Weslawski JM (1992) Echinodermata. In: Klekowski RZ, Weslawski JW (eds) Atlas of marine fauna of southern Spitsbergen. Inst Oceanol, PAS, Sopot, pp 153–155
- Armstrong T, Roberts B, Swithinbank C (1966) Illustrated glossary of snow and ice. Scott Polar Research Institute, Cambridge, p 60
- Barnes DKA (1999) The influence of ice on polar nearshore benthos. J Mar Biol Assoc UK 79:401–407
- Barnes DKA, Brockington S (2003) Zoobenthic biodiversity, biomass and abundance at Adelaide Island, Antarctica. Mar Ecol Prog Ser 249:145–155
- Bick A, Arlt G (2005) Intertidal and subtidal soft-bottom macro- and meiofauna of the Kongsfjord (Spitsbergen). Polar Biol 28:550– 557
- Bluhm B, Iken K, Laudien J, Lippert H (2001) German activity in cold water scientific diving. In: Jewett SC (ed) Cold water diving for science. Proceedings of the 21st annual scientific diving symposium, American academy of underwater sciences. University of Alaska Sea Grant, AK-SG-01-06, Fairbanks, pp 1–4
- Brattegard T, Holthe T (1997) Distribution of marine, benthic macroorganisms in Norway. A tabulated catalogue. Preliminary edition. Research Report No. 1991–1 Directorate for Nature Management, Trondheim, Norway, p 409
- Brey T, Gerdes D (1997) Is Antarctic benthic biomass really higher than elsewhere? Ant Sci 9:266–267

- Clarke KR, Gorley RN (2006) Primer v6: user manual/tutorial. PRIM-ER-E, Plymouth
- Conlan KE, Lenihan HS, Kvitek RG, Oliver JS (1998) Ice scour disturbance to benthic communities in the Canadian high Arctic. Mar Ecol Prog Ser 166:1–16
- Conlan KE, Kvitek RG (2005) Recolonization of soft-sediment ice scours on an exposed Arctic coast. Mar Ecol Prog Ser 286:21–42
- Connell JH (1978) Diversity in tropical rain forests and coral reefs. Science 199:1303–1310
- Connell JH, Keough MJ (1985) Disturbance and patch dynamics of subtidal marine animals on hard substrata. In: Pickett STA, White PS (eds) The ecology of natural disturbance and patch dynamics. Academic, Orleando, pp 125–147
- Dayton PK (1990) Polar benthos. In: Smith WE (ed) Polar oceanography, part B: chemistry, biology and geology. Academic, London, pp 631–685
- Dowdeswell JA, Forsberg CF (1992) The size and frequency of icebergs and bergy bits derived from tidewater glaciers in Kongsfjorden, Northwest Spitsbergen. Polar Res 11:81–91
- Ellingsen KE (2002) Soft-sediment benthic biodiversity on the continental shelf in relation to environmental variability. Mar Ecol Prog Ser 232:15–27
- Farrow GE, Syvitsky JPM, Tunnicliffe V (1983) Suspended particulate loading on the macrobenthos in a highly turbid fjord: Knight Inlet, British Columbia. Can J Fish Aquat Sci 40(Suppl 1):273–288
- Gajewska NS (1948) Opredelitel' Fauny I Flory Severnych Morej SSSR [Key to Fauna and Flora of North Seas of Soviet Union]. Gos. Lzd. 'Sovetskaja Nauka', Moskva, p 739
- Görlich K, Weslawski JM, Zajaczkowski M (1987) Suspension settling effect on macrobenthos biomass distribution in the Hornsund fjord, Spitsbergen. Polar Res 5:175–192
- Gray JS (2000) The measurement of marine species diversity, with an application to the benthic fauna of the Norwegian continental shelf. J Exp Mar Biol Ecol 250:23–49
- Gray JS (2001) Marine diversity: the paradigms in patterns of species richness examined. Sci Mar 65(2):41–56
- Gromisz S (1983) Bottom fauna communities of glacial bays situated at glaciers Hyrne and Stor (Spitsbergen-Hornsund) (in Polish). In: Proceedings of the polish polar research 1970–1982. Uniwersytet M Kopernika, Torún, pp 267–276
- Gromisz S, Legezynska E (1992). Polychaeta. In: Klekowski RZ, Weslawski JW (eds) Atlas of marine fauna of southern Spitsbergen. Inst Oceanol, PAS, Sopot, pp 8–111
- Gulliksen B, Holte B, Jakola KJ (1984) The soft bottom fauna in Van Mijenfjord and Raudfjord, Svalbard. In: Gray J, Christiansen ME (eds) Marine biology of polar regions and effects of stress on marine organisms. Wiley, Oslo, pp 199–215
- Gulliksen B, Palerud R, Brattegard T, Sneli J-A (eds) (1999) Distribution of marine benthic macroorganisms at Svalbard (including Bear Island) and Jan Mayen. Research Report for DN 1999-4. Directorate for Nature Management, Trondheim, pp 1–148
- Gulliksen B, Svensen E (2004) Svalbard and life in polar oceans. Kom forlag, Kristiansund, Norway, p 160
- Gutt J (2001) On the direct impact of ice on marine benthic communities, a review. Polar Biol 24:553–564
- Gutt J, Helsen E, Arntz W, Buschmann A (1999) Biodiversity and community structure of the mega-epibenthos in the Magellan region (South America). In: Arntz WE, Rios C (eds) Magellan-Antarctic: ecosystems that drifted apart. Sci Mar 63:155–170
- Gutt J, Piepenburg D (2003) Scale-dependent impacts of catastrophic disturbances by grounding icebergs on the diversity of Antarctic benthos. Mar Ecol Prog Ser 253:77–83
- Hanelt D, Bischof K, Wiencke C (2004) The radiation, temperature and salinity regime in Kongsfjorden. In: Wiencke C (ed) The coastal ecosystem of Kongsfjorden, Svalbard. Synopsis of biolog-



- ical research performed at the Koldewey station in the years 1991–2003. Ber Polarforsch Meeresforsch 492:14–25
- Herrmann M (2004) Macrozoobenthos communities of Svalbard. World Wide Web electronic publication. http://www.macrozoobenthos.de
- Herrmann M, Laudien J (2004) Data from soft bottom community structure and diversity in Arctic Kongsfjord. http://www.marbef.org
- Holme NA (1964) Methods of sampling the benthos. Adv Mar Biol 2:171–260
- Holte B, Dahle S, Gulliksen B, Naes K (1996) Some macrofaunal effects of local pollution and glacier-induced sedimentation with indicative chemical analyses in the sediments of two Arctic fjords. Polar Biol 16:549–557
- Hop H, Pearson T, Hegseth EN, Kovacs KM, Wiencke C, Kwasniewski S, Eiane K, Mehlum F, Gulliksen B, Wlodarska-Kowalczuk M, Lydersen C, Weslawski JM, Cochrane S, Gabrielsen GW, Leakey RJG, Lønne OJ, Zajaczkowski M, Falk-Petersen S, Kendall M, Wängberg S-A, Bischof K, Voronkov AY, Kovaltchouk NA, Wiktor J, Poltermann M, di Prisco G, Papucci C, Gerland S (2002) The marine ecosystem of Kongsfjorden, Svalbard. Polar Res 21:167–208
- Huston M (1979) A general hypothesis of species diversity. Am Nat 113:81-101
- Ingole BS, Ansari ZA, Rathod V, Rodrigues N (2001) Response of deep-sea macrobenthos to a small-scale environmental disturbance. Deep-Sea Res II 48(16):3401-3410
- Jennings S, Pinnegar JK, Polunin NVC, Warr KJ (2001) Impacts of trawling disturbance on the trophic structure of benthic invertebrate communities. Mar Ecol Prog Ser 213:127–142
- Jørgensen LL, Gulliksen B (2001) Rocky bottom fauna in arctic Kongsfjord (Svalbard) studied by means of suction sampling and photography. Polar Biol 24:113–121
- Kaczmarek H, Wlodarska-Kowalczuk M, Legezynska J, Zajaczkowski M (2005) Shallow sublittoral macrozoobenthos in Kongsfjord, West Spitsbergen, Svalbard. Pol Polar Res 26:137–155
- Kendall MA (1994) Polychaete assemblages along a depth gradient in a Spitsbergen Fjord. In: Dauvin JC, Laubier L, Reish DJ (eds) Acte de la 4eme Conference internationale des Polychaetes. Mémoires du Muséum National d'Histoire Naturelle 162, Zoologie, pp 463–470
- Kendall MA, Aschan M (1993) Latitudinal gradients in the structure of macrobenthic communities: a comparison of Arctic, temperate and tropical sites. J Exp Mar Biol Ecol 172:157–169
- Kendall MA, Widdicombe S, Weslawski JM (2003) A multi-scale of the biodiversity of benthic infauna of the high-latitude Kongsfjord, Svalbard. Polar Biol 26:283–388
- Klöser H, Ferreyra G, Schloss I, Mercuri G, Laturnus F, Curtosi A (1994) Hydrography of Potter Cove, a small fjord-like inlet on King George Island (South Shetlands). Est Coast Shelf Sci 38:523–537
- Laudien J, Herrmann M, Arntz WE (2004) Soft bottom community structure and diversity in Kongsfjorden (Svalbard). In: Wiencke C (ed) The coastal ecosystem of Kongsfjorden, Svalbard. Synopsis of biological research performed at the Koldewey station in the years 1991–2003. Ber Polarforsch Meeresforsch 492:91–102
- Lefauconnier B, Hagen JO, Rudant JP (1994) Flow speed and calving rate of Kongsbreen glacier, Svalbard, using SPOT images. Polar Res 10:56–65
- Liestøl O (1988) The glaciers of the Kongsfjorden area. Spitsbergen. Norsk Geografisk Tidsskrift 42:231–238
- Lippert H, Iken K, Rachor E, Wiencke C (2001) Macrofauna associated with macroalgae in the Kongsfjord (Spitsbergen). Polar Biol 24:512–522
- Magurran AE (2004) Measuring biological diversity. Blackwell Publishing, Malden, MA, p 256

- Moore PG (1977) Inorganic particulate suspensions in the sea and their effects on marine animals. Oceanogr Mar Biol Annu Rev 15:225–363
- Mutschke E, Gorny M (1999) The benthic decapod fauna in the channels and fjords along the South Patagonian Icefield, Southern Chile. In: Arntz WE, Rios C (eds) Magellan—Antarctic: ecosystems that drifted apart. Sci Mar 63(Suppl 1):315–319
- Ockelmann WK (1958) The zoology of East Greenland, Marine Lamellibranchiata. Medd om Grønland 122:1–256
- Pearson TH, Rosenberg R (1978) A comparative study of the effects on the marine environment of wastes from cellulose industries in Scotland and Sweden. Ambio 5(2):77–79
- Peck LS, Brockington S, Vanhove S, Beghyn M (1999) Community recovery following catastrophic iceberg impacts in a soft-sediment shallow-water site at Signy Island, Antarctica. Mar Ecol Prog Ser 186:1–8
- Reice SR (1994) Nonequilibrium determinants of biological community structure. Am Sci 82:424–435
- Rózycki O (1991) Mollusca. In: Klekowski RZ, Weslawski JW (eds) Atlas of marine fauna of southern Spitsbergen. Inst Oceanol, PAS, Sopot, pp 358–531
- Roy K, Jablonski D, Valentine JW, Rosenberg G (1998) Marine latitudinal diversity gradients: tests of causal hypotheses. Proc Natl Acad Sci USA 95:3699–3702
- Sahade R, Tatián M, Kowalke J, Kühne S, Esnal GB (1998) Benthic faunal associations on soft substrates at Potter Cove, King George Island, Antarctica. Polar Biol 19:85–91
- Sahade R, Stellfeldt A, Tatián M, Laudien J (2004) Macro-epibenthic communities and diversity of Arctic Kongsfjorden, Svalbard, in relation to depth and substrate. In: Wiencke C (ed) The coastal ecosystem of Kongsfjorden, Svalbard. Synopsis of biological research performed at the Koldewey Station in the years 1991–2003. Ber Polarforsch Meeresforsch 492:103–111
- Schmid MK, Piepenburg D (1993) The benthos zonation of the Disko Fjord, West Greenland. Medd Grønland 37:21
- Svendsen H, Beszczynska-Møller A, Hagen JO, Lefauconnier B, Tverberg V, Gerland S, Ørbæk JB, Bischof K, Papucci C, Zajaczkowski M, Azzolini R, Bruland O, Wiencke C, Winther J-G, Dallmann W (2002) The physical environment of Kongsfjorden-Krossfjorden, an Arctic fjord system in Svalbard. Polar Res 21:133–166
- Syvitski JPM, Farrow GE, Atkinson RJA, Moore PG, Andrews JT (1989) Baffin Island fjord macrobenthos: bottom communities and environmental significance. Arctic 42:232–247
- Thorson G (1957) Treatise on marine ecology and palaeoecology. In: Hedgpeth JW (ed) Mem Geol Soc Soc Amer, pp 461–534
- Valdivia N, Heidemann A, Thiel M, Molis M, Wahl M (2005) Effects of disturbance on the diversity of hard-bottom macrobenthic communities on the coast of Chile. Mar Ecol Prog Ser 299:45–54
- Weslawski JW (1991) Malacostraca. In: Klekowski RZ, Weslawski JW (eds) Atlas of marine fauna of southern Spitsbergen. Inst Oceanol, PAS, Sopot, pp 118–332
- Weslawski JW, Szymelfenig M, Zajaczkowski M, Keck A (1999) Influence of salinity and suspended matter on benthos of an Arctic tidal flat. ICES J Mar Sci Suppl 56:194–202
- Whittington RJ, Forsberg CF, Dowdeswell JA (1997) Seismic and side-scan sonar investigations of recent sedimentation in an ice-proximal glacimarine setting, Kongsfjorden, north-west Spitsbergen. In: Davies TA (eds) Glaciated continental margins—an atlas of acoustic images. Chapman and Hall, London, pp 175–178
- Wiencke C, Vögele B, Kovaltchouk NA, Hop H (2004) Species composition and zonation of marine benthic macroalgae at Hansneset in Kongsfjorden, Svalbard. In: Wiencke C (ed) The coastal ecosystem of Kongsfjorden, Svalbard. Synopsis of biological research performed at the Koldewey Station in the years 1991–2003. Ber Polarforsch Meeresforsch 492:55–62



- Wilson (1991) Competition and predation in marine soft-sediment communities. Annu Rev Ecol Syst 21:221–241
- Wlodarska M, Weslawski JM, Gromisz S (1996) A comparison of the macrofaunal community structure and diversity in two arctic glacial bays—a 'cold' one off Franz Josef land and a 'warm' one off Spitsbergen. Oceanologia 38:251–283
- Wlodarska-Kowalczuk M, Wesawski JM, Kotwicki L (1998) Spitsbergen glacial bays macrobenthos—a comparative study. Polar Biol 20:66–73
- Wlodarska-Kowalczuk M, Pearson TH (2004) Soft-bottom macrobenthic faunal associations and factors affecting species distributions
- in an Arctic glacial fjord (Kongsfjord, Spitsbergen). Polar Biol 27:155-167
- Wlodarska-Kowalczuk M, Pearson TH, Kendall MA (2005) Benthic response to chronic natural physical disturbance by glacial sedimentation in an Arctic fjord. Mar Ecol Prog Ser 303:31–41
- Woodworth-Lynas CMT, Josenhans HW, Barrie JV, Lewis CFM, Parrott DR (1991) The physical processes of seabed disturbance during iceberg grounding and scouring. Cont Shelf Res 11:939– 961
- Zacharias MA, Roff JC (2001) Explanations of patterns of intertidal diversity at regional scales. J Biogeogr 28(4):471–483

