#### ORIGINAL ARTICLE

# Sublittoral soft bottom communities and diversity of Mejillones Bay in northern Chile (Humboldt Current upwelling system)

Jürgen Laudien · Manuel E. Rojo · Marcelo E. Oliva · Wolf E. Arntz · Sven Thatje

Received: 23 June 2006 / Revised: 5 January 2007 / Accepted: 8 January 2007 © Springer-Verlag and AWI 2007

**Abstract** The macrozoobenthos of Mejillones Bay (23°S; Humboldt Current) was quantitatively investigated over a 7-year period from austral summer 1995/1996 to winter 2002. About 78 van Veen grab samples taken at six stations (5, 10, 20 m depth) provided the basis for the analysis of the distribution of 60 species and 28 families of benthic invertebrates, as well as of their abundance and biomass. Mean abundance  $(2,119 \text{ individuals m}^{-2})$  was in the same order compared to a previous investigation; mean biomass (966 g formalin wet mass m<sup>-2</sup>), however, exceeded prior estimations mainly due to the dominance of the bivalve Aulacomya ater. About 43% of the taxa inhabited the complete depth range. Mean taxonomic Shannon diversity (H', Log e) was  $1.54 \pm 0.58$  with a maximum at 20 m  $(1.95 \pm 0.33)$ ; evenness increased with depth. The fauna was numerically dominated by carnivorous gastropods, polychaetes and crustaceans (48%). About 15% of the species were suspensivorous, 13% sedimentivorous, 11% detritivorous, 7% omnivorous and 6% herbivorous. Cluster analyses showed a significant difference between the shallow and the deeper stations. Gammarid amphipods and the polychaete family Nephtyidae characterized the 5-mzone, the molluscs *Aulacomya ater*, *Mitrella unifasciata* and gammarids the intermediate zone, while the gastropod *Nassarius gayi* and the polychaete family Nereidae were most prominent at the deeper stations. The communities of the three depth zones did not appear to be limited by hypoxia during non-El Niño conditions. Therefore, no typical change in community structure occurred during El Niño 1997–1998, in contrast to what was observed for deeper faunal assemblages and hypoxic bays elsewhere in the coastal Humboldt Current system.

**Keywords** Macrozoobenthos · Community analyses · Feeding modes · Mejillones Bay · El Niño

# Communicated by H.-D. Franke.

J. Laudien (☑) · W. E. Arntz Alfred Wegener Institute for Polar and Marine Research, P.O. Box 120161, 27515 Bremerhaven, Germany e-mail: Juergen.Laudien@awi.de

M. E. Rojo · M. E. Oliva Facultad de Recursos del Mar, Universidad de Antofagasta, Casilla 170, Antofagasta, Chile

S. Thatje National Oceanography Centre, Southampton, School of Ocean and Earth Science, University of Southampton, European Way, SO14 3ZH Southampton, UK

## Introduction

Eastern Boundary Currents both of the Pacific and the Atlantic Ocean fuel the circular oceanic current systems, transporting cold water into tropical and equatorial regions. Due to wind-driven upwelling with a return of nutrients to the euphotic zone, these ecosystems are very productive (Barber and Smith 1981). The Humboldt Current is recognized as one of the largest and in terms of secondary production most productive marine ecosystems (Mann and Lazier 1991). In its northern branch coastal upwelling is restricted to upwelling cells within a very narrow continental shelf off central and northern Chile. Several studies have shown the existence of cold upwelled water in nearshore zones (e.g. Fonseca 1989; Escribano 1998; Marín et al. 2001; Giraldo et al. 2002), sustaining large biomasses of small pelagic fish (Alheit and Bernal 1993).



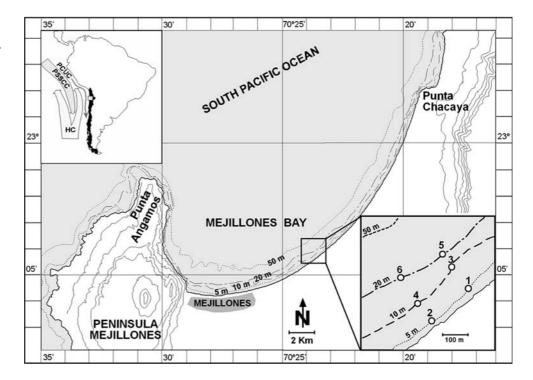
The northern Chilean Peninsula Mejillones (23°S, 70°W; Antofagasta area) encloses two opposing bays: the southward orientated Bay of Antofagasta and the northward orientated Bay of Mejillones, which is situated in a transition zone between shallow northward-flowing Subantarctic Waters and the surface manifestation of the poleward undercurrent consisting of southward-flowing Equatorial Waters. This oceanographic pattern can be affected by the large-scale El Niño Southern Oscillation (ENSO) (e.g. Taraba 1959; Brandhorst 1971; Navea and Miranda 1980; Fonseca 1989; Arntz and Fahrbach 1991; Fuenzalida 1992a, b; Morales et al. 1996; Gonzalez and Marín 1998; Strub et al. 1998; Escribano 1998; Ulloa et al. 2001; Arntz et al. 2006). Monitoring the sea surface temperature off Chile and Peru has illustrated that ENSO shows an interannual climate oscillation between warm phases (El Niño: EN) and enhanced cold phases (La Niña: LN). These two states of the ecosystem emerge from a background of "normal" conditions (e.g. McPhaden 1999).

Mejillones Bay is a well-described wind-driven near-shore upwelling site located near Punta Angamos (Fig. 1), one of the most productive cells along the northern Chilean coast (Escribano 1998; Marín and Olivares 1999; Escribano and Hidalgo 2000). Upwelling occurs year-round with a maximum and minimum intensity in October and January, respectively (e.g. Robles et al. 1975; Navea and Miranda 1980; Rodríguez et al. 1991; Marín et al. 1993, 2001; Escribano 1998; Marín and Olivares 1999; Pagès et al. 2001; Escribano et al. 2002). High primary production rates are sustained throughout the year, however the phytoplank-

ton distribution may be highly patchy (Escribano 1998). Chlorophyll-a concentrations of 10 (November 1983; Rodríguez et al. 1986) and 14 mg m $^{-3}$  (January 2000; Giraldo et al. 2002) were measured at the surface of Mejillones Bay.

The high primary production is reflected in a pronounced benthic secondary production, which is 4.5 times higher in the coastal strip (0–20 m depth) compared to a depth of 20– 60 m, and 60 times higher in relation to areas between 60 and 120 m (Ramorino and Muñiz 1970). At greater depths biomass values are negligible due to an extended zone in which the oxygen concentration is equal or lower than 0.5 ml l<sup>-1</sup> (oxygen minimum zone—OMZ; Ramorino and Muñiz 1970; Levin 2003; Gallardo et al. 2004; Escribano et al. 2004). The oxygen minimum layer is typically shallow in the coastal area off northern Chile (Morales et al. 1996; Escribano et al. 2002, 2004) with an upper boundary, e.g. at 42 m during the austral summer 2000 (Giraldo et al. 2002) and between 20 and 40 m during spring 1996 (Escribano and Hidalgo 2000). Due to the lack of oxygen here invertebrate biomass is very low (0.17 g m<sup>-2</sup> wet mass; Gallardo 1963; Neira et al. 2001; Arntz et al. 2006). Thus, only the narrow coastal fringe is subject to a strong artisanal fishery on benthic invertebrates (for Mejillones Bay, see Avendaño 1993). Previous studies focused on economically important invertebrate resources (e.g. Miranda 1975; Santa Cruz 1976; Gutiérrez and Zúñiga 1976; Henriquez and Olivares 1980; Follegati 1986; Avendaño and Cantillánez 1992; Chávez and Riquelme 1994; Avendaño and Le Pennec 1997; Moraga et al. 2001). Information on

Fig. 1 Map showing the study area located northeast of the village of Mejillones; sampling stations are indicated. The upper inlet includes a circulation scheme for the South Pacific coastal upwelling system off Chile (PSSCC Peru Sub-Surface Counter Current, HC Humboldt Current, PCUC Peru-Chile Under Current; modified from Tarazona and Arntz 2001)





sublittoral benthic invertebrate communities off northern Chile is scarce and concentrates on a general description or deeper waters (20–18°: Gallardo 1963; Mejillones Bay: Ramorino and Muñiz 1970; Zúñiga et al. 1983; Hebbeln et al. 2001; Hebbeln and Wefer 2003; Palma et al. 2005). Shallower areas were subject of a naturalistic study describing the observations of SCUBA divers on community changes during and after El Niño 1982–1983 in a rocky substrate at Peninsula Mejillones (e.g. Tomicic 1985).

The study by Zúñiga et al. (1983) was the most comprehensive zoobenthic work covering the entire Mejillones Bay. However, the community was described cumulating all stations from 3 to 130 m depth. The local resources of high commercial interest are the mussel *Aulacomya ater* ("cholga"), the scallop *Argopecten purpuratus* ("ostión"), the sea urchin *Loxechinus albus* ("erizo") and the crab *Cancer setosus* ("jaiba"). Other fishing targets are several molluscs and crustaceans (e.g. Sernapesca 1995–2004).

The present study provides a quantitative description of the soft bottom macrozoobenthic community of Mejillones Bay, encompassing a time series of 7 years including EN 1997–1998. Three different depth zones of a shallow sublittoral soft-sediment habitat were chosen for comparison. The fauna was analysed for taxonomic composition, biomass and diversity as well as for feeding modes of dominant species. Variations in faunal associations are detected by cluster analysis from abundance data and are discussed in the context of EN.

#### Materials and methods

Study area

Mejillones Bay is located north of Antofagasta and northeast of Peninsula Mejillones in the central region of the coastal Humboldt Current upwelling system (Fig. 1). The bay covers about 285 km<sup>2</sup> and has a maximum depth of 130 m. About 11% of the bay do not exceed 20 m depth (Ramorino and Muñiz 1970). The area is subject to subequal semidiurnal tides with a maximum tide range of 1.7 m; spring tides average 1.2 m and neap tides 0.4 m. However, tidal currents are of less importance as the surface circulation is well correlated to wind driven upwelling (Marín et al. 2001). The seasonal cycle of the water column temperature is characterized by a cold mixed period in austral winter followed by a period of stratification during austral spring and summer, with a shallow thermocline (Escribano 1998). Mean sea surface temperature is 13.5°C in winter and rises up to 22°C in summer, while sediment temperature is 14°C at 3–20 m (Ramorino and Muñiz 1970) and ranges at 0-60 m between 12.7 and 15.7°C (Zúñiga et al. 1983). Salinity varies between 34.5 and 35.3 with a

mean of 34.8 ( $\pm 0.3$ ) (Zúñiga et al. 1983; Rodríguez et al. 1986).

The present study area was located 5.5 km east of the village Mejillones and situated at the central south-eastern fringe of the bay  $(23^{\circ}04'S, 70^{\circ}23'W)$  (Fig. 1). Here, the soft bottom inclines gradually from the coast. Sediments are composed of a fine sand–silt mixture (Ramorino and Muñiz 1970; Zúñiga et al. 1983; Valdés et al. 2005) with a thin oxygenated layer at 10 and 15 m ( $\sim$ 2 cm, personal observation). A detailed description of the physical oceanography of Mejillones Bay was presented by Escribano et al. (2002, 2004). Chemical parameters and upwelling was subject of a study of Rodríguez et al. (1991, 1986) to which we refer.

### Macrofauna analyses

Sampling was carried out twice a year along two station transects and at three different depths (5, 10, 20 m) (Fig. 1) covering the entire phytal, which ends at the 20 m isobath (Ramorino and Muñiz 1970). To analyse macrozoobenthos, at each station bottom samples were taken using a van Veen grab (0.1 m<sup>2</sup>) from austral summer 1995/1996 until austral winter 2002, except for winter 1996 (in total 13 sampling dates with six samples, each corresponding to a total area of 7.8 m<sup>2</sup>), and sieved through 1 mm mesh. All remaining material was preserved in 4% borax-buffered formalin. Thereafter, all macrofaunal organisms were sorted using a binocular microscope, identified and counted. Biomass was estimated from a preserved sub-sample by weighing after blotting on filter paper; valves of shelled organisms were opened for blotting. Percentages of animals in relation to total faunal abundances were calculated for the three different depth zones separately. Taxonomic Shannon-Wiener diversity indices (H', Log e; sensu Tarazona et al. 1996) were calculated for abundance values of each sample. Multivariate analysis was applied using the PRIMER v5 package (Clarke and Gorley 2001). Data were square root transformed and Bray-Curtis similarities calculated. Classification (using group average linking) of samples was performed and groups of samples were distinguished based on the resultant dendrogram. Statistical differences were analysed by means of analysis of similarity (one-way ANOSIM, 95% confidence interval; Clarke and Gorley 2001). Species with the highest frequency (>75%) and significant dominance (>5%) within a group were identified as characteristic of that group using SIMPER (Clarke and Gorley 2001).

## Oceanographic and sedimentological conditions

In order to link environmental parameters with the biological results of this study, the granulometric structure of the sediment was classified. Hence, sediment samples were taken accordingly. The total grain size fraction was



separated by dry sieving into six fractions: <63  $\mu$ m = silt ( $\Phi$ : >4), 63–125  $\mu$ m = very fine sand ( $\Phi$ : 4–3), 125–250  $\mu$ m = fine sand ( $\Phi$ : 3–2), 250–500  $\mu$ m = medium sand ( $\Phi$ : 2–1), 500  $\mu$ m to 1 mm coarse sand ( $\Phi$ : 1–0), and 1–2 mm = very coarse sand ( $\Phi$ : 0 to –1). Additionally, at each sampling date a CTD (Seabird 19) equipped with a Beckman oxygen sensor was used to measure water temperature, salinity and oxygen content at 0.5 m above the sea floor.

#### Results

#### Oceanographic and sedimentological conditions

Temperature ranged from 14.7 to 20.8°C ( $\Delta$  6.1°C) at 5 m depth, from 14.1 to 17.3°C ( $\Delta$  3.2°C) at 10 m and from 13.6 to 17.2°C ( $\Delta$  3.6°C) at 20 m depth (Fig. 2). Highest temperatures were measured at all three depths during the EN event observed in winter 1997 and summer 1998. Oxygen concentrations ranged between 3.5 ml and 6.7 ml l<sup>-1</sup> (5 m), 1.6 ml and 5.0 ml l<sup>-1</sup> (10 m) and 0.7 ml and 3.5 ml l<sup>-1</sup> (20 m) (Fig. 2). The present raw data of temperature and oxygen concentration are given in Rojo et al. (2005a–c). The sediment of the study site is dominated by silt and very fine sand (Table 1).

#### Community analyses

Crustacean species made up 29% of the total number of species, polychaete worms 27%, gastropods 25%, bivalves 7%, echinoderms 4% and others (including Cnidaria, Aschelminthes, Polyplacophora, Nemertea, Plathelminthes, Hemichordata and Chordata) made up 8% of 88 taxa identified. In terms of abundance, crustaceans contributed 30% to the fauna, gastropods 24%, polychaete worms 19%, bivalves 18%, echinoderms 5% and others <5%. All taxa and their biomasses are listed in Table 2.

About 38 species inhabited the complete depth range. The gastropod *Oliva peruviana*, the crustaceans *Blepharipoda spinimana*, *Emerita analoga*, *Lepidopa chilensis*, *Synalpheus spinifrons*, cumaceans and the chordate *Branchiostoma elongatum* were only collected at shallow depth. The gastropods *Agatoma ordinaria*, *Crassilabrum crassilabrum*, *Trigonostoma tuberculosum* and the crustacean *Callianassa* sp. occurred only at 10 m depth whereas the gastropods *Aeneator fontainei*, *Aesopus aliceae*, *Calliostoma fonki*, *Nucella* sp., the bivalve *Solemya atacama*, the polychaete families Chaetopteridae, Eunicidae, Maldanidae and the crustacean *Gomeza serrata* were only present at 20 m. The SIMPER analyses revealed that gammarids (78%) and Nephtyidae (11%) were the dominant species at

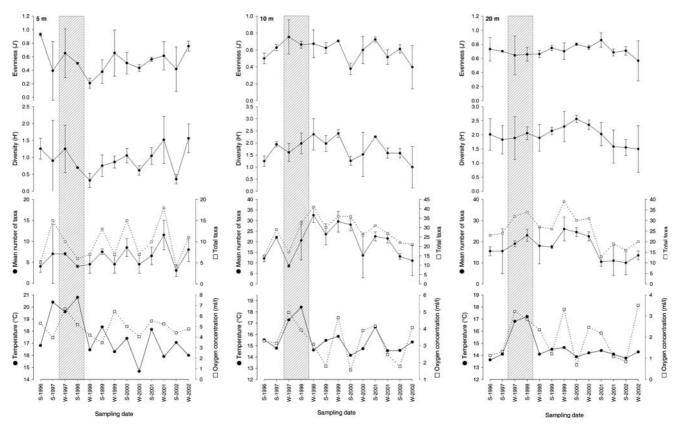


Fig. 2 Temperature and oxygen concentration, mean and total number of taxa, Shannon diversity (H', Log e) and evenness (J') of soft bottom macrobenthos of three different depths (5, 10 and 20 m) from Mejillones Bay in northern Chile. *Shaded bars* indicate El Niño 1997–1998



Table 1 Characterization of the six stations located in Mejillones Bay (raw data available from Rojo and Laudien 2005)

Station	Latitude	Longitude	Water	Sediment fractions (%)								
number	imber (W) (S)		depth (m)	Very coarse sand (1–2 mm)	Coarse sand (500 µm-1 mm)	Medium sand (250–500 μm)	Fine sand (125–250 μm)	Very fine sand (63–125 μm)	Silt (<63 μm)			
1	23°04′21′′	70°23′37′′	5	6	2	2	4	22	64			
2	23°04′13′′	70°23′26′′	5	0	1	6	15	50	28			
3	23°04′18′′	70°23′42′′	10	2	5	4	5	26	58			
4	23°04′06′′	70°23′31′′	10	1	2	4	7	28	58			
5	23°04′10′′	70°23′46′′	20	1	2	5	10	41	41			
6	23°04′02′′	70°23′34′′	20	1	1	3	5	35	55			

5 m. The bivalve Aulacomya ater (14%), the gastropods Mitrella unifasciata (12%) and Nassarius gayi (7%), gammarids (11%), an ophiuroid (8%) and the decapods Pagurus sp. (6%) and Euripanopeus crenatus (5%) dominated the medium depth, while the gastropods Nassarius gayi (18%), Mitrella unifasciata (10%) and Crucibulum quiriquinae (5%), polychaetes of the family Nereidae (10%), Nephtyidae (9%) and Onuphidae (5%), and the decapods Pinnixia transversalis and P. valdiviensis (8%) were the most numerous species at the 20 m stations.

The total mean faunal abundance was 2,119 individuals m<sup>-2</sup>, but means for different depths differed significantly (ANOVA, P < 0.02) between 1,113 individuals m<sup>-2</sup> at 5 m, 3,644 individuals m<sup>-2</sup> at 10 m and 1,601 individuals m<sup>-2</sup> at 20 m. The lowest value was recorded at the shallowest depth with 70 individuals m<sup>-2</sup> in summer 1996. At 10 m the minimal value was recorded in winter 1997, while the abundance at the 20 m stations was lowest in summer 2001. Significant differences in species richness were detected between 5 m and the deeper stations (ANOVA, P < 0.0001). The diversity ranged between 0.94 (SD 0.40) at 5 m and 1.95 (SD 0.33) at 20 m; overall diversity was 1.54 (SD 0.58). Highest evenness was estimated at 20 m  $(0.71 \pm 0.07 \text{ SD})$  and lowest at 5 m  $(0.54 \pm 0.19 \text{ SD})$ . Mean formalin wet biomass (shells included) was 73 (5 m), 1,519 (10 m) and  $1,305 \text{ g m}^{-2} (20 \text{ m})$ , averaging at  $966 \text{ g m}^{-2}$ .

Cluster analysis and a MDS plot of abundance data showed that samples from 5 m depth mainly differ from the deeper stations (Figs. 3, 4). Furthermore the majority of the 20 m samples are separated from the 10 m samples. From the graph it is obvious that the 10 m sample taken during winter 1997 does not match the 10-m group.

#### Discussion

Soft-sediment faunal species composition

The species list presented includes 88 invertebrate taxa, of which 24 (27%) are new records for Mejillones Bay (Table 2). The remaining 64 taxa make up a rather low pro-

portion (48%) of the published benthic macroinvertebrates of the study site, comprising 134 invertebrate taxa (and additional 23 fish and 21 algae species; Zúñiga et al. 1983), the majority of the numerically dominating species has already been reported before (Zúñiga et al. 1983). Both, the analyses of only a single habitat (sand–silt bottom; 5, 10, 20 m) and the small sample area may explain differences compared with the previous study of sublittoral benthos taken between 3 and 130 m. However, the main aim of the present study was to reveal spatial and temporal differences in diversity between three depth zones and over a 7-year time period, respectively.

The shallow stations revealed 48 taxa, 69 taxa were found at intermediate depth, and the highest total species number (72) was found at 20 m. Molluscs, crustaceans and polychaete worms dominated the fauna, both in number of species (28, 27 and 24) and individuals (893, 626 and 372 individuals m<sup>-2</sup>). Echinoderms occurred only in lower numbers (four species, 115 individuals m<sup>-2</sup>) with ophiurids being the most abundant group (in accordance with Zúñiga et al. 1983). While a comparable proportion of molluscs was found by Zúñiga et al. (1983), these authors observed a higher percentage of polychaetes and a lower percentage of crustaceans in their sand stations (molluscs: polychaetes: crustaceans: other invertebrates = 11:8:4:1 as opposed to 10:5:8:2 in the present study). However, our results are consistent with findings of Jaramillo et al. (1998), who analysed the macroinfauna of seven bays off the northern Chilean coast. Their study also revealed that shallower habitats show prevailing abundances of crustaceans while deeper bottoms (50-65 m) are dominated by polychaetes.

# Abundance

Mean macrobenthos abundance was 2,119 individuals m $^{-2}$ , which is consistent with 2,762 individuals m $^{-2}$  estimated by Zúñiga et al. (1983) for their 3–20 m stations. The most abundant bivalve found during our long-term survey was the mussel *Aulacomya ater* with maximum abundances of up to 2,415 individuals m $^{-2}$  at the 10 m stations in summer



**Table 2** Total abundance (A, individuals m $^{-2}$ ) and biomass (B, g AFDM m $^{-2}$ ) between summer (S) 1996 and winter (W) 2002 at 5, 10 and 20 m water depth, H herbivorous, C carnivorous, S sedimentivorous, D detritivorous, O omnivorous, Su suspensivorous

Taxon	S		W		S		W		S		W	
	5 m		5 m		10 m		10 m		20 m		20 m	
	A	В	A	В	A	В	A	В	A	В	A	В
Cnidaria												
Anthothoe chilensis (Su)	-	_	50	10.080	160	32.256	35	7.056	115	23.184	10	2.016
Aschelminthes												
Nematoda indet. (D)	15	ND	5	ND	-	_	40	ND	100	ND	80	ND
Polyplacophora												
Chiton sp. (H)	5	0.420	-	_	90	7.560	35	2.940	80	6.720	170	14.280
Gastropoda												
Aeneator fontainei (C)	_	_	_	_	_	_	_	_	_	_	20	ND
Aesopus aliceae (S) <sup>a</sup>	_	_	_	_	_	_	_	_	_	_	5	ND
Agathotoma ordinaria (C) <sup>a</sup>	_	_	_	_	15	ND	_	_	_	_	_	_
Calliostoma fonkii (C)	_	_	_	_	_	_	_	_	5	ND	_	_
Calyptraea trochiformis (S)	15	7.223	_	_	135	65.003	40	19.260	20	9.630	525	252.788
Cancellaria buccinoides (C)	5	5.140	_	_	10	10.279	_	_	110	113.069	35	35.977
Crassilabrum crassilabrum (S)	_	_	_	_	15	34.262	5	11.421	_	_	_	_
Crepidula dilatata (S)	10	24.711	_	_	145	358.310	95	234.755	_	_	20	49.422
Crucibulum quiriquinae (S)	5	12.058	_	_	315	759.654	105	253.218	695	1,676.062	580	1,398.728
Fissurella peruviana (H)	15	17.445	_	_	220	255.860	30	34.890	5	5.815	25	29.075
Mitra orientalis (C)	255	13.260	_	_	1,090	56.680	985	51.220	625	32.500	720	37.440
Mitrella unifasciata (C)	150	15.000	_	_	3,040	304.000	2,040	204.000	930	93.000	935	93.500
Nassarius gayi (C)	100	11.930	5	0.597	825	98.423	405	48.317	1,460	174.178	1,520	181.336
Nucella sp. (C) <sup>a</sup>	_	_	_	_	_	_	_	_	25	ND	15	ND
Oliva peruviana (C)	30	89.559	45	134.339	_	_	_	_	_	_	_	_
Polinices uber (C)	10	6.483	30	19.449	_	_	5	3.242	_	_	5	3.242
Priene rude (C)	10	38.753	_	_	230	891.319	45	174.389	230	891.319	80	310.024
Salitra radwini (C) <sup>a</sup>	_	_	_	_	15	0.248	25	0.413	80	1.320	90	1.485
Tegula luctuosa (C)	35	46.424	_	_	55	72.952	30		_	_	5	6.632
Trigonostoma tuberculosum (C)	_	_	_	_	20	201.314	10		_	_	_	_
Xanthochorus cassidiformis (C)	15	106.338	5	35.446	15	106.338	5	35.446	70	496.244	10	70.892
Bivalvia		100.000		220		100.000		2211.0	, 0	., 0.2	10	, 0.0, 2
Argopecten purpuratus (Su)	_	_	_	_	90	469.188	45	234.594	10	52.132	30	156.396
Aulacomya ater (Su)	_	_	_	_		6,702.200				3,942.000		
Gari solida (Su)	_	_	_	_	20	0.616	20		10	0.308	5	0.154
Nucula sp. (Su)	70	0.973	_	_	2,770	38.503	525	7.298	5	0.070	75	1.043
Solemya (Petrasma) atacama (Su) <sup>a</sup>	-	-	_	_		_	323	-	110	9.966	55	4.983
Tagelus dombeii (Su)	80	ND	200	ND	_	_	5	ND	30	ND	5	ND
Polychaeta	00	112	200	T T D				112	30	TVD		TID
Archiannelida indet. (D) <sup>a</sup>	_	_	45	ND	_	_	_	_	_	_	10	ND
Capitellidae indet. (C)	_	_	5	0.007	140	0.182	- 595	0.774	90	0.117	315	0.410
Chaetopteridae indet. (S)	_	_	_	-	140	0.102	393	0.774	-	-	10	7.048
Cirratulidae indet. (S)	_	_	5	0.095	10	0.100	_	_	50	0.050	165	0.165
Eunicidae indet. (C) <sup>a</sup>	_	_	3	0.093		0.100	_	_			103	0.103
Flabelligeridae indet. (S) <sup>a</sup>	_	_	_	_	- 5	- ND	-	- ND	5	ND	_	_
<del>-</del>	10	1 207	10	1 207			5 15		10	1 207	- 15	2.001
Glyceridae indet. (C)	10	1.387	10	1.387	5	0.694			10	1.387	15	
Goniadidae indet. (C) <sup>a</sup>	_	-	_	-	_	_	25	0.360	20	0.288	5	0.072



Table 2 continued

Taxon	S		W		S		W		S		W	
	5 m		5 m		10 m		10 m		20 m		20 m	
	A	В	A	В	A	В	A	В	A	В	A	В
Lumbrineridae indet. (D)	_	_	_	_	60	0.738	105	1.292	45	0.554	110	1.353
Magelonidae indet. (D)	_	-	-	-	10	ND	-	-	10	ND	10	ND
Maldanidae indet. (D)	_	-	5	0.089	-	-	-	-	5	0.089	25	0.44
Nephtyidae indet. (C)	95	0.371	250	0.975	60	0.234	320	1.248	605	2.360	1,220	4.75
Nereidae indet. (C)	_	_	30	0.336	65	0.728	180	2.016	480	5.376	425	4.76
Onuphidae indet. (O)	15	0.852	5	0.284	485	27.548	395	22.436	370	21.016	385	21.86
Opheliidae indet. (D)	20	0.618	10	0.309	45	1.391	5	0.155	15	0.464	5	0.15
Orbiniidae indet. (D)	490	1.764	45	0.162	330	1.188	175	0.630	165	0.594	140	0.50
Paraonidae indet. (S)	_	_	_	_	5	ND	_	_	230	ND	210	ND
Phyllodocidae indet. (C)	_	_	_	_	5	ND	_	_	_	_	_	_
Polychaeta indet.	15	ND	20	ND	10	ND	20	ND	90	ND	_	_
Polynoidae indet. (C)	25	1.055	80	3.376	265	11.183	385	16.247	100	4.220	140	5.90
Sabellidae indet. (C)	5	ND	_	_	_	_	_	_	5	ND	_	_
Spionidae indet. (Su)	65	0.117	1,690	3.042	160	0.288	215	0.387	475	0.855	1,110	1.99
Syllidae indet. (C)		ND	25	ND	5	ND	50	ND	10	ND	120	ND
Terebellidae indet. (S)	_	_	_	_	85	25.951	90	27.477	_	_	5	1.52
Nemertini												
Nemertina indet.	_	_	35	0.312	_	_	35	0.312	_	_	100	0.89
Plathelmintes												
Turbellaria indet. (H) <sup>a</sup>	2,980	ND	_	_	_	_	20	ND	_	_	5	ND
Crustacea	2,,,,,	1,2						112				1,2
Acanthonyx petiveri (O) <sup>a</sup>	_	_	_	_	35	0.473	45	0.608	_	_	5	0.06
Alpheus inca (C) <sup>a</sup>	5	0.607	_	_	45	5.459	30	3.639	_	_	25	3.03
Betaeus truncatus (C)	_	-	_	_	100	3.760	30	1.128	30	1.128	15	0.56
Blepharipoda spinimana (Su) <sup>a</sup>	5	ND	_	_	-	_	_	-	_	1.120	-	-
Callianassa sp. (C) <sup>a</sup>	3	ND			5	ND	_		_			
Cancer setosus (C)	_	_	_	_	40	27.724	5	3.466	5	3.466	_	_
Caprella sp. (D)	_	_	_	_	7,690	10.766		3.400	10	0.104	_	_
Cumacea indet. (D) <sup>a</sup>	5	0.093	_	_	7,090	10.700	_	_	10	0.104	_	_
	3	0.093	220	274 404	_	_	_	_	_	_	_	_
Emerita analoga (Su) <sup>a</sup>	_	_	220	274.494	205	- 26.255	205	- 25.265	115	10.225	115	10.22
Eurypanopeus crenatus (C)	_	_	_	_	295	26.255	285	25.365	115	10.235	115	10.23
Eurypodius latreillei (O)	2.700	2 226	2.005	4.704	10	0.406	25	1.015	20	0.812	20	0.81
Gammaridae indet.	2,780	3.336	3,995	4.794	2,105	2.526	3,250	3.900	130	0.156	280	0.33
Gomeza serrata (C) <sup>a</sup>	-	- 0.016	_	_	-	-	-	-	- 10	- 1.022	5	ND
Hepatus chiliensis (C)	5	0.916	_	_	5	0.916	5	0.916	10		5	0.91
Inachoides microrhynchus (O)	-	-	-	-	_	_	15	ND	20	ND	-	-
Latreutes antiborealis (O)	10		5	0.140	_	_	40	1.116	5	0.140	10	0.27
Lepidopa chilensis (Su) <sup>a</sup>	5	ND	-	_	-	_	_	-	-	-	-	_
Mursia gaudichaudi (C)	-	_	-	_	_	_	5	ND	80	ND	_	_
Pagurus sp. (C)	40	2.128	10	0.532	390	20.748	600	31.920	230	12.236	90	4.78
Pilumnoides perlatus (C)	_	-	-	_	125	11.150	135	12.042	25	2.230	5	0.44
Pinnixa transversalis & P. valdiviensis (O)	-	-	-	-	15	0.293	25	0.488	325	6.338	280	5.46
Pseudocorystes sicarius (C) a	5	ND	-	-	10	ND	-	_	-	-	-	-
$Pseudos quillopsis\ lessonii\ (C)\ ^a$	_	_	_	_	-	_	-	_	-	-	5	ND

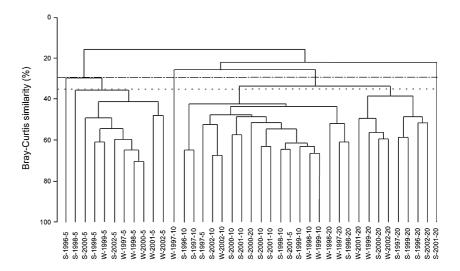


Table 2 continued

Taxon	S		W		S		W		S		W	
	5 m		5 m		10 m		10 m		20 m		20 m	
	A	В	A	В	A	В	A	В	A	В	A I	3
Rhynchocinetes typus (C) <sup>a</sup>	_	_	_	_	10	0.049	55	0.270	_	_	5	0.115
Synalpheus spinifrons (C) <sup>a</sup>	_	_	_	_	15	ND	_	_	_	_	_	_
Echinodermata												
Arbacia spatuligera (H)	-	_	_	_	5	5.211	5	5.211	20	20.842	_	_
Ophiuroidea indet. (D)	5	0.669	5	0.669	2,150	287.455	1,925	257.373	90	12.033	120	16.044
Patiria chilensis (C) <sup>a</sup>	_	_	_	_	35	13.118	25	9.370	_	_	10	3.748
Tetrapygus niger (H) <sup>a</sup>	-	_	_	_	75	17.505	10	2.334	15	3.501	_	_
Hemichordata												
Schizocardium peruvianum	_	_	20	ND	40	ND	5	ND	_	_	_	_
Chordata												
Branchiostoma elongatum (Su)	10	2.652	170	45.084	_	_	_	_	_	_	-	_

ND not defined

Fig. 3 Dendrogram resulting from Bray–Curtis similarities of macrozoobenthos from Mejillones Bay, northern Chile, using abundance data. Most samples from the 5-m level are grouped and separated from the rest of the samples (30% level, ——). The majority of the 20 m samples were arranged in one cluster (35% level, ———), and all 10 m samples except the one taken in winter 1997 group together including some samples from other depth levels (40% level)



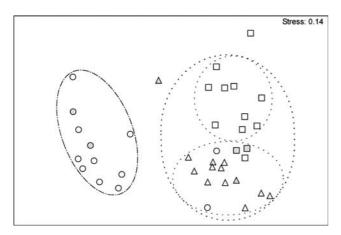
2000, occurring along the whole depth range sampled. It is remarkable that this dominant species was not specifically mentioned in the previous study of Ramorino and Muñiz (1970). Thirteen years later it reached 28.5% (Zúñiga et al. 1983) of the present mean densities. A possible explanation is that the Pacific Decadal Oscillation shifted to warmer conditions in the 1980s and 1990s (Arntz et al. 2006) and created more favourable conditions for this bivalve off northern Chile. One argument supporting this hypothesis is the fact that commercial exploitation is documented from Antofagasta Bay since 1968, but is registered for Mejillones Bay only since 1984 (SAG 1968–1976; Sernap 1978–1992; Sernapesca 1995–2004). Aulacomya ater is a valuable marine resource for the artisanal fishery and aquaculture in Chile, yielding 4,755 t corresponding to 1.6 Mio US \$ in

2003, and 3,322 t corresponding to 1.1 Mio US \$ in 2004. The respective figures for Mejillones Bay were 217 t equivalent to 72,300 US \$ in 2003, and 123 t equivalent to 40,980 US \$ in 2004 (http://www.fao.org/figis/servlet/FiRefServlet?ds=species&fid=3533). Furthermore this mussel provides a habitat for many invertebrate species, a total of 186 species in the case of an *Aulacomya ater* bed off Pisco, Peru (Tarazona and Arntz 2001).

The second most abundant bivalve was *Nucula* sp. inhabiting mainly a depth of 10 m. It was also found in high abundances by Ramorino and Muñiz (1970). Their survey revealed that sand and muddy sand habitats were furthermore dominated by the gastropod *Priene rude* (former *Argobuccinum rude*) whereas this species ranked only on 6th position of the most abundant gastropods during the



<sup>&</sup>lt;sup>a</sup> new records for Mejillones Bay (cf. Zúñiga et al. 1983; Guzmán et al. 1998)



**Fig. 4** MDS-plot resulting from classification analysis (Bray–Curtis similarities) of macrozoobenthos from Mejillones Bay, northern Chile, using abundance data. Most samples from the 5-m level (*open circle*) are more closely related and separated from the rest of the samples (30% level). Furthermore, the majority of the 20 m samples (*open square*) are grouped in one cluster (35% level) and nearly all 10 m samples (*open triangle*) occur in one cluster including some samples from other depth levels. Samples taken during EN 1997–1998 are shaded

present study. Most numerous were *Mitrella unifasciata* followed by *Nassarius gayi*, which is in line with the study of Zúñiga et al. (1983).

In the latter and the present survey a hemichordate (Schizocardium peruvianum) occurred only in low abundances. The chordate Branchiostoma elongatum was found regularly during both surveys, in the present study just at 5 m depth while in the former investigation no depth information was given. In both studies the polychaete family Spionidae was numerically dominant indicating an organically enriched habitat (Heip 1995). Nephtyidae, Orbiniidae and Capitellidae ranked under the six most abundant polychaete taxa. Gammaridae, Caprella sp. and Pagurus sp. were the most abundant crustacean species in both studies.

The present total abundance values are increasing considerably at intermediate depths, which is mainly caused by increasing abundances of the above mentioned bivalves *Aulacomya ater* and *Nucula* sp., the gastropod *Mitrella unifasciata* and ophiuroids. This pattern may reflect the availability of food since primary production is at maximum in a depth of 15 m (Giraldo et al. 2002). Furthermore, the

oxygen concentration measured during the present 7-year study always exceeded 1 ml l<sup>-1</sup> at the 10 m stations, whereas lower oxygen concentrations at 20 m depth might have reduced abundances and limited the distribution of some species (FAO 1975), leading to a virtual absence of macrobenthos at deeper bottoms forming part of the OMZ. Our results are in accordance with findings from the Peruvian Ancón Bay, 1,500 km north of our sampling site: under normal (hypoxic) conditions Tarazona et al. (1988a) estimated maximal values at 15 m depth (4,000 individuals m<sup>-2</sup>). Within the 7 years of our study their maximum value was exceeded only four times at 10 m depth off Mejillones, with a maximum of 14,440 individuals m<sup>-2</sup> (including 7,680 individuals of *Caprella* sp.), while the maximum value at 20 m was 2,830 individuals m<sup>-2</sup>.

#### Diversity

Shannon diversity ranged between 0.94 and 1.95, with lower diversity at shallow depths and highest diversity at 20 m. Our values are somewhat lower than the mean of 2.53 calculated from data of Zúñiga et al. (1983) and results published from five different upwelling bays (Table 3). This may be due to the limited area and to the fact that only a single habitat was monitored during the present study.

## **Biomass**

Mean biomass was 966 g m $^{-2}$  and ranged between 73 (5 m) and 1,519 g m $^{-2}$  (10 m) formalin wet mass (shells included). For the fine sand stations of the same bay Zúñiga et al. (1983) observed a mean of 396 g m $^{-2}$  wet alcohol mass, while Ramorino and Muñiz (1970) estimated 450 g m $^{-2}$  for the coastal zone between 3 and 20 m and a mean of 569 g m $^{-2}$  at stations with gravel (0.1 m $^2$ , Petersen and Smith McIntyre, 0.6 mm mesh, after 70% ethanol fixation). Their maximum value of 890.2 g m $^{-2}$  was measured at station No. 31 (23.05.1°S, 70.26.0°W), which was close to our sampling site ( $\sim$ 3 km southwest).

At 10 and 20 m depth our biomass values correspond well with the former studies (Table 4), if the mussel *Aulac*-

**Table 3** Range of diversity (H') and evenness (J') of five different upwelling bays

Site	Diversity (H')	Evenness (J')	Reference
Mejillones (Chile)	0.94–1.95	0.54-0.71	This study
Mejillones (Chile)	1.74-3.06	0.50-0.74	Zúñiga et al. (1983)
Galicia (Spain)	2.00-5.00	ND	Gomez et al. (2003)
Galicia (Spain)	1.55-4.91	0.55-0.80	López-Jamar et al. (1992)
Gulf of Cádiz (Spain)	0.35-2.76	0.18 - 0.78	DelValls et al. (1998)
California (USA)	3.40-3.70	0.40-0.50	Bergen et al. (2001)
New Jersey (USA)	1.64-2.41	0.54-0.71	Byrnes et al. (2004)



Table 4 Percentages of different mayor groups contributing to the total biomass at different areas of Mejillones Bay from three different studies

Molluscs (%)	Polychaetes (%)	Crustaceans (%)	Other invertebrates (%)	Total biomass (g m <sup>-2</sup> )	Area depth, sediment	Reference
82.6	2.8	2.1	12.5	890.2	6 m fine sand	Ramorino and Muñiz (1970)
90.0	5.6	4.3	0.1	396	3-130 m fine sand	Zúñiga et al. (1983)
98.5 (59.5)	0.1 (1.7)	1.2 (32.1)	0.2 (6.7)	73 (72)	5 m fine sand	This study
98.5 (83.6)	0.2 (2.4)	0.3 (3.3)	1.0 (10.7)	1,519 (474)	10 m fine sand	This study
98.5 (96.0)	0.5 (1.4)	0.4 (1.0)	0.6 (1.6)	1,304 (496)	20 m fine sand	This study

Values of the present study are provided with (and without) the dominating bivalve Aulacomya ater. Biomass in g m<sup>-2</sup> ethanol wet mass in the case of the two former studies, and formalin wet mass (this study)

omya ater is not considered, as this species was no dominant faunistic element in the two earlier investigations (Ramorino and Muñiz 1970; Zúñiga et al. 1983). Thus, the present survey indicates a significant increase in overall biomass resulting from enhanced abundances of Aulacomva ater, which, however, was one order of magnitude lower than that of Peruvian mussel beds (up to  $40,000 \text{ g m}^{-2}$ , Tarazona and Arntz 2001).

In agreement with our results, Ramorino and Muñiz (1970) reported that molluscs were the main contributors to overall biomass. Taking into account only their station No. 31, the percentage of molluscs was 83% and agrees well with the mean of 89% of the respective biomass estimated during the present study. Here, the mollusc biomass averaged 893 g m<sup>-2</sup> formalin wet mass with maximum values of up to  $15.9 \text{ kg m}^{-2}$  at 10 m in summer 2000, which is again mainly allocated to a high biomass of the mussel Aulacomya ater, especially at the 5 and 10 m stations. Further main contributors were the gastropods Crucibulum quiriquinae (up to 1.1 kg m<sup>-2</sup>, summer 1999, 20 m) and Priene rude (up to 290 g m<sup>-2</sup> in summer 1998 at 20 m). Crustaceans made up 2.1% in the former study but were more prominent during the present investigation (7.6%). The crustacean biomass was dominated by the decapod Pagurus sp.  $(17.8 \text{ g m}^{-2} \text{ at the } 10 \text{ m stations in winter})$ 1998). For the neighbouring Antofagasta Bay (southern bay of the Peninsula Mejillones) Jaramillo et al. (1998) also identified Pagurus villosus as the main contributor to the crustacean biomass. Polychaete worms contributed 0.54% to the total biomass, which is lower than the mean value of 2.8% estimated by Ramorino and Muñiz (1970). Terebellidae contributed most to the polychaete biomass reaching up to 26.5 g m<sup>-2</sup> at the 10 m stations in winter 2000, while Onuphidae ranked second accounting for nearly 13.6 g m<sup>-2</sup> at the 10 m stations in summer 1998, and for more than  $13.1 \text{ g m}^{-2}$  at 20 m in summer 1998 and winter 1999. This is in line with results of Jaramillo et al. (1998) who observed that this polychaete family and to a lesser extent Spiophanes soederstroemi were the major contributors to the secondary production.



Feeding modes

The fauna was dominated by carnivorous species (48%), 15% were suspensivorous, 13% sedimentivorous, 11% detritivorous, 7% omnivorous and 6% herbivorous. Dominating carnivores were the gastropods Mitra orientalis, Mitrella unifasciata and Nassarius gayi, the polychaete families Nephtyidae and Nereidae and the crustaceans Gammaridae and Pagurus sp. Prominent suspensivorous species were the bivalves Aulacomya ater and Nucula sp. and the polychaete family Spionidae, while the gastropod Crucibulum quiriquinae dominated the sedimentivorous group. The polychaete families Capitellidae and Orbiniidae, the amphipods Caprella sp. and ophiuroids were the most numerous detritivorous species.

In a study conducted in mid Concepción Bay (28 m; Central Chile) also carnivorous or omnivorous species were dominating (30%) the soft sediment fauna. Deposit-feeders contributed 26%, sub-surface deposit-feeders 22%, interface-feeders 13% and suspension feeders 9% (Gutiérrez et al. 2000). Differences between the two surveys may be explained by the deeper depth zone sampled in the latter study since there is a gradient in the composition of benthic communities from prevailing abundances of crustaceans and molluscs (predominantly carnivorous and suspensivorous) in shallower habitats, to dominance of polychaetes (mainly sedimentivorous) in deeper zones (Jaramillo et al. 1998), as would be predicted for a highly productive area with high sedimentation rates (Pearson and Rosenberg 1987; Tarazona et al. 1996).

#### El Niño as a community modulating factor

According to Ulloa et al. (2001) who analysed time-series data of a coastal location off Antofagasta (23°03'S, 70°27′W), a first marked deepening of the thermocline and oxycline occurred at the end of April 1997, indicating the arrival of perturbations associated with the start of 1997-1998 EN in the region. Indeed, the 10 m sample taken during winter 1997 does not match the group of the remaining



10 m samples (Figs. 3, 4). Higher temperatures as a consequence of EN 1997-1998 might have caused this community change. Figure 2 also indicates a significant decrease in species richness at 10 m depth, which is associated with the onset of EN. The four gastropods Mitrella unifasciata, Nassarius gayi, Nucella sp. and Priene rude, the polychaete families Onuphidae and Polynoidae and the crustacean Eurypanopeus crenatus were especially affected. The population of Aulacomya ater decreased significantly at 10 m depth, but the abundance of this bivalve increased at 20 m depth. However, landings of Mejillones Bay dropped from 227 t (yearly mean of first 10 years of exploitation) during and after EN to 74 (1997) and 18 t (1998), respectively, until the previous level was reached again in 2001 (246 t) (Sernapesca 2001). In line with these findings shallow banks (<15 m) of Aulacomya ater were destroyed in Peru between Huacho and Pisco during EN 1982–1983 and only deeper populations survived the event (Soenens 1985).

Oxygen saturation was identified to be the ecological master factor modulating sublitoral soft-bottom communities in the Humboldt Current during EN (Tarazona et al. 1988a, b, 1996; Gutiérrez et al. 2000; Peña et al. 2006). The oxygen concentration significantly increased at all depth zones during EN 1997-1998, however, similar high values were also detected during non-EN conditions (Fig. 2). Oxygen concentration of the bottom water at 20 m depth was never below  $0.7 \text{ ml l}^{-1}$  during the 7 years. Levin et al. (1991) suggested that oxygen concentrations lower than 0.3 ml l<sup>-1</sup> limit macrofaunal community dynamics. Therefore, the observed concentrations may not have exerted inhibitory effects on the benthic fauna of Mejilliones Bay. This is also supported by abundant deposit-feeding polychaetes (Orbiniidae), which are typical of higher successional stages of the community (Tarazona et al. 1988a, 1996; López-Jamar et al. 1992), whereas suspension feeders such as the polychaete Owenia sp. dominated during EN 1992–1993 (Tarazona et al. 1996). The total number of taxa reflected the pattern of oxygen concentration during the first 6 years, and oxygen levels exceeding 2.8 ml l<sup>-1</sup> were related to the highest numbers of taxa except for winter 2002.

The oxygen signal of EN is far less clear for the fauna of Mejillones Bay (Fig. 2) than it is off Peru and in deeper living communities of Concepción Bay (28 m), where Vásquez (1999) observed a significant increase in macrofaunal abundance, biomass and species richness during the 1997–1998 EN. In this bay the induced changes followed the clear pattern reported from coastal sediments off Peru during previous EN events (Tarazona et al. 1988a, 1996). Under non-EN conditions the oxygen concentration of the bottom water was low leading to mass mortalities of fauna settled during more favourable conditions (Díaz and Rosenberg 1995; Laudien et al. 2002). During EN oxygen saturation increased significantly (≥ 1 ml 1<sup>-1</sup>), triggering both an

extended vertical distribution and a more diverse faunal composition (Gutiérrez et al. 2000). During EN 1982–1983 dissolved oxygen just above the seafloor in Ancón Bay even doubled in relation to average values (Arntz et al. 2006).

This suggests that EN-induced enhanced oxygen levels significantly increase diversity only in those communities, where abundances and species richness are normally limited due to oxygen stress and, thus, unfavourable settling conditions for larvae occur (Arntz et al. 2006; Peña et al. 2006). Oxygen limitation (Levin et al. 1991) explains the low diversity during non-EN years at deeper bottoms (Palma et al. 2005). When physiological tolerance limits are no longer exceeded due to improved oxygen concentrations in the bottom water (Tarazona et al. 1988b; Gutiérrez et al. 2000; Ulloa et al. 2001) previously excluded species may extend their distribution to lower and greater depths ("immigrants" sensu Tarazona et al. 1988a) or proliferate strongly ("opportunists"). Additionally subordinate and carnivorous species may be allowed to re-emerge (Valdivia et al. 2005). This is in line with observations of Tarazona et al. (1996) who stated that very strong or very prolonged EN events may produce favourable conditions only in hypoxic areas, reflected in considerable community changes although the species numbers did never reach those of comparable bays with better oxygenation. Although McPhaden (1999) suggested the 1997-1998 EN as the strongest on record, according to some physical indices, the biological impact off northern Chile was not as catastrophic as generally expected. This does not only hold true for the analysed soft-bottom community, but also for the pelagic ecosystem of the same area (Ulloa et al. 2001). Differences in the impact compared with previous events may be attributed to the distinct seasonal onset (Arntz 2002): while EN 1982– 1983 started in austral spring, just before the reproductive season, EN 1987-1998 commenced in late austral autumn (and thus in the northern hemisphere reproductive season).

Acknowledgments We are grateful to all colleagues participating in the sampling and helping to analyse samples, especially to Rosa Chávez, Fernanda Orellana, Nilda Paredes, Isabel Valdivia and Cecilia Villalobos. We would very much like to thank the crew of RV 'Puri' (University of Antofagasta) for help and assistance at sea. The German BMBF and the Chilean CONICYT provided travel allowance (CONICYT/BMBF 2001-137). This is CENSOR contribution 082. The field work was partially financed by INTERACID Chile Ltd.

#### References

Alheit J, Bernal P (1993) Effects of physical and biological changes on the biomass yield of the Humboldt Current ecosystem. In: Sherman K, Alexander LM, Gold BD (eds) Large Marine Ecosystems V: Stress, Migration and Sustainability. American Association for the Advancement of Sciences, Washington, pp 53–68

Arntz WE (2002) The role of El Niño, La Niña and climate change in the Pacific Eastern Boundary Currents: An integrated introductory



- view. In: Salinas S, Urban H-J, Arntz WE (eds) Extended Abstracts of the Symposium "Impacts of El Niño and basin-scale climate change on ecosystems and living resources: A comparison between the California and the Humboldt current systems", Invest Mar 30:81–82
- Arntz WE, Fahrbach E (1991) El Niño-climate experiment of nature (in German, Spanish edition in 1996, 312pp). Birkhäuser Verlag, Basel (Switzerland)
- Arntz WE, Gallardo VA, Gutiérrez D, Isla E, Levin LA, Mendo J, Neira C, Rowe GT, Tarazona J, Wolff M (2006) El Niño and similar perturbation effects on the benthos of the Humboldt, California, and Benguela Current upwelling ecosystems. Ad Geo 6:243–265
- Avendaño Díaz M (1993) Données sur la biologie d' *Argopecten pur-puratus* (Lamarck, 1819), mollusque bivalve du Chili. Ph.D. thesis, Université de Bretagne Occidentale, Brest, France
- Avendaño Díaz M, Cantillánez M (1992) Colecta artificial de semilla de Argopecten purpuratus (Lamarck, 1819) en la bahía de Mejillones, Chile, II. Observaciones sobre niveles óptimos de captación. Estud Oceanol 11:39–43
- Avendaño Díaz M, Le Pennec M (1997) Intraspecific variation in gametogenesis in two populations of the Chilean mollusc bivalve, *Argopecten purpuratus* (Lamarck). Aquacult Res 28:175–182
- Barber RT, Smith RL (1981) Coastal upwelling ecosystems. In: Longhurst AR (ed) Analysis of Marine Ecosystems. Academic, New York, pp 31–68
- Bergen M, Weisberg SB, Smith RW, Cadien DB, Dalkey A, Montagne DE, Stull JK, Velarde RG, Ranasinghe JA (2001) Relationship between depth, sediment, latitude, and the structure of benthic infaunal assemblages on the mainland shelf of southern California. Mar Biol 138:637–647
- Brandhorst W (1971) Condiciones oceanográficas estivales frente a la costa de Chile. Rev Biol Mar 14:45–84
- Byrnes MR, Hammer RM, Thibaut TD, Snyder DB (2004) Effects of sand mining on physical processes and biological communities offshore New Jersey, USA. J Coast Res 20:25–43
- Chávez CP, Riquelme SC (1994) Analisis de calidad bacteriológica en reproductores de Argopecten purpuratus (Lamarck, 1819) para su uso en acuicultura. Rev Latinoam Acuicult (Lima) 43:96–99
- Clarke KR, Gorley RN (2001) PRIMER v5: User Manual/Tutorial. PRIMER-E, Plymouth, UK
- DelValls TA, Conradi M, Garcia-Adiego E, Forja JM, Gómez-Parra A (1998) Analysis of macrobenthic community structure in relation to different environmental sources of contamination in two littoral ecosystems from the Gulf of Cádiz (SW Spain). Hydrobiologia 385:59–70
- Díaz RJ, Rosenberg R (1995) Marine benthic hypoxia: A review of its ecological effects and the behavioural responses of benthic macrofauna. Oceanogr Mar Biol Ann Rev 33:245–303
- Escribano R (1998) Population dynamics of *Calanus chilensis* from northern Chile. Fish Oceanogr 7:245–251
- Escribano R, Hidalgo P (2000) Spatial distribution of copepods in the north of the Humboldt Current region off Chile during coastal upwelling. J Mar Biol Assoc UK 80:283–290
- Escribano R, Marín V, Hidalgo P, Olivares G (2002) Physical-biological interactions in the pelagic ecosystem of the nearshore zone of the northern Humboldt Current system. In: Castilla JC, Largier J (eds) The Oceanography and Ecology of the Near Shore Bays in Chile. Proceedings of the International Symposium on Linkages and Dynamics of Coastal Systems: Open Coast and Embayments, Ediciones Universidad Católica de Chile, Santiago, pp 145–175
- Escribano R, Daneri G, Farias L, Gallardo VA, González HE, Gutiérrez D, Lange CB, Morales CE, Pizarro O, Ulloa O (2004) Biological and chemical consequences of the 1997–1998 El Niño in the Chilean coastal upwelling system: a synthesis. Deep Sea Res II 51(20–21):2389–2411

- FAO (1975) Grupo mixto de expertos OCMI/FAO/UNESCO/OMS/ OEA/Naciones Unidas sobre los aspectos científicos de la contaminación de las aquas del mar. GESAMP Informes y Estudios 1
- Follegati R (1986) Edad, crecimiento y analisis de curvas polinodales de frecuencia de tallas y pesos en locate *Thais chocolata*, en la II Region. Source Biota Osorno 1:63
- Fonseca T (1989) An overview of the poleward undercurrent and upwelling along the Chilean coast. In: Neshyba SJ, Moores CNK, Smith RL, Barber RT (eds) Poleward Flows along Eastern Ocean Boundaries. Springer, New York, pp 203–228
- Fuenzalida R (1992a) Proceso de surgencia en la región norte de Chile, latitudes 30°30'S-21°45'S. Invest Cient Tecnol Ser Cienc Mar 2:79–103
- Fuenzalida R (1992b) Oceanographic and meteorological anamolies during the development of El Niño 1991–1992 at the Chilean coast (20°18'S). Invest Pesq (Chile) 37:67–72
- Gallardo VA (1963) Notas sobre la densidad de la fauna bentónica en el sublitoral del norte de Chile. Gayana (Zool) 10:1–15
- Gallardo VA, Palma M, Carrasco FD, Gutiérrez D, Levin LA, Cañete JI (2004) Macrobenthic zonation caused by the oxygen minimum zone on the shelf and slope off central Chile. Deep-Sea Res II 51:2475–2490
- Giraldo A, Escribano R, Marín V (2002) Spatial distribution of Calanus chilensis off Mejillones Peninsula (northern Chile): ecological consequences upon coastal upwelling. Mar Ecol Prog Ser 230:225–234
- Gomez Gesteira JL, Dauvin JC, Salvande Fraga M (2003) Taxonomic level for assessing oil spill effects on soft-bottom sublittoral benthic communities. Mar Pollut Bull 46:562–572
- Gonzalez A, Marín V (1998) Distribution and life cycle of *Calanus chilensis* and *Centropages brachiatus* in the Chilean coast: a GIS approach. Mar Ecol Prog Ser 165:109–117
- Gutiérrez MJ, Zúñiga Romero O (1976) *Cancer setosus* Molina in the southern Mejillones Bay (Crustacea, Decapoda, Branchyura). Rev Biol Mar 16:1–25
- Gutiérrez D, Gallardo VA, Mayor S, Neira C, Vásquez C, Sellanes J, Rivas M, Soto A, Carrasco F, Baltazar M (2000) Effects of dissolved oxygen and fresh organic matter on the bioturbation potential of macrofauna in sublittoral sediments off Central Chile during the 1997/1998 El Niño. Mar Ecol Prog Ser 202:81–99
- Guzmán N, Saá S, Ortlieb L (1998) Descriptive catalogue of nearshore molluscs (Gastropoda and Pelecypoda) from Antofagasta area, 23°S (Chile). Estud Oceanol Fac Recur Mar Univ Antofagasta 17:17–86
- Hebbeln D, and cruise participants (2001) PUCK: report and preliminary results of R/V Sonne SO 156, Valparaíso (Chile)—Talcahuano (Chile), March 29–May 14, 2001. Ber Geo Univ Bremen 182
- Hebbeln D, Wefer G (2003) Final report for the BMBF project PUCK—SO-156 "Interrelationships between productivity and environmental conditions along the Chilean continental slope". FB Geowiss. Univ Bremen
- Heip C (1995) Eutrophication and zoobenthos dynamics. Ophelia 41:113–136
- Henríquez R, Olivares A (1980) Ciclo estacional de la cholga Aulacomya ater (Molina 1782) en la Bahía de Mejillones. Arch Biol Med Exp 13:74
- Jaramillo E, Carrasco F, Quijon P, Pino M, Contreras H (1998) Distribución y estructura comunitaria de la macroinfauna bentónica en la costa del norte de Chile. Rev Hist Nat 71:459–478
- Laudien J, Schiedek D, Brey T, Arntz WE, Pörtner H-O (2002) Survivorship of juvenile surf clams *Donax serra* (Bivalvia, Donacidae) exposed to severe hypoxia and hydrogen sulphide. J Exp Mar Biol Ecol 271:9–23
- Levin LA (2003) Oxygen minimum zone benthos: adaptation and community response to hypoxia. Oceanogr Mar Biol Ann Rev 41:1-4



- Levin LA, Huggett CL, Wishner KF (1991) Control of deep-sea benthic community structure by oxygen and organic-matter gradients in the eastern Pacific Ocean. J Mar Res 49:763–800
- López-Jamar E, Cal RM, González G, Hanson RB, Rey J, Santiago G, Tenore KR (1992) Upwelling and outwelling effects on the benthic regime of the continental shelf off Galicia, NW Spain. J Mar Res 50:465–488
- Mann KH, Lazier JRN (1991) Dynamics of Marine Ecosystems. Blackwell, Oxford
- Marín V, Olivares G (1999) Estacionalidad de la productividad primaria en Bahía Mejillones del sur: una aproximación proceso-funcional. Rev Chil Hist Nat 72:629–641
- Marín V, Rodríguez L, Vallejo L, Fuenteseca J, Oyarce E (1993) Efectos de la surgencia costera sobre la productividad primaria primavera de Bahía Mejillones del Sur (Antofagasta, Chile). Rev Chil Hist Nat 66:479–491
- Marín VH, Escribano R, Delgado LE, Olivares G, Hidalgo P (2001) Nearshore circulation in a coastal upwelling site off the northern Humboldt Current system. Cont Shelf Res 21:1317–1329
- McPhaden MJ (1999) Genesis and evolution of the 1997–98 El Niño. Science 283:950–954
- Miranda BO (1975) Crecimiento y estructura poblacional de *Thais* (*Stromanita*) *chocolata* (Duclos, 1832), en la bahía de Mejillones de Sur, Chile. (Mollusca, Gastropoda, Thaididae). Rev Biol Mar Dep Oceanol Univ Chile 15:263–286
- Moraga D, Avendaño M, Peña J, Le Pennec M, Tanguy A, Baron J (2001) Genetic and morphological differentiation between two pectinid populations of Argopecten purpuratus from the northern Chilean coast. Estud Oceanol 20:51–60
- Morales CE, Blanco JS, Braun M, Reyes H, Silva N (1996) Chlorophyll-*a* distribution and associated oceanographic conditions in the upwelling region off northern Chile during the winter and spring 1993. Deep-Sea Res 43:267–289
- Navea E, Miranda O (1980) Ciclo annual de las conditiones oceanográficas en Mejillones del Sur (Chile). Rev Chil Biol Mar 17:97– 134
- Neira C, Gad G, Arroyo NL, Decraemer W (2001) Glochynema bathyperuvensis sp.n. (Nematoda, Epsilonematidae): a new species from Peruvian bathyal sediments, SE Pacific Ocean, Contr Zool 70:147–159
- Pagès F, González HE, Ramón M, Sobarzo M, Gili J-M (2001) Gelatinous zooplankton assemblages associated with water masses in the Humboldt Current System, and potential predatory impact by Bassia bassensis (Siphonophora: Calycophorae). Mar Ecol Prog Ser 210:13–24
- Palma M, Quiroga E, Gallardo VA, Arntz W, Gerdes D, Schneider W, Hebbeln D (2005) Macrobenthic animal assemblages of the continental margin off Chile (22 to 42°S). J Mar Biol Assoc UK 85:233, 245
- Peña TS, Johst K, Grimm V, Arntz W, Tarazona J (2006) Disentangling the effects of El Niño on a population of the polychaete *Sigambra bassi* in the Bay of Ancón, Peru. Ad Geo 6:161–166
- Pearson TH, Rosenberg R (1987) Feast and famine: structuring factors in marine benthic communities. In: Gee JHR, Giller PS (eds) Organization of Communities, Past and Present. Blackwell, Oxford, pp 373–395
- Ramorino AM, Muñiz L (1970) Estudio cuantitativo general sobre la fauna del fondo de la Bahía de Mejillones. Rev Biol Mar (Valparaíso) 14:79–93
- Robles F, Ulloa A, Pineda J (1975) Analysis of two photographs from ERIS as possible indicators of coastal upwelling in northern Chile. In: International Symposium Coastal Upwelling Proceedings. Coquimbo, Chile, 18–19 November
- Rodríguez L, Zárate O, Oyarce E (1986) Produccion primaria del fitoplancton y su relación con la temperatura, oxigeno, nutrientes y salinidad en la Bahía de Mejillones del Sur. Rev Biol Mar 22:75–96

- Rodríguez L, Marín V, Farías M, Oyarce E (1991) Identification of an upwelling zone by remote sensing and in situ measurements in Mejillones del Sur Bay (Antofagasta-Chile). Sci Mar 55:467–473
- Rojo M, Laudien J (2005) Granulometric composition of a soft sediment habitat in Mejillones Bay (northern Chile), PANGAEA, DOI:10.1594/PANGAEA.308893
- Rojo M, Laudien J, Thatje S, Oliva M, Arntz W (2005a) Time series—including El Niño 1997/98—of temperature and oxygen concentrations at station MSB\_1 in Mejillones Bay (northern Chilean Humboldt Current Upwelling system), PANGAEA, DOI:10.1594/PANGAEA.269927
- Rojo M, Laudien J, Thatje S, Oliva M, Arntz W (2005b) Time series—including El Niño 1997/98—of temperature and oxygen concentrations at station MSB\_2 in Mejillones Bay (northern Chilean Humboldt Current Upwelling system), PANGAEA, DOI:10.1594/PANGAEA.269928
- Rojo M, Laudien J, Thatje S, Oliva M, Arntz W (2005c) Time series—including El Niño 1997/98—of temperature and oxygen concentrations at station MSB\_3 in Mejillones Bay (northern Chilean Humboldt Current Upwelling system), PANGAEA, DOI:10.1594/PANGAEA.269929
- SAG (1968–1976) Anuario Estadístico de Pesca Servicio Agricola y Ganadero, Division de Pesca y Caza, República de Chile, Ministerio de Agricultura
- Santa Cruz GS (1976) Resultados de algunas experiencias de cultivo de cholgas (*Aulacomya ater*) en la Bahía de Mejillones. Inst Fomento Pesq (Santiago, Chile) 60
- Sernap (1978–1992) Anuario Estadístico de Pesca. República de Chile, Ministerio de Economía, Fomento y Reconstrucción
- Sernapesca (1995–2004) Anuario Estadístico de Pesca. Servicio Nacional de Pesca. Ministerio de Economía, Fomento y Reconstrucción de Chile, Valparaíso, Chile
- Soenens P (1985) Estúdios preliminares sobre el efecto del fenómeno "El Niño" 1982–1983 en comunidades de *Aulacomya ater*. In: Arntz WE, Landa A, Tarazona J (eds) "El Niño". Su impacto en la fauna marina. Bol Inst Mar Perú-Callao (special edition), 51–53
- Strub PT, Mesías JM, Montecino V, Rutllant J, Salinas S (1998) Coastal ocean circulation off western South America. Coastal segment (6,E). In: Robinson AR, Brink KH (eds) The sea 11. Wiley, New York, pp 273–308
- Taraba AA (1959) Perfiles batitermográficos frente a la costa de Chile.
   In: Proceedings of the international Oceanographic Congress,
   New York
- Tarazona J, Arntz WE (2001) The Peruvian coastal upwelling system.
  In: Seeliger U, Kjerfve B (eds) Coastal marine ecosystems of Latin America. Springer, Berlin, pp 229–244
- Tarazona J, Salzwedel H, Arntz W (1988a) Oscillations of macrobenthos in shallow waters of the Peruvian central coast induced by El Niño 1982–83. J Mar Res 46:593–611
- Tarazona J, Salzwedel H, Arntz W (1988b) Positive effects of "El Niño" on macrozoobenthos inhabiting hypoxic areas of the Peruvian upwelling system. Oecologia 76:184–190
- Tarazona J, Arntz WE, Canahuire E (1996) Impact of two "El Niño" events of different intensity on the hypoxic soft bottom macrobenthos off the central Peruvian coast. Mar Ecol 17:425–446
- Tomicic JJ (1985) Efectos del fenómeno El Niño 1982–83 en las comunidades litorales de la Península Mejillones. Invest Pesq (Chile) 32:209–213
- Ulloa O, Escribano R, Hormazabal S, Quiñones RA, González RR, Ramos M (2001) Evolution and biological effects of the 1997–98 El Niño in the upwelling ecosystem off northern Chile. Geophys Res Lett 28:1591–1594
- Valdés J, Vargas G, Sifeddine A, Ortlieb L, Guiñez M (2005) Distribution and enrichment evaluation of heavy metals in Mejillones Bay (23°S), Northern Chile: geochemical and statistical approach. Mar Pollut Bull 50:1558–1568



- Valdivia N, Heidemann A, Thiel M, Molis M, Wahl M (2005) Effects of disturbance on the diversity of hard-bottom macrobenthic communities on the coast of Chile. Mar Ecol Prog Ser 299:45–54
- Vásquez C (1999) Variación temporal y espacial de la macroinfauna bentónica de Bahía Concepción y plataforma continental adya-
- cente (36°40'S, 73°02'W). Marine Biology thesis, Univ. Concepción, Concepción
- Zúñiga Romero O, Baeza Kuroki H, Castro Romero R (1983) Análisis de la macrofauna bentónica del sublitoral de la Bahía de Mejillones del Sur. Estud Oceanol Fac Recur Mar Univ Antofagasta 3:41–62

