
Thickness Retrieval of Deformed Sea Ice with Airborne EM Error Evaluation using a 3D Finite Element Forward Model

# Stefan Hendricks<sup>1</sup>, Christian Haas<sup>2</sup>



## Sea Ice

The sea ice cover is the interface between ocean and atmosphere has a significant impact on the polar climate system:

- surface albedo (intake of solar radiation)
- heat & momentum transfer between atmosphere and ocean

# Limitations of 1D Approach

- Common ice deformation results in high thickness variability within EM footprint (invalid 1D geometry assumption)
- Salt water intrusion in blocky ice deformation structures (invalid assumption of non-conductive sea ice layer)



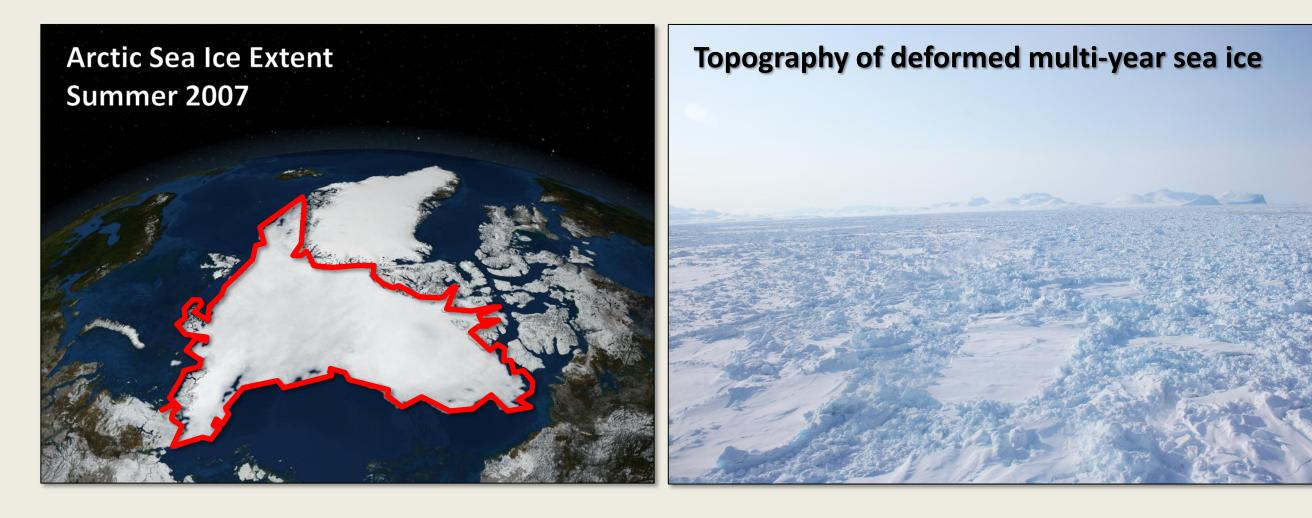


<sup>1</sup> Alfred Wegener Institute
Bremerhaven, Germany
*stefan.hendricks@awi.de*

<sup>2</sup> University of Alberta Edmonton, Canada

- saltwater formation & freshwater flux
- habitat for marine mammals & smaller organisms
- hazard to commercial operations

These properties are directly related to the thickness distribution of the ice cover. Thickness information is sparse due to the remote location and demanding retrieval methods.



### Airborne EM Sea Ice Thickness Retrieval

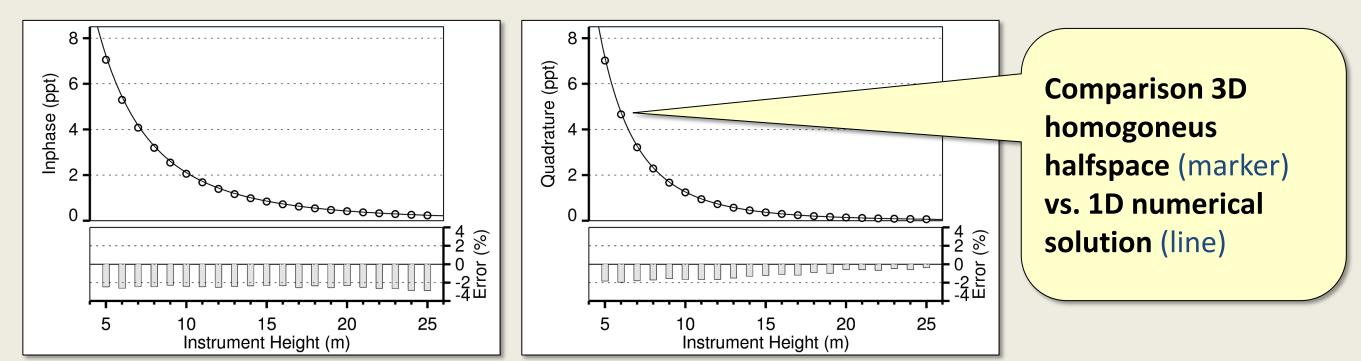
Airborne electromagnetic (AEM) induction sounding is used for sea ice thickness retrieval from helicopters and fixed-wing airplanes. Since 2001, the Alfred Wegener Institute operates a towed frequency-domain EM AEM ice thickness biased over deformed sea ice, which represents a large fraction of sea ice volume

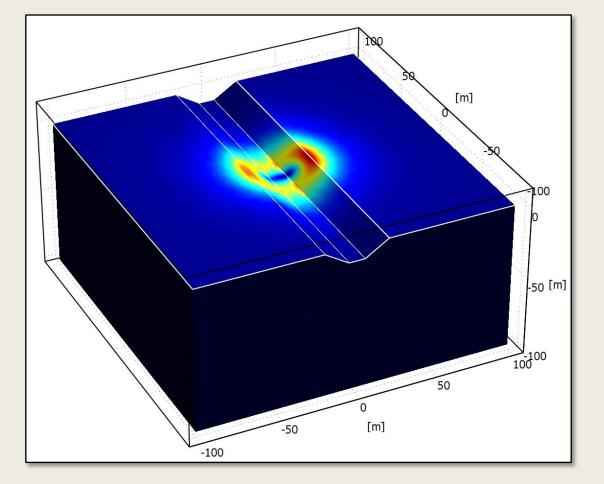
### **Error Estimation using a 3D Forward Model**

The Model:


Software	Comsol Multiphysics (AC/DC Module)
App. Mode	Magnetostatics (Magnetic Potential, Induction Currents)
Grid	Tetraheder (Finite-Elements)
Size	120k – 400k Elements
Computer	HP Workstation (2 Xeon-CPU's, 20 GB Ram)

#### Model precision:





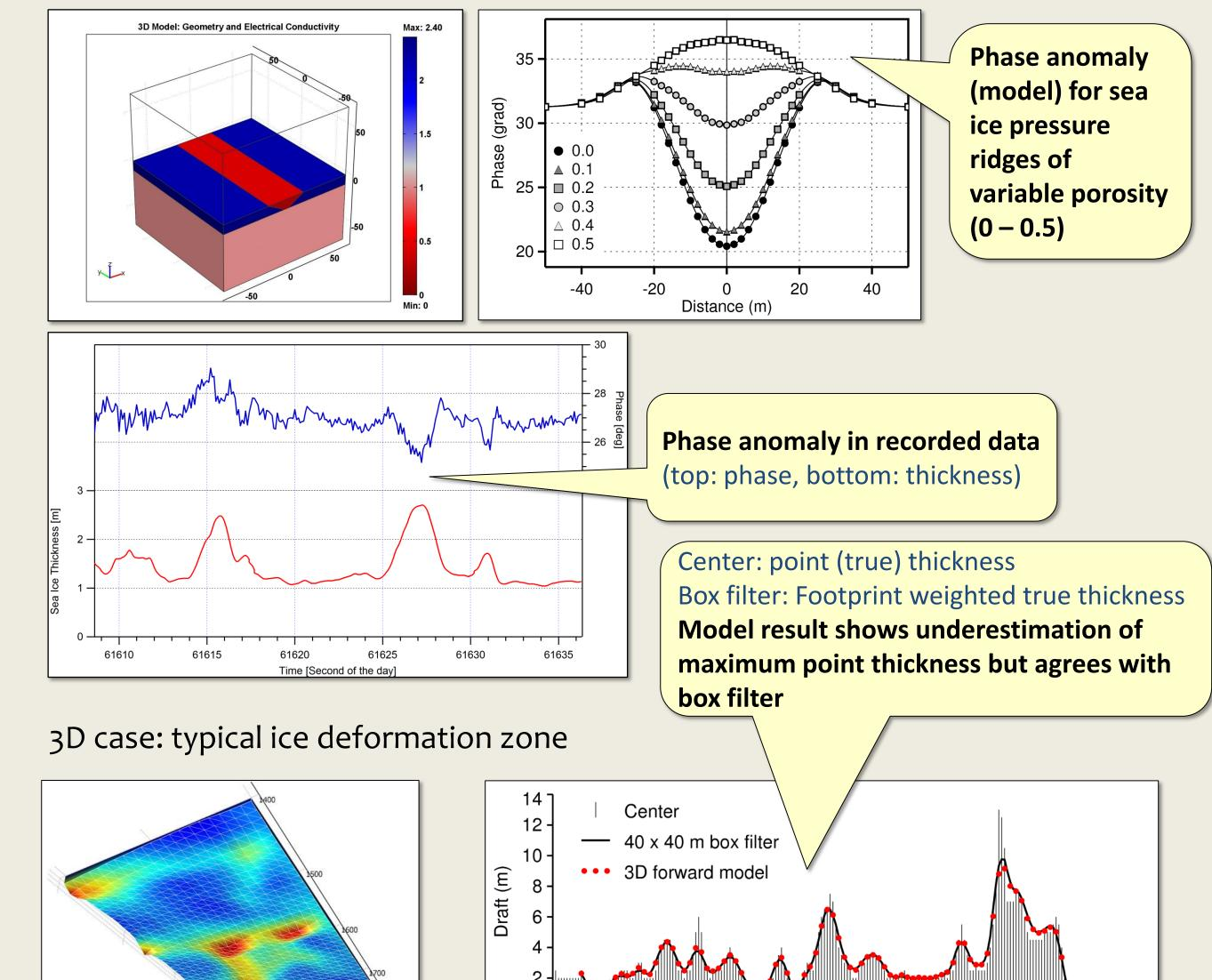
#### sensor, the so-called EM-Bird.

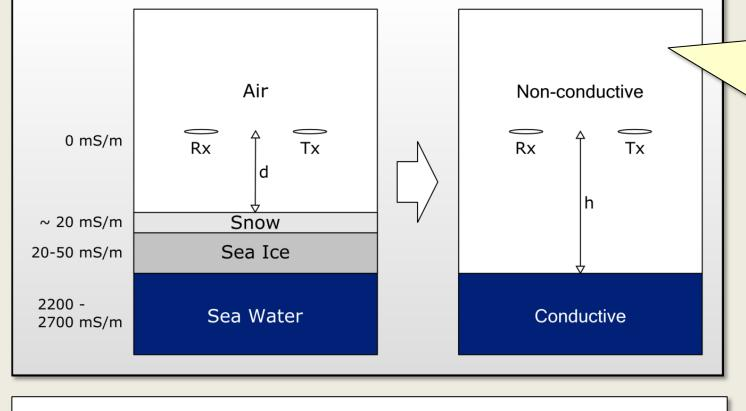


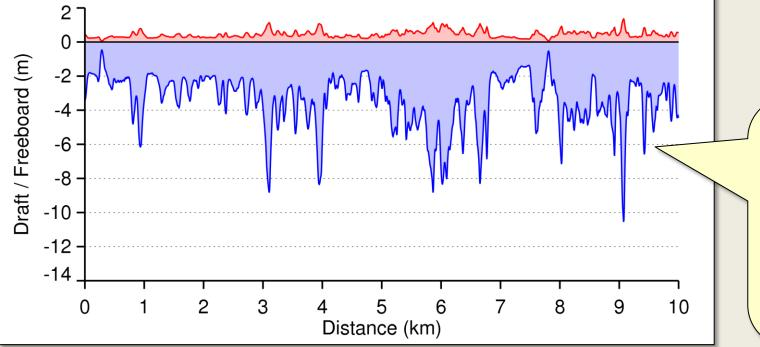
# **1D Ice Thickness Retrieval**

The conductivity contrast between sea ice and sea water can be used to estimate the distance of the EM sensor to the ice-water interface assuming conditions of a homogenous halfspace. A laser altimeter measures the corresponding distance to the air-snow interface, yielding total (ice + snow) thickness.

#### 2D case: Sea Ice Pressure Ridge







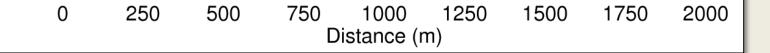
- 1D assumptions:Ice & Snow of negligible
- conductivity
- Ice level within footprint
- Homogenous halfspace

(Only variable: sea water conductivity)

- Typical sea ice thickness profile:
- high spatial variability
- Thick ice: pressure ridges From in-situ validation data:
- Underestimation of ridge thickness

approx. 50 – 60 %





### **Conclusions & Discussion**

- 3D Finite-Element Model for Frequency-Domain Electromagnetics
- Application to sea ice thickness retrieval with airborne EM
- Error evaluation of 1D Interpretation:
  - Underestimation of peak thickness of pressure ridges: 50 60%
  - Overestimation of pressure ridge width
  - Mean sea ice thickness almost conserved value
- Phase anomaly may yield water content of ridges
- Outlook: Further studies on multi-frequency EM-Bird

IUGG XXV General Assembly, Melbourne, 27 June – 8 July 2011