


TRACKING RECORDER DK600 Series



TRACKING-RECORDERS DK600 Series

for
- aquatic animals - terrestrial animals - birds -

The TRACKING-RECORDERs DK600 have been specially conceived for logging data from free-living animals.

In addition to the obvious demands of small size and weight the DK600-unit provides accurate and reliable readings.

The DK600 measures and stores several different parameters depending on the type of animal to be monitored, whether terrestrial, aquatic or volant.

Each sensor is calibrated individually and combined with a state-of-the-art temperature compensation.

- User-selectable interval (2 s 24 h)
- 2 Megabyte memory for 1million readings with 16 bit resolution
- No data loss if batteries fail
- GLS positioning system
- Delayed start- up to 24 hours from initiation
- Hydrodynamic shape
- Small dimensions


The TRACKING-RECORDERs have a 2MB memory to store up to one million readings with a resolution of up to 16 bit!

Because of the **non-volatile memory** the collected readings will remain in the memory, even if the battery fails. You may then replace the battery, download the logger and set it up for the application.

The housing of the TRACKING-RECORDER is fully waterproof and hydrodynamically-/aerodynamically-shaped to ensure that the animals are as comfortable as possible.

The **current consumption** is maintained **low** to allow **long logging periods**.

The logger has a very rugged design and has been used, for example, on penguins, turtles, seals and albatrosses.

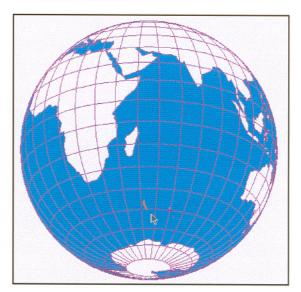


TRACKING-REKORDER

The TRACKING-RECORDERs are connected via the Interface I-16 to the RS 232 port of an IBM-compatible computer or notebook. Using the software DK200EA the user may set the interval between two readings according to his application. A delayed start may also be set to allow for delays in deployment.

Downloaded data may be converted into an ASCIIfile for further analysis with common spreadsheet programs such as Excel[®] or Lotus[®].

Optionally, an **analysis software** (MULTITRACE) is available to analyse directly geographic location, diving parameters etc.



TRACKING RECORDER DK602 and DK603

for aquatic and volant animals

The TRACKING RECORDERs DK602 and DK603 are very similar to each other. Measuring the same parameters they differ in shape and weight and have different ranges for depth / height and speed.





Specifications DK602 (for sea animals)

Specifications DK603 (for volant animals)

Dive depth

Range: 0....300 m (other ranges on request)

Resolution: 9 mm

Accuracy: $\pm 0.1\%$ of range

Speed

Range: 0...10 m/s (in water)

Resolution: 0.01 m/s

Accuracy: ± 0.15 m/s (depending on shape)

Temperature

Range: -20...+80°C (standard)

Resolution: 0.01 °C Accuracy: ± 0.2 °C

Light (GLS)

Light is measured with a very stable semiconductor

sensor.

Range: 0...120,000 lux.

Resolution: 4 lux

Swim heading

The swim heading is measured with a 3-dimensional compass which gives information about the direction in which the animal is swimming.

Max. Dimensions (LxWxH)

approx.100 x 56 x 21 mm,

hydrodynamically shaped, (see photo)

Weight:

approx 110g incl. housing and battery, weighs only 35g in water.

Swim heading (3D) or Flight height

Range: 0....3000 m (in air)

Resolution: 100 mm

Accuracy: $\pm 0.1\%$ of range

Speed

Range: 0...40 m/s (in air)

Resolution: 0.01 m/s Accuracy: ± 1 m/s

(depending on shape of animal)

Temperature

flight heading (3D)

Depth or height

Temperature

Speed

Light

Range: -20...+80°C (standard)

Resolution: 0.01 °C Accuracy: ± 0.2 °C

Light (GLS)

Light is measured with a very stable semiconductor

sensor.

Range: 0...120,000 lux.

Resolution: 4 lux

Flight heading

The sensor to monitor flight heading is the same 3dimensional compass which is used for the sea animals

Max. Dimensions (LxWxH)

approx.100 x 56 x 21 mm, aerodynamically shaped, (see photo)

Weight:

45g incl. housing and battery

The Analysis Software MULTITRACE (see next page) automatically calculates the route of the animal by means of time and light (geolocation) as well as depth, speed and direction (dead reckoning).

TRACKING RECORDER DK604

for terrestrial animals

The TRACKING RECORDER DK604 has been designed for monitoring the behaviour of terrestrial animals. The logger is fitted with 4 Sensors for:

Travel heading or
Pitch, roll angle
Temperature
Light (GLS)
Barometric pressure

Specifications DK604 (A+B)

Travel heading (model DK604A)

The travel heading is measured with a 3-dimensional compass.

Pitch, roll angle (model DK604B)

Instead of the compass, an inclination sensor may be fitted. This sensor measures the pitch and roll of the animal.

Temperature

	Resolution	Accuracy
-20+80°C	0.01 °C	± 0.2 °C

Light (GLS)

Light is measured with a very stable semi-conductor sensor.

Range:

0...120,000 lux.

Resolution:

4 lux

Baromteric pressure

The barometric pressure sensor is used to monitor the climbing activity of the animals (in mountainous terrain). If a stationary barometer logger (for example P-LOG120-B) is fixed at ground level, you may afterwards subtract the reference readings from the readings of the TRACKING RECORDER.

	Resolution	Accuracy
03000 m	100 mm	± 0.1 %FS

Max. Dimensions (LxWxH)

approx.100 x 56 x 21 mm

Weight:

45g-110g incl. housing and battery (depending on the animal to be monitored)



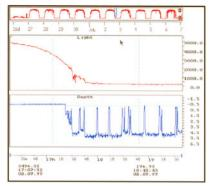
Driesen + Kern GmbH Am Hasselt 25 D- 24576 Bad Bramstedt

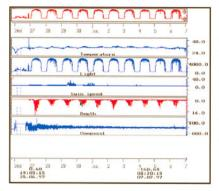
Tel.: +49 (0)4192 / 9814 Fax: +49 (0)4192 / 7321 e-mail: info@driesen-kern.de

MULTITRACE Analysis Program

MULTITRACE is a DOS-based Analysis Program which allows you to rapidly graph complete data files of the TRACKING RECORDERS.

Each channel may be scaled according to your demands and the software allows you to zoom any areas of interest.





You can quickly and easily enable / disable channels, define their ranges, customise their descriptions and alter the time axis to include the required readings.

Furthermore, you may display a map of the world containing the route of the animal. Again you may zoom into areas of interest and change colours according to your demands.

Zoomed area

