

# GlobCover 2009



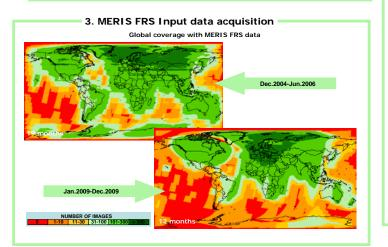
Arino, O. (1), Ramos, J. (2), Kalogirou, V. (3), Defourny, P. (4), Achard, F. (5)

(1) ESA-ESRIN, Via Galileo Galilei, 00044 Frascati, Italy
(2) Deimos Space LTU c/o ESA-ESRIN, Via Galileo Galilei, 00044 Frascati, Italy
(3) RSAC Ltd. c/o ESA-ESRIN, Via Galileo Galilei, 00044 Frascati, Italy
(4) Université Catholique de Louvain, Croix du Sud 2 bte 16, 1348 Louvain-la-Neuve, Belgium
(5) Joint Research Center (JRC), 21020 Ispra, Italy

### 1. Introduction - GlobCover in a nutshell

Global Land Products (land cover and composites) using ENVISAT MERIS data at 300m

- First implementation by the consortium of MEDIAS-FRANCE (2005-2008)
- Previous project concluded succesfully on October 2008 (see Arino et al. 2008).
- Provided the most detailed Global Land Cover Map for 2005-2006, available in 300 m.
- Provided the most detailed Global Land Cover map for 2005-2006, available in 300 m.
   Demonstrated a semi-automatic service for operational Global Land Cover maps creation
- Free-release policy to the users through Ionia server

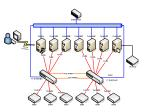


# © GlobCover v2.2 was a great success More than 8000 users have downloaded the product (based on IP tracking) Interest from a large and diverse user community (from science to publishing) Land cover is dynamically changing → update is needed

### 4. The GlobCover System

- Three components: (i) Software, (ii) Execution Environment, (iii) Hardware
- Received in ESRIN and set up in September 2009
- Produces 2 sets of products: Composites and Land Cover Map



















Spectral classification (ISODATA)


Temporal t charact. c

Spectroemporal

eference-based Post-classi labelling correct




# 5. Products & Current Status



- First results have been presented in the ESA Living Planet Symposium 2010 in Bergen (see Arino et al. 2010).
- Annual and bi-month MERIS composites have been produced and are available without charge.
   Current status: The new Global Land Cover map is

Current status: The new Global Land Cover makes
 expected.



# 6. Release Information

- Register to Ionia GlobCover
- Get free-access to the new Composite products
- \* 2009 MERIS composite products are available

http://www.esa.int/due/ionia/globcover

### 7. References

Arino, O., Bicheron, P., Achard, F., Latham, J., Witt, R., Weber, J.L., 2008. Globcover: the most detailed portrait of Earth. ESA Bulletin 136. ESA.

Arino, O., Kalogirou, V., Perez, J.R., 2009. The GlobCover Project. Terrestrial Observations of Our Planet, GTOS Biennal Report 2008/09, edited by Salvatori, V., FAO

Arino, O., Ramos, J., Kalogirou, V., Defourny, P., Achard, F., 2010. GlobCover 2009. ESA Living Planet Symposium 2010, 28th June -2nd July, Bergen, Norway