Marine habitat mapping: Estimation of wave exposure in Cabrera Archipelago National Park for identification of essential fish habitats

Diego Alvareza, Alberto Aparicioa, Lucía Rueda, Gabriel Moreyb, Oliver Navarrob, Josep Collb, Antoni Maria Graub, Salud Deuderoa, Olga Reñonesa



^aCentre Oceanogràfic de les Balears, Instituto Español de Ocenografía, Moll de Ponent s/n, 07015 Palma de Mallorca, Spain ^bDirecció General de Pesca. Govern de les Illes Balears. C/ Foners, 10, 07006 Palma de Mallorca, Spain.



Wind- induced exposure is one of the major forces shaping the geomorphology and biota in coastal areas. The effect of wave exposure on littoral biota is well known in marine environments (Ekebon et al., 2003; Burrows et al., 2008). Ballesteros and Zabala (1993) estimated that such effect decreases exponentially with depth, being more important in the first 20 meters of the water column. The aim of this work is to create wave exposure index maps of the Cabrera Archipelago National Park and to explore the effect of this variable on the size range distribution of dusky grouper (Epinephelus marginatus) being juveniles expected to use low exposure areas. This analysis has been carried out in the context of the project EPIMHAR (2007-2010), which focuses on the identification of essential habitat for this emblematic species in the Cabrera Archipelago (Balearic Islands, western Mediterranean sea).

MATERIAL AND METHODS

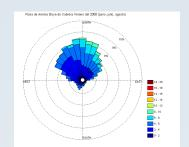
Wave exposure values in the Cabrera archipelago were estimated following the EXA (EXposure estimates for fragmented Archipelagos) methodology (Ekebon *et al.*, 2003). Wave power was calculated for points located 50 m equidistant on the coastline.


Two integration periods were chosen for the calculation of wave exposure: summer and autumn. Wind data (direction and intensity) from 2008, registered at the Cabrera mooring located north of Cabrera Archipelago, were provided by IMEDEA (CSIC-UIB, TMMOS http://www.imedea.uib-csic.es/tmoos/boyas/).

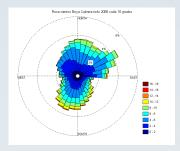
Underwater visual censuses conducted in July and October 2008 were used to estimate abundance indices and size structure of the dusky grouper population along 30 x 5 m transect. For each fish observed total length was estimated.

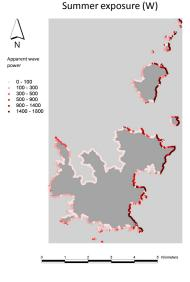
In order to analyze the effect of wave exposure data from 0 to 20 meters depth were selected at 21 study areas along the Park, which were grouped according to their exposure in 3 levels: low, medium and high. Distribution of the size structure was compared among these 3 levels and correlation analysis between mean depth of the transects and wave exposure values was conducted to test for possible interdependence between these 2 variables.

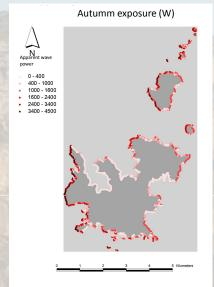
Fish length was grouped in size classes of 10 cm and their frequencies at the 3 different exposure levels were compared with a Kolmogorov-Smirnov test. Analysis of variance was used to test for differences among mean length and the 3 exposition levels.











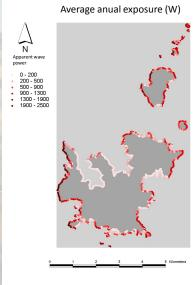
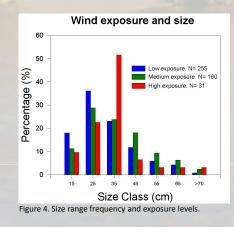


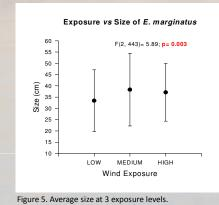
Figure 1. Wind direction and intensity in summer. Figure 2. Wind direction and intensity in autumn.

Figure 3. Average anual wind direction and intensity

RESULTS

- There are important spatial and seasonal differences in wave exposure driven by the local wind regimes, the location of Cabrera and the position of the islets within the archipelago.
- North winds were predominant during summer but North-East winds showed highest intensity (Figure 1). On the other hand, North-East winds prevailed in autumn being South-West winds the most intense (Figure 2). These regimes create areas of higher exposition values on the eastern side of the archipelago during summer and on the western side during autumn.





- Correlation coefficient between mean depth of the transect and average annual wave exposure was low (Pearson product moment correlation coefficient= 0.279) showing no association between these variables.
- Size distribution of dusky groupers ranged from 15 to 75 cm total length, representing a fraction of the population ranging from juveniles to adults.
- There are significant differences in the size range frequency of dusky groupers between areas of low and medium exposition (KS test, low versus medium: p< 0.05) and between areas of low and medium and high exposition (KS test, low versus medium+ high: p< 0.025) (Figure 4).
- No significant differences were found in the size range frequency of dusky groupers between areas of medium versus high exposition (KS test, medium versus high: p>0.10) and between areas of low versus high exposition (KS test, low versus high: p<0.10).
- There are significant differences in the average length of dusky groupers found in areas of different exposure levels (ANOVA p= 0.03) (Figure 5).

DISCUSSION

- The EXA methodology has proved to be a useful tool for the classification of shoreline exposure in the Cabrera Archipelago and the data generated can be used in future research to analyze the effect of wave exposure on other species of interest.
- These preliminary results show a significant effect of wave exposure on the size distribution range of the dusky grouper in the Cabrera Archipelago affecting mainly the juvenile section of the population, which are commonly found in areas of lower exposition.
- Future research should include smaller size classes , which could be more vulnerable to the effect of wave exposure.
- Other variables could be playing an important role when determining the distribution of size classes of dusky grouper in the region such as potential shelter areas on the substrate.

REFERENCES

Ballesteros, E., Zabala, M., 1993. El bentos: el marc físic. En: Història Natural de l'Arxipèlag de Cabrera. J.A. Alcover, E. Ballesteros., J.J Fornós (eds.), pàg: 663-685. Burrows, M. T., Harvey, R., Robb, L., 2008. Wave exposure indices from digital coastlines and the prediction of rocky shore community structure. Marine Ecology Progress Series 353, 1-12.

Ekebon, J., Lainhonen, P., Suominen, T., 2003. A GIS- based stepwise procedure for assessing physical exposure in fragmented archipelagos. Estuarine, Coastal and Shelf Science 57 (5-6), 887-898.

ACKNOWLEDGMENTS

The project EPIMHAR has been funded by the National Park's Network (Spanish Ministry of Environment, Maritime and Rural Affairs). Part of this work has been developed under the research programs funded by "Fons de Garantia Agrària i Pesquera de les Illes Balears (FOGAIBA)". We also want to acknowledge Spais de Natura Balear and personnel from the Cabrera Archipelago National Park for the facilities provided, and personnel from the Marine reserve of Mitjorn (Balearic Islands) for their help during the field campaigns.

Special thanks to Tomeu Orell Más and Jaume Gelabert Perelló (Marine rangers Marine Reserve of Migjorn) for their help with the field work.