



An autonomous, multi-disciplinary sea iceatmosphere-ocean observatory in the central Arctic

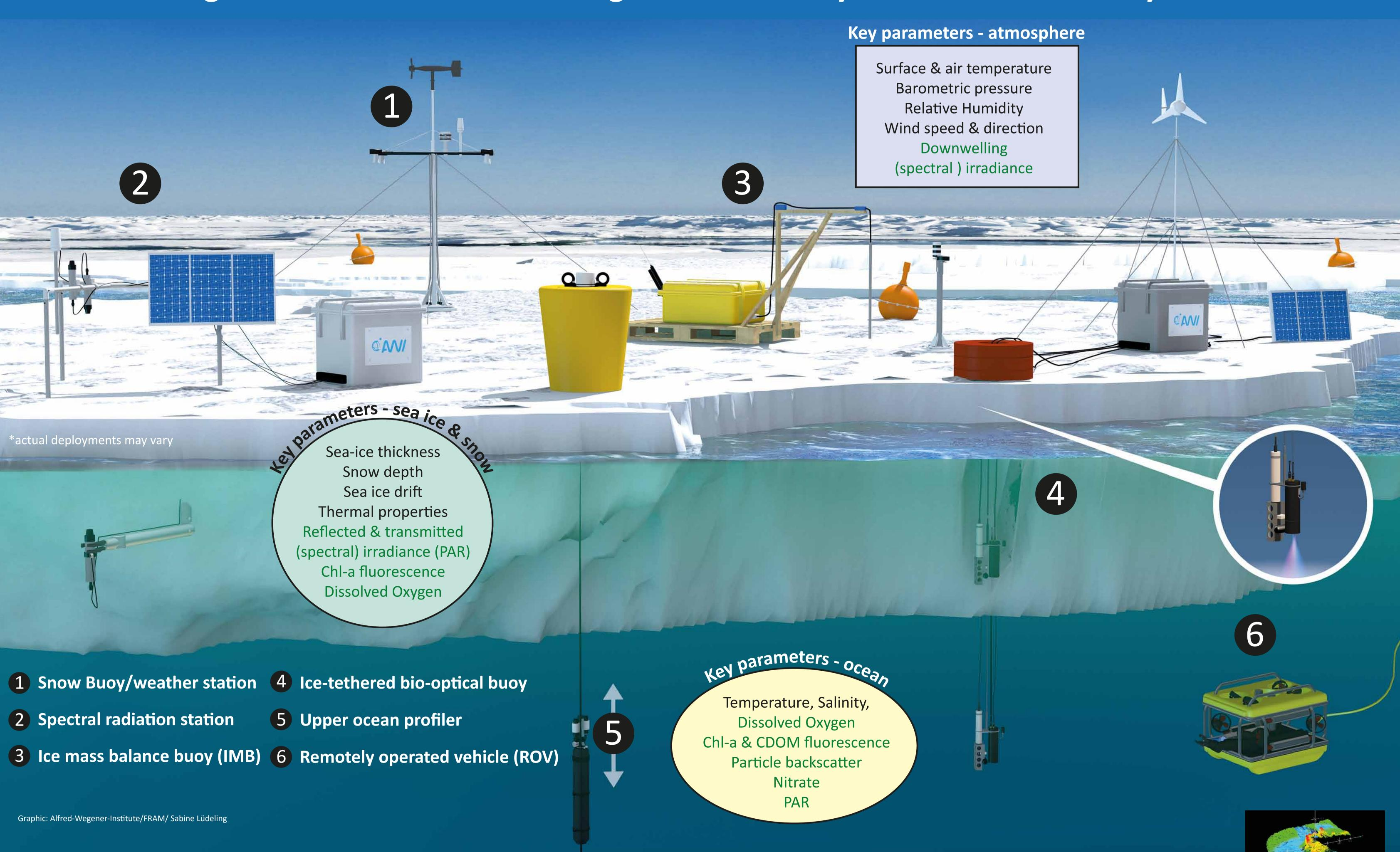
in the Weddell Sea

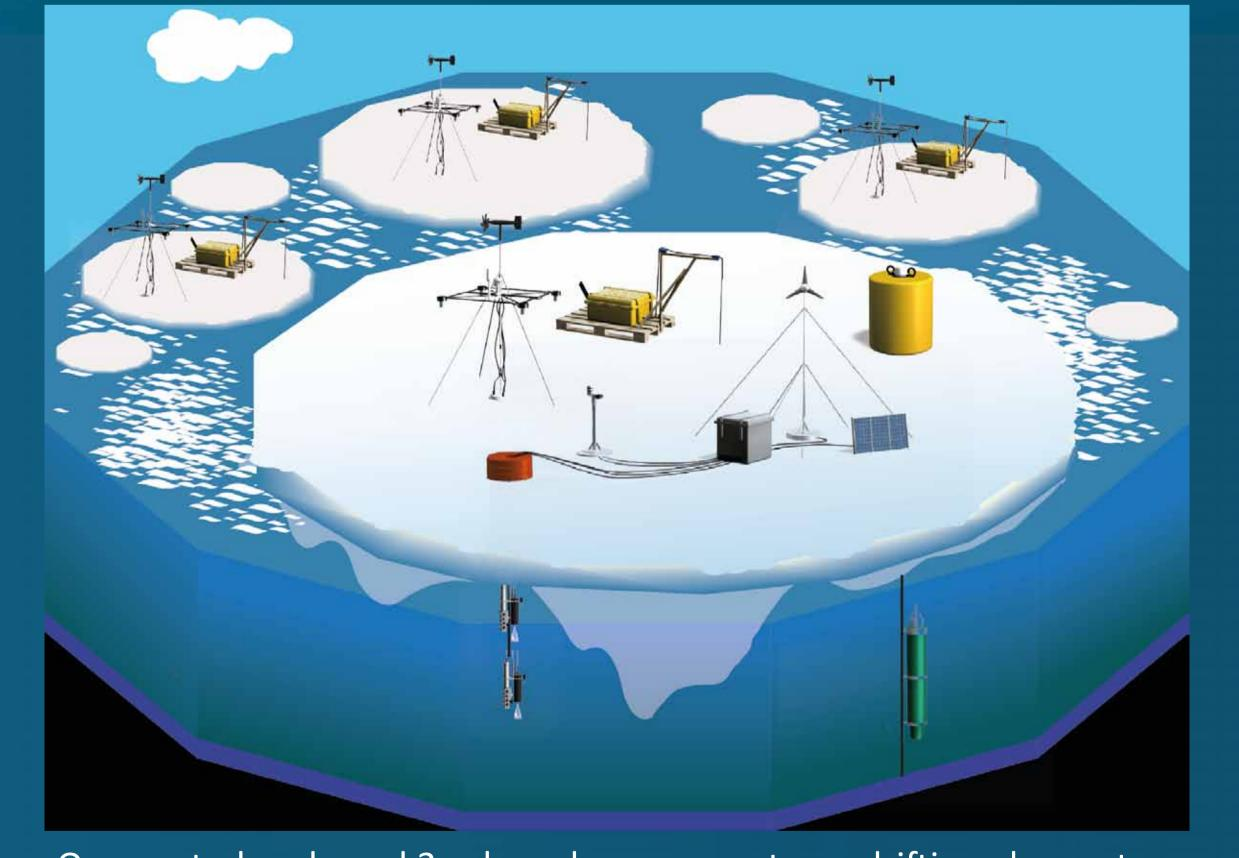
to overcome the Three main observational challenges in ice-covered oceans:

Spatial coverage: the challenge of scales

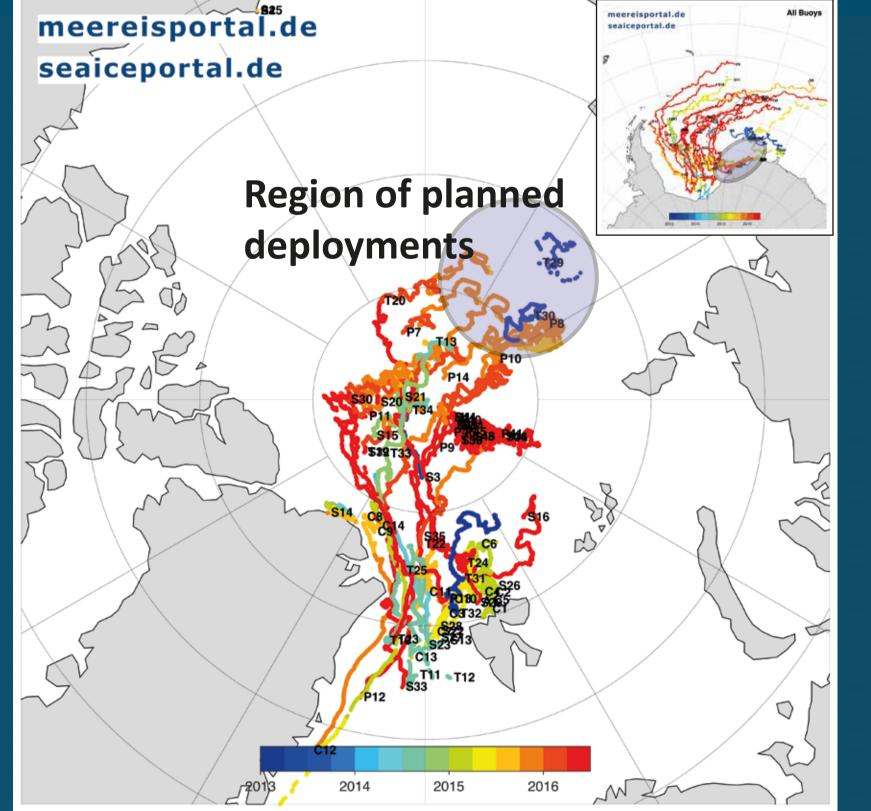
Temporal coverage: the challenge of seasonality

Interdisciplinarity: climate- & ecosystem interaction






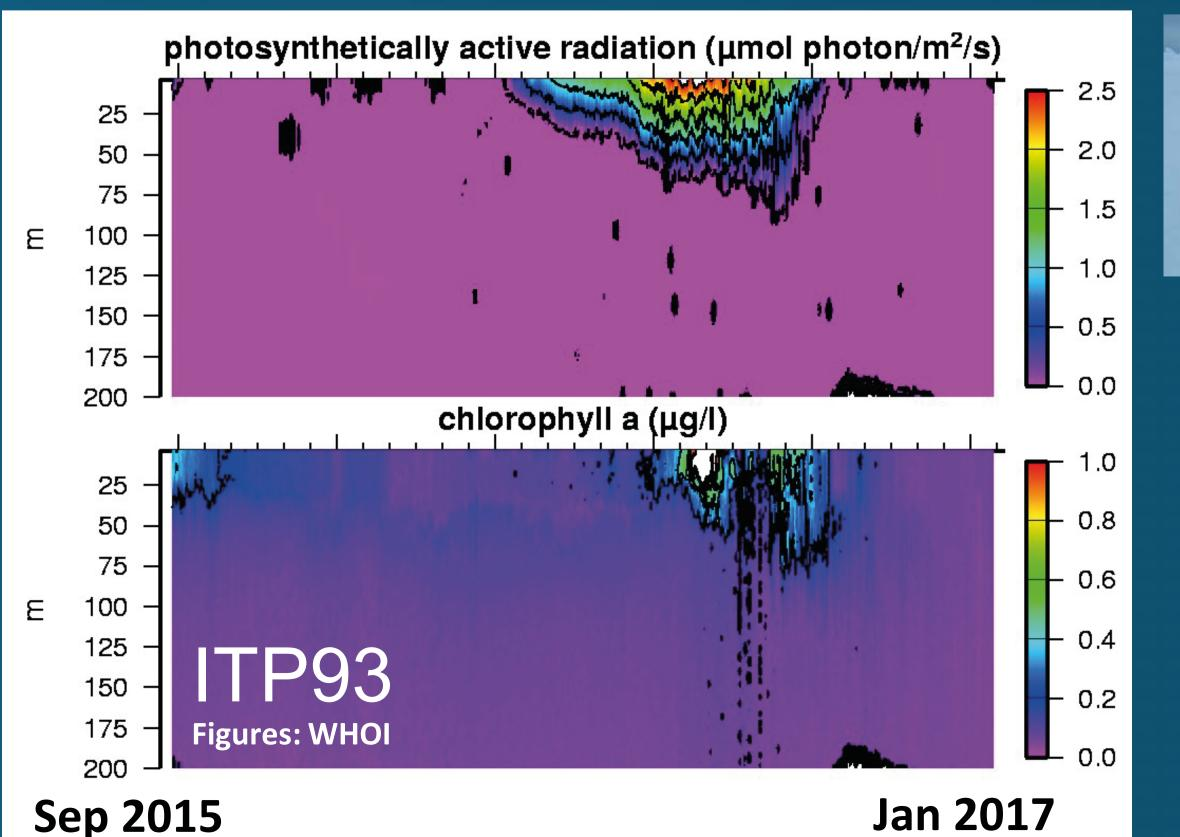
One central node and 3 sub-nodes represent one drifting observatory. Each year between 2017 and 2020, two such observatories will be deployed upstream the Transpolar Drift of the Arctic Ocean.



Central Arctic & Weddell Sea buoy deployments between 2013 and 2016, and region of planned deployments in 2017.



The remotely operated vehicle "BEAST" is equipped with similar sensors as the buoys, and used to characterize the spatial variability of key parameters on floe scale.



Arctic and Antarctic buoy data are available in near real time on http://data.seaiceportal.de. These buoys also contribute to the international buoy networks, as well as to the Global Telecommunication System (GTS). The data of all buoys are published and distributed through the online database PANGAEA.

