

Campaign report

July 2012

TIFAX 2012 Summer Campaign

Sea ice thickness measurements with Polar 5 from Station Nord and Svalbard



Author

Thomas Krumpen Alfred Wegener Institute Helmholtz Centre for

Helmholtz Centre for Polar and Marine Research Bremerhaven

Table of Content

1.0 Aims/objectives of TIFAX 2012	2
1.1 Name of participants	
1.2 Weather and ice information	
1.3 Flight operations	3
1.4 Flight hours	
2.0 Daily report	
2.1. July 14-18, 2012	
2.2. July 19, 2012	5
2.3. July 20, 2012	6
2.4. July 21, 2012	7
2.5. July 22-27, 2012	8

1.0 Aims/objectives of TIFAX 2012:

During the last decade, an increased advection of thick multi-year ice that originates from an area north of Greenland, out of the Arctic through Fram Strait was observed. A replacement of this old and thick sea ice by much thinner ice might precondition for rapid sea ice retreat in summer. Aim of the TIFAX campaign is to monitor ice conditions during summer in the main export pathway of the Arctic Ocean. The campaign complements the large scale spring sea ice surveys in April 2009 and 2011 (PAMARCMIP) and is a continuation of the TIFAX campaign in 2010 and 2011.

Expedition permit: C-12-7

Total number of flight hours: 32,8 h

1.1 Name of participants:

Name	Address	Contact
Sipko, Jon (chief	KBAL, Calgary,	+1 403 291 3300
pilot)	290 Mc Travish	
	Road, NE; Canada	
Peterson, Derek	KBAL, Calgary,	+1 403 291 3300
(co-pilot)	290 Mc Travish	
	Road, NE; Canada	
Cirtwill, Luke	KBAL, Calgary,	+1 403 291 3300
	290 Mc Travish	
	Road, NE; Canada	
Krumpen, Thomas	Busse Str. 24, 27570	+49 471 4831 1753
(campaign leader)	Bremerhaven, Germany	tkrumpen@awi.de
Kalmbach, Dirk	Busse Str. 24, 27570	+49 471 4831 2230
	Bremerhaven, Germany	dkalmbach@awi.de
Gräser,Jürgen	Telegrafenberg A43, 14473	+493312882111
	Potsdam, Germany	Juergen.Graeser@awi.de
Gehrmann, Martin	Am Alten Hafen 26, 27578	+49 471 4831 2165
	Bremerhaven, Germany	Martin.Gehrmann@awi.de
Riehmann-Campe,	Busse Str. 24, 27570	+49 471 4831 2140
Kathrin	Bremerhaven, Germany	Kathrin.Riemann-Campe@awi.de

1.2 Weather and ice information:

Weather and sea ice information were obtained via Iridium from MODIS imagery (RapidFire), SSMI-E scenes (University Bremen) and the weather service on board the Polarstern.

1.3 Flight operations

All Polar 5 survey flights across the Fram Strait and in the area north of Greenland were performed between July 19 and 21, 2012. Flights were made towards one or more predefined points of return and back. Start and end node, the point of return and track length were chosen according to

- 1. the operation area of other on-going campaigns,
- 2. available fuel capacity,
- 3. weather condition,
- 4. ice condition.

In total, 3 survey flights were made between July 14 and 27, 2012. The flight time amounts to roughly 32,8 hours (including ferry).



Campaign members of TIFAX 2012 (20/7/2012)

Joint experiment with MV Arctic Sunrise (19/7/2012)

1.4 Flight hours

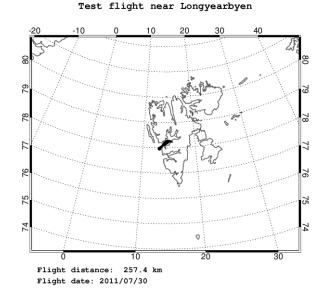
Date	Route	Туре	Air Time	T/O Time	Ldg Time
July 14/12	BGNO-ENSB	Ferry flight	2,20	08:31	10:41
July 18/12	BGNO-ENSB	Test flight	1,40	11:05	12:28
July 18/12	ENSB-BGNO	Ferry flight	2,50	15:08	17:39
July 19/12	BGNO-BGNO	Survey flight	4,30	09:41	14:00
July 20/12	BGNO-BGNO	Survey flight	5,00	09:29	14:27
July 21/12	BGNO-BGNO	Survey flight	5,20	10:38	15:53
July 24/12	BGNO-ENSB	Ferry flight	2,20	14:28	16:43
July 25/12	ENSB-ENTC	Ferry flight	3,00	06:33	09:31
July 25/12	ENTC-ENVA	Ferry flight	2,60	10:23	12:57
July 25/12	ENVA-EDWB	Ferry flight	3,40	14:07	18:10
July 26/12	EDWB-EDWB	Test flight	1,00	08:19	09:20

Survey flight hours including test flight	16,90
Ferry flight hours	15,9
Total	32,8

2.0 Daily report

2.1 July 14-18, 2012

The participants arrived in Longyearbyen on July 14 early morning. The Polar 5, coming from Station Nord, landed at 10:41 UTC same day. After finishing system integrations on July 18 in Longyearbyen one day later than planned, a flight was performed in the morning of July 18 near Longyearbyen to test mounted instruments and communication with the EM-Bird. After a successful test flight, the plane was loaded and prepared for ferry to Station Nord same day. On the way out to Station Nord sea ice information were provided to the MV Arctic Sunrise which had problems



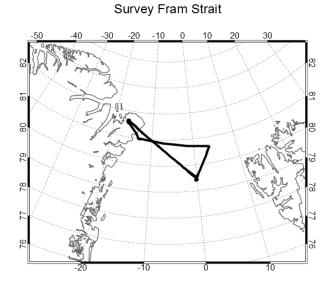
navigating in thick ice. On the way to the ship and further to Station Nord LIDAR and Laserscanner measurements were made in addition to standard meteorological data retrieval.

Flight information	Date	Air time	T/O Time	Ldg Time
Ferry Station Nord to Longyearbyen	14.07.2012	2,2	08:31	10:41
Testflight around Longyearbyen	18.07.2012	1,40	11:05	12:28
Ferry flight to Station Nord via FS Arctic Sunrise	18.07.2012	2,50	15:08	17:39

Track	Instruments	Details
Testflight near Longyearbyen	Test of all instruments	no comments
	LIDAR	no comments
Ferry to Station Nord from Longyearbyen	Laserscanner	no comments
Hom Longyearbyen	Basic meteorology, INS/GPS, AIMMS 20	no comments

2.2 July 19, 2012

First survey flight was performed east of Station Nord. Weather conditions were good with high visibility and temperatures above zero. Sea ice showed high melt pond coverage during the entire flight. On the way out, EM-Bird and Laserscanner measurements were made. East of 3° E low fog banks appeared making low level EM-Bird flights impossible. Therefore flight was interrupted at 3°E and course changed towards position of MV Arctic Sunrise for a joint experiment. On the way out to ship position no measurements were made. At ship position, fog banks



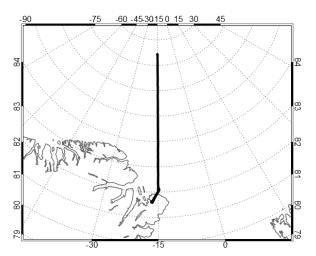
cleared and two EM-Bird transects were made over a floe next to MV Arctic Sunrise. The flight back to Station Nord was made at 10.000 ft while making LIDAR measurements.

Flight information		Date	Air time	T/O Time	Ldg Time
Flight across from Fram 80.5N and 3E and to po Sunrise	•	19.07.2012	4,30	09:41	14:00
Track	Instrument		Details		
	EM-Bird measure (4 Profiles)	ments	-	ation missing j ng instrument (
Way out to 80.5N, 3W from Station Nord	Photogrammetric System		Image inter	val 7 sec.	
	Basic meteorology, INS/GPS, AIMMS 20		no comments		
	Laserscanner		Laserscanne Bird transec	er covers the f	irst 4 EM-
Way to FS Arctic	EM-Bird measure near Arctic Sunr		Short profile	es only	
Sunrise	Photogrammetric	system	Image inter	val 7 sec.	
	Basic meteorology, INS/GPS, AIMMS 20		no comments		
	LIDAR		no commen	ots	
Way back to Station Nord	Photogrammetric	system	•	val reduced to v failure of the n Nord	
	Basic meteorolog	y, INS/GPS,	no commen	its	

2.3 July 20, 2012

Good weather conditions (high visibility, clear sky but heavy southern winds) on July 20, 2012 made a flight towards 87.2N, 15W possible. The track follows flight patterns of TIFAX 2010 and 2011 campaign. On the way out, EM-Bird and Laserscanner measurements were made. At 87.2N low level clouds and fog banks appeared such that flight was interrupted and returned to Station Nord at 10.000 ft. On the way back, drop sondes and

LIDAR measurements were made.



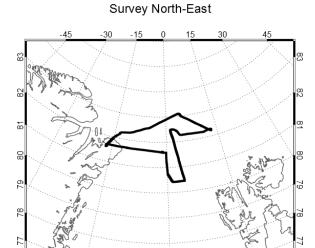
Survey North

Flight information	Date	Air time	T/O Time	Ldg Time
Flight from Station Nord towards 87.2N,	20.07.2012	5,00	09:29	14:27

Track	Instrument	Details
	EM-Bird measurements (5 Profiles)	GPS failures
Marray + + = 07.2N	Photogrammetric System	Image interval 7 sec.
Way out to 87.2N, 15W from Station Nord	Basic meteorology, INS/GPS, AIMMS 20	no comments
	Laserscanner	Laserscanner measurements parallel to EM-Bird measurements
	LIDAR	no comments
Way back to Station Nord	Photogrammetric system	Image interval reduced to 36sec. Temporarily failure of the system near Station Nord
	Drop sondes (14)	no comments
	Basic meteorology, INS/GPS, AIMMS 20	no comments

2.4 July 21, 2012

For July 21 a flight towards 84.5N, 30E was planned. However, low fog banks being the consequence of heavy winds and lead openings the day before were making Bird measurements impossible. Therefore course was changed on-flight towards 82N, 10E while making LIDAR measurements at 10.000 ft. A clear spot between 80.2N and 81.5N enabled a short EM-Bird survey. The flight was interrupted at 81.5N 0E and returned to Station Nord back at 10.000 ft.



Flight information	Date	Air time	T/O Time	Ldg Time
Flight from Station Nord towards 83N,				
10W. Return to 82N, 15E due to low level	21.07.2012	5,20	10:38	15:53
clouds and back to Station Nord				

Track	Instrument	Details
	LIDAR	no comments
Surveying flight for clear spots (way out)	Photogrammetric system	Image interval 24 sec.
clear spots (way out)	Basic meteorology, INS/GPS, AIMMS 20	no comments
	LIDAR	no comments
Clear spot between	Photogrammetric system	Image interval increased to 7 sec.
80.2N and 81.5N	Basic meteorology, INS/GPS, AIMMS 20	no comments
	LIDAR	no comments
Way back to Station	Photogrammetric system	Image interval reduced to 24sec.
Nord	Basic meteorology, INS/GPS, AIMMS 20	no comments

2.5 July 22-27, 2012

A change in wind direction brought fog to Station Nord making a continuation of survey flights impossible. Snow and rain fall until July 24 weakened the landing strip. Because the weather service did not forecast any significant change for the following days, the campaign was ended and the crew prepared for ferry back to Longyearbyen same day.

Back in Longyearbyen, Polar 5 was loaded and the crew returned to Bremerhaven via Tromsö and Trondheim early next morning (25. July, 2012). In Bremerhaven (morning of July 26) another short flight was made to account for a missing instrument calibration (box flight pattern for radiation sensor). The rest of the science crew is leaving Longyearbyen on July 27 (except Jürgen Gräser leaving July 28).

Flight information	Date	Air time	T/O Time	Ldg Time
Ferry from Station Nord to Longyearbyen	24.07.2012	2,20	14:28	16:43

Flight information	Date	Air time	T/O Time	Ldg Time
Ferry from Longyearbyen to Bremerhaven (Route ENSB-ENTC-ENVA-EDWB)	25.07.2012	3,00	06:33	09:31
		2,60	10:23	12:57
		3,40	14:07	18:10

Flight information	Date	Air time	T/O Time	Ldg Time
Test flight in Bremerhaven to calibrate radiation sensor (box flight pattern)	26.07.2012	1,00	08:19	09:20