SPECIAL ISSUE ARTICLE

Site selection for biogenic reef restoration in offshore environments: The Natura 2000 area Borkum Reef Ground as a case study for native oyster restoration

Bernadette Pogoda^{1,2} | Verena Merk¹ | Bérenger Colsoul¹ | Tanja Hausen¹ | Corina Peter¹ | Roland Pesch³ | Maike Kramer⁴ | Sandra Jaklin⁴ | Peter Holler⁵ | Alexander Bartholomä⁵ | Rune Michaelis² | Katrin Prinz⁶

¹Alfred Wegener Institute Helmholtz Centre for Polar and Marine Research, Bremerhaven, Germany

²Wadden Sea Station, Alfred Wegener Institute Helmholtz Centre for Polar and Marine Research, List/Sylt, Germany

³Institute for Applied Photogrammetry and Geoinformatics, Jade University of Applied Sciences, Oldenburg, Germany

⁴Bioconsult Schuchardt & Scholle GbR, Kiel, Germany

⁵Marine Research Department, Senckenberg am Meer, Wilhelmshaven, Germany

⁶Außenstelle Insel Vilm, Bundesamt für Naturschutz, Putbus, Germany

Correspondence

Bernadette Pogoda, Alfred-Wegener-Institut Helmholtz-Zentrum für Polar- und Meeresforschung, Am Handelshafen 12, 27570 Bremerhaven, Germany. Email: bernadette.pogoda@awi.de

Funding information

Federal Agency for Nature Conservation with funds from the Federal Ministry for the Environment, Nature Conservation and Nuclear Safety, Grant/Award Number: 3516892001

Abstract

- According to the EU Marine Strategy Framework Directive (2008/56/EC), marine protected areas (MPA) should contribute to a good environmental status of the Europeans seas. Measures maintaining or restoring a favourable conservation status of protected species and habitats are mandatory according to the EU Habitats Directive (92/43/EEC).
- Identification of suitable sites for ecological restoration measures within MPAs is a crucial step towards successful conservation and sustainable MPA management. In terms of species restoration, it is important to restore the respective species with the best possible environment for growth, survival, fitness, and successful recruitment.
- 3. This study provides a comprehensive list of site-selection criteria for ecological species restoration. Three general categories were chosen: (1) ecological history: evidence for the historical distribution; (2) feasibility of restoration: regulating framework and logistics; and (3) environmental conditions: quality of abiotic and biotic factors. A total of 16 site-selection criteria were identified and applied to biogenic reef restoration, namely for reefs of the native European oyster *Ostrea edulis*, in the German Bight.
- 4. The Natura 2000 area Borkum Reef Ground was identified as a suitable site for oyster restoration. It is one of three MPAs in the German Exclusive Economic Zone of the North Sea, which have been declared as Nature Conservation Areas according to national legislation. The conservation objectives include maintenance or, if necessary, restoration of the habitat type 'reefs'. As a reef-building species, the European oyster *O. edulis* is of particular importance for this habitat type in terms of nature conservation.

This is an open access article under the terms of the Creative Commons Attribution-NonCommercial-NoDerivs License, which permits use and distribution in any medium, provided the original work is properly cited, the use is non-commercial and no modifications or adaptations are made. © 2020 The Authors. Aquatic Conservation: Marine and Freshwater Ecosystems published by John Wiley & Sons Ltd

Aquatic Conserv: Mar Freshw Ecosyst. 2020;30:2163-2179.



 The step by step approach for site selection presented here is applicable for biogenic reef restoration elsewhere. The selected Natura 2000 area showcases the potential role and future perspective of European MPAs with regards to active conservation measures.

KEYWORDS

invertebrates, marine protected area, reef, restoration, special area of conservation, subtidal

1 | INTRODUCTION

Ocean ecosystems are confronted with multiple human-induced stressors and have experienced countless negative shifts over the last two centuries. With industrialized ocean-use and extreme extravagance in terms of resource use and waste production, pressures are still increasing. Pollution, habitat degradation, species losses, and climate change demonstrate the magnitude of ecological problems and are well documented in coastal and shelf seas (BfN, 2017; Wiltshire, 2017). Indicators to assess the environmental status of European seas, including the North Sea, are being developed, e.g. in the context of the Oslo Paris Commission (OSPAR, 1992) and the EU Marine Strategy Framework Directive (MSFD) (European Parliament, 2008). In many cases, the application of these indicators has revealed a poor environmental status (BLANO, 2018; OSPAR, 2017b).

Against the background of biodiversity loss, marine protected areas (MPAs) have been designated worldwide. According to decisions by the United Nations (UN, 2002) and the Convention on Biological Diversity (CBD, 1992), a representative network of MPAs shall be established, which shall be effectively and adequately managed, ecologically representative and well connected (CBD, 2018). For the North and Baltic Seas, the OSPAR and Helsinki (HELCOM) Commissions have decided jointly to establish an ecologically coherent network of well-managed MPAs (HELCOM & OSPAR, 2003a, 2003b). Furthermore, the MSFD requires spatial protection measures contributing to coherent and representative MPA networks (Art. 13(4) MSFD). Such spatial protection measures according to the MSFD include protected areas designated within the framework of the EU Habitats Directive (European Parliament, 1992) or Birds Directive (European Parliament, 2009), which are part of the Natura 2000 network of protected areas. It is an ongoing effort to identify suitable areas and to develop effective management plans (CBD, 2018; OSPAR, 2017a).

Following the provisions on protected areas and spatial protection measures under EU law (Habitats Directive [HD], Birds Directive, MSFD) and agreements on MPAs under OSPAR and HELCOM, measures need to be implemented in protected areas to maintain or, if necessary, restore the favourable conservation status of the conservation features (i.e. the species and habitats protected at the respective site according to its conservation objectives). According to the MSFD, the MPAs will thus contribute to the achievement of good environmental status (GES) of European seas. The measures necessary for the achievement of these goals can be described in management plans (Art. 6(1) HD, § 32(5) Federal Nature Conservation Act), as particularly recommended by OSPAR for the North Sea (HELCOM & OSPAR, 2003b; OSPAR, 2010).

The Natura 2000 area Borkum Reef Ground (BRG) is one of three MPAs in the German Exclusive Economic Zone (EEZ) of the North Sea, which have been declared as nature conservation areas (NCAs) according to national legislation. The conservation objectives of this site are defined in the protected area ordinance establishing the NCA (NSGBRgV, 2017). These include the maintenance or, if necessary, restoration of a favourable conservation status of the habitat type 'reefs' (EU code 1170) and the conservation of its characteristic species by maintaining or restoring (1) the ecological quality of the habitat structures along with their extent, (2) the natural distribution, abundance and population dynamics of the characteristic species, as well as natural community structures, and (3) the role for the dispersal and resettlement of benthic fauna in surrounding areas. The habitat type 1170 'reefs' includes both geogenic and biogenic reefs (Boedeker, Krause, & von Nordheim, 2006; European Commission DG Environment, 2013).

Management plans comprising the necessary measures to achieve the conservation objectives (§ 7(3) NSGBRgV) are currently under consultation. A draft management plan includes measures for biogenic reef restoration, explicitly the "restoration of the European oyster to the necessary extent" (BUND, 2018). The European oyster is a reef-building species with extensive historical occurrence in the area (Gercken & Schmidt, 2014; Pogoda, 2019) and is thus considered to be a species of particular importance, in terms of nature conservation, for reefs in BRG (BfN, 2017). It is classified as an ecological key player in the North Sea ecosystem providing a variety of ecosystem functions and services (zu Ermgassen et al., 2016). The species was widely distributed throughout European sublittoral coasts and offshore in deeper waters. Before it was severely hit by overfishing (Beck et al., 2011; Caspers, 1950; Neudecker, 1990; Roberts, 2007; Thurstan, Hawkins, Raby, & Roberts, 2013; Yonge, 1960) it formed dense oyster beds on the so-called offshore oyster grounds (Figure 1). Ostrea edulis beds may differ from the massive oyster formations of the intertidal (Crassostrea gigas, Crassostrea virginica), but by providing a biogenic hard bottom habitat on different soft sediment types and by supporting a zonation of benthic communities with many associated species (Kamermans et al., 2018; Smyth & Roberts, 2010), including concretions and encrustations, they represent a sublittoral biogenic reef type (EUNIS 2019). Respective restoration measures will

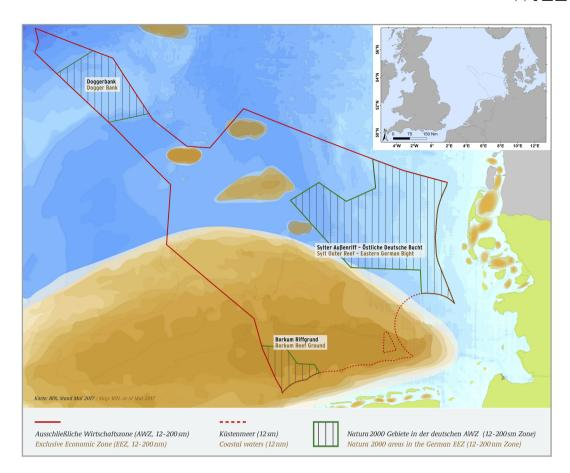


FIGURE 1 Map of the German Bight, showing the German Exclusive Economic Zone (EEZ), the Natura 2000 areas of the EEZ and the historical distribution of *Ostrea edulis* (orange) based on historical fishing records and publications between 1883 and 1968, see Gercken and Schmidt (2014)

increase biodiversity and will contribute to improve the degree of conservation at the site (BfN, 2017).

Progressing from the identification and establishment of MPAs to implemented and effective conservation measures is a challenging and crucial step towards effective conservation and (sustainable) MPA management (according to the ecosystem approach, Art 1(3) MSFD). The identification of suitable sites for specific measures within the MPAs is of fundamental importance. In terms of species restoration, it will provide the respective species with the best possible environment for growth, survival, and successful recruitment.

This study describes the identification of suitable sites for biogenic reef restoration, namely reefs of the native European oyster *O. edulis*, in the German Bight. We considered historical distribution, abiotic and biotic factors, marine spatial planning, and logistical challenges for successful native oyster restoration against the background of marine nature conservation measures. This study provides a comprehensive list of site-selection criteria, especially for sublittoral oyster reef restoration, and analyses the Natura 2000 area BRG as a site-selection case study. As a result, this study offers a systematic site-selection approach for further application in ecological restoration and highlights the potential role of MPAs. If successful, restored native oyster beds will become selfseeding in the long term, and may even generate further oyster beds, facilitating a revival of this species in other suitable North Sea ecoregions.

2 | MATERIAL & METHODS

Site selection starts with the definition of appropriate site-selection criteria. It depends on the individual requirements of the target species and for ecological restoration, its ultimate goal is to identify sites where restoration measures are most likely to succeed (Ashton & Brown, 2009; Elsäßer, Fariñas-Franco, Wilson, Kregting, & Roberts, 2013; McDonald, Gann, Jonson, & Dixon, 2016; Westby, Geselbracht, & Pogoda, 2019). For restoration and reinstallation measures, three general site-selection categories are of relevance (Ashton & Brown, 2009; Gillies, Creighton, & McLeod, 2015; Laing, Walker, & Areal, 2005; McDonald et al., 2016; Shelmerdine & Leslie, 2009; Smaal, Kamermans, van der Have, Engelsma, & Sas, 2015) and have been addressed in this study.

- 1. Ecological history: evidence for the historical distribution
- 2. Feasibility of restoration: regulating framework and logistics
- 3. Environmental conditions: quality of abiotic and biotic factors

2.1 | Ecological history

Data on the historical distribution of *O. edulis* in the German North Sea was obtained from an in-depth study of literature and historical fisheries records provided by the feasibility study (Gercken & Schmidt, 2014). Twelve references were considered to support the historical distribution of the European oyster, five of which were used to produce the geographical maps. These maps document the former oyster grounds in the German North Sea and serve as templates for this study. Further entries for *O. edulis* are documented in Olsen's (1883) Piscatorial Atlas of the North Sea. Fishermen's accounts indicated abundant oyster beds within the BRG. This oyster ground was only discovered in the mid-19th century and was overfished shortly after, so that no accurate distribution data other than the Piscatorial Atlas and notes of the area in several fishery reports are available (Gercken & Schmidt, 2014).

Additionally, a literature search was conducted in February 2019 to gain possible up-to-date information on the historical distribution of *O. edulis* published after 2014. The keywords *Ostrea edulis*, European flat oyster, native oyster, (historical) distribution, and (German) North Sea were used in the bibliographic search engines Web of Science and Google Scholar. However, no recent literature was found to be incorporated into the existing distribution maps.

→ Preselection: Selecting a location within the historically documented distribution of the native oyster corresponds to the procedure for reintroduction measures defined by the International Union for Conservation of Nature and by the Standards of the Society for Ecological Restoration as the intended release of an organism in its original range from which it has disappeared (Gann et al., 2019; IUCN/SSC, 2013; McDonald et al., 2016).

2.2 | Feasibility of restoration

Successful restoration requires absence of impacts from contraindicated uses. Furthermore, a number of logistical criteria influence the implementation of an active restoration measure, by either enabling or facilitating, or by preventing, impeding, or complicating the practical restoration work (McDonald et al., 2016). Different user groups with claims and contra-indicative activities will incapacitate certain areas for biogenic reef restoration. Accordingly, those user groups and their spatial demand were identified via marine spatial planning tools of the Federal Maritime and Hydrographic Agency (BSH) using CONTIS maps and GeoSeaPortal, as well as a literature search. In the light of these uses, existing regulation frameworks were included in relevant site-selection criteria, considering marine spatial planning and the protection status of MPAs, in particular in terms of existing and planned measures, addressing relevant contra-indicated uses. While water depth is not an issue for the oyster within its natural distribution, it is of logistical significance as a site selection criterion. Pilot restoration projects of smaller scale with high monitoring demands will be implemented and surveyed by diving operations. As underwater working time is limited by water depth, it is advisable to select sites of moderate depths (\leq 30 m), although European oysters have historically occurred in water depths of up to 50 m or more (Pogoda, 2019).

 \rightarrow Preselection: The Natura 2000 site BRG is located well within the historical distribution of the target species and, as an MPA, provides certain legal pre-conditions to reduce impacts from uses, such as fishery exclusion zones. Accordingly, it is identified as a suitable target site for ecological restoration of the native European oyster.

2.3 | Data on environmental conditions

Following the preselection, data on abiotic and biotic factors were collected and analysed for the Natura 2000 site BRG.

2.3.1 | Full coverage data

Data on water depth, temperature, salinity, current velocity, and chlorophyll concentration were extracted from the BSH circulation model for the German Bight (BSHcmod), provided by the BSH (Dick, Kleine, Müller-Navarra, Klein, & Komo, 2001). Data on substrate guality were collected via assessment of sediment distribution and of habitat types. The sediment distribution map was created on the basis of hydroacoustic surveys. Full coverage sidescan sonar surveys were carried out between August 2012 and June 2014 using the research vessels RV Senckenberg and RV Heincke (AWI, 2017) (Table 1). The Benthos SIS-1624 sidescan sonar (Teledyne Benthos Inc.) was operated with a simultaneously emitted high-frequency chirp signal of 370-390 kHz and a low-frequency chirp signal of 110-130 kHz. The low-frequency beam size was 0.5° (horizontal) and 55° (vertical), whereas the high-frequency beam size was 0.5° (horizontal) and 35° (vertical). High-frequency data were used for seafloor classification. A range of 150 m was selected. Sidescan sonar data were collected with a line-spacing of 250 m at a vessel speed of 5 knots and a tow depth of ca. 10-15 m below the sea surface. Vessels were positioned by D-GPS, whereas tow-fish positions were defined by means of layback corrections. Areas of special interest (e.g. stony deposits) were resurveyed using a smaller range of 75 m at a vessel speed of 5 knots and a line spacing of 125 m. The along-track resolution of these data was 0.25 m. The hydroacoustic data were ground-truthed during the surveys in the form of sediment samples using a Shipek grab and underwater-video transects using a Kongsberg Simrad OE 1366 camera system. Grain size analyses of the grab samples were carried out by sieving (>2 mm), the settling-tube technique (2 mm-0.063 mm), and Micromeritics SediGraph III (<0.063 mm). For data acquisition and post processing, the software package Sonarwiz[™] Vers. 6.05 (Chesapeake Technology) was used. The processing steps included bottom tracking, slant range correction, layback correction, and empirical gain normalization. The pixel resolution of the resulting mosaics was 1 m for the whole BRG area and 0.25 m for areas characterized by stony deposits. The sidescan sonar backscatter data were displayed as a grey scale comprising 256 values, where 0 is assigned to black,

TABLE 1 Research cruises in Borkum Reef Ground for underwater video recording, dredge and grab sampling, sidescan sonar, and multibeam data collection

Year	Cruise name	Ship name	Number of transects	Source
2002	NAN BRGSK SK	Dr. Nansen	18	BfN
2012	P495 1212	Damkerort	10	BioConsult
2012	Senckenberg 34/2012	Senckenberg	20	SaM
2012	HE389	Heincke	5	SaM
2012	Senckenberg 45/2012	Senckenberg	20	SaM
2012	HE385	Heincke	8	AWI
2013	Senckenberg 05/2013	Senckenberg	24	SaM
2013	Senckenberg 36/2013	Senckenberg	27	SaM
2013	Senckenberg 40/2013	Senckenberg	14	SaM
2013	Senckenberg 45/2013	Senckenberg	7	SaM
2014	Senckenberg 02/2014	Senckenberg	7	SaM
2014	Senckenberg 05/2014	Senckenberg	8	SaM
2014	Senckenberg 22/2014	Senckenberg	23	SaM
2015	GR03	Grinna	6	AWI
2015	UT03	Uthörn	1	AWI
2017	P617 MZB 0617 BRG	Damkerort	19	BioConsult
2019	HE529	Heincke	3	AWI

Abbreviations: AWI, Alfred Wegener Institute Helmholtz Centre for Polar and Marine Research; BfN, Federal Agency for Nature Conservation; BioConsult, BioConsult Schuchardt & Scholle; SaM, Senckenberg Research Institute.

corresponding to strong backscattering, and 255 to white, corresponding to low backscattering. The interpretation of the backscatter mosaics generally followed the 'Guideline for Seafloor Mapping in German Waters' (BSH, 2016).

Full coverage data on soft bottom types were made available by the Federal Agency for Nature Conservation (BfN). Biotopes are here defined as potential occurrences of defined soft bottom communities commonly known in the German EEZ of the North Sea. Communities were identified by aggregating species specific abundance data using fuzzy clustering methods. The site-specific data on the derived communities were intersected with full coverage data on bathymetry, slope, sediment types, grain size fractions, and other sedimentological variables. Random forests (Breiman, 2001) were then applied to model the occurrence of both communities within the entire BRG.

Selected sites were bathymetrically and optically re-surveyed in April 2019 with RV Heincke. Bathymetric data were acquired with a hull-mounted multibeam echosounder (MBES) Kongsberg EM710 (Kongsberg, Norway) operating with frequencies between 70 and 100 kHz. The length of the individual transect lines was 1–1.5 nm and the distance between the transect lines was set to 120 m. The vessel speed was 5 knots. Raw data were post processed with regard to the cleaning of outliers using Hypack2019. The data were further corrected for tidal effects using gauge data from the research platform FINO1 (position: N 54°00′53.5″ and E 6°35′15.5″). The resulting resolution of the map was 1 m. Optical data were obtained using an underwater camera system consisting of a HD-camera (CT3009, C-Tecnics, Aberdeen, UK) and a GoPro camera (HERO 3+ black edition, GoPro, Inc., San Mateo, CA, USA). The camera system was deployed from the ship while drifting (maximum speed 1 knot) over the study sites.

2.3.2 | Benthic biological measurement data

Benthic biological data from video, dredge, and van Veen grab observations were collected and analysed. A total of 60 digital underwater videos of the seafloor served as the primary data source for the present study. Video files and protocols were provided by the BfN, the Alfred Wegener Institute Helmholtz Centre for Polar and Marine Research, Section Functional Ecology, and BioConsult Schuchardt & Scholle GbR. All underwater videos were recorded for the purpose of monitoring substrate quality, reefs, and associated organisms during research cruises in 2002, 2012, 2015, and 2017 (Table 1). Video length varied between 5 and 60 minutes. Meta information about the video recordings, such as geographical coordinates and local water depth as recorded by a GPS and ship lead was also analysed.

The videos were recorded in assigned areas to host biotopes protected under §30 of the Federal Environmental Law - 'reefs' (also protected under the HD) and 'species rich gravel, coarse sand. and shell gravel areas' (Figure 3b) - and at stations assisting in the national biotope mapping, coordinated by the Federal Agency for Nature Conservation (Pesch et al., 2016). Towed underwater video systems of Mariscope Meerestechnik or similar systems were used, consisting of a steel camera carriage, a digital underwater video camera with integrated laser pointers and two spotlights for illumination, a cable drum with trailing cable including power and data connection, and a control unit with computer and monitor. The camera was equipped with four front-laser pointers for size estimation, arranged around the camera lens and connected to the control unit via the trailing cable. When recording, the ship typically sailed at 0.5-1.0 knots above ground or drifted on the prevailing current. The camera sled was lowered to the seabed and dragged along by a cable near the seabed. Current ship position (GPS coordinates) and water depth (per ship lead) were recorded for georeferencing. Potential predators were documented via UW-video (Figure 6).

Further data on epibenthic organisms were available from 10 trawl transects performed in 2012 as part of national monitoring and mapping activities. Epibenthos was sampled with a 2-m beam trawl (codend 1-cm mesh size) towed for 5–10 minutes at 1–3 knots. The epibenthos was sorted and species identified. The individual number

2168 WILEY-

and the fresh weight of each species was documented and standard-ized to 1 $\ensuremath{\mathsf{m}}^2$ before analysis.

Data on the benthic infauna were available for a total of 152 benthos stations sampled in 2012 and 2017. Van Veen grab samples (area: 0.1 m², weight: 90 kg) were taken for infauna assessment. Samples were sieved (mesh size: 1,000 μ m), and stored in buffered 4% formalin-seawater solution for further processing. In the laboratory all organisms of the benthic macro-infauna were extracted and determined to the lowest taxonomic level possible. All infauna species were recorded with regard to abundance (Ind/m²) and biomass (fresh weight (FW) g/m²). To describe the benthic infauna of potential oyster restoration sites, data on species abundances and presence were selected from grab stations within a 2-km radius. Correspondingly, species information on seven grab stations were available for site BRG-KGS-V2, three for site BRG-KGS-V-3, three for site BRG-KGS-V4-2, and two for site BRG-SF-V2 (Figures 2 and 3).

Furthermore, a thorough literature search was conducted in March 2019 to gain information on the biological requirements of the target species, on site-selection criteria for ecological restoration in general and more specifically, for oyster restoration. The keywords oyster, restoration, site selection, ecological restoration, and *Ostrea edulis* were used in various combinations in the bibliographic search engines Web of Science and Google Scholar. The resulting literature was further considered for the identification of valid site-selection criteria.

3 | RESULTS

A comprehensive list of relevant site-selection criteria for ecological restoration of the native European oyster in the German Bight is presented in Table 2. This takes into account the regulating framework for MPAs and for conservation measures, marine spatial planning in the EEZ, and the results of the literature search and data collection. In the next step, oyster-restoration sites were then identified upon the evaluation of all criteria.

3.1 | Ecological history

In the German Bight, the historical distribution of *O. edulis* is documented for tidal channels of the North and East Frisian Wadden Sea, for the Helgoland Oyster Bed, and also for the North Sea Oyster Ground in deeper offshore waters (Figure 1) (Berghahn & Ruth, 2005; Gercken & Schmidt, 2014; Pogoda, 2019).

 \rightarrow Site selection: The Natura 2000 area BRG is located within the historical offshore oyster grounds and meets the criterion: former presence of *O. edulis* and *O. edulis* beds for ecological restoration.

3.2 | Feasibility of restoration

The North Sea is intensively used by a variety of different user groups, e.g. fishing, shipping, wind energy production, oil and gas exploration and exploitation, and sand and gravel extraction, and is accordingly a highly stressed area (BfN, 2017; BLANO, 2018; OSPAR, 2017b; Pogoda, 2019). In contrast, reintroduction sites should be free from any contraindicated uses, such as fishing, sand and gravel extraction, oil and gas exploitation, and underwater cables (existing or planned). For pilot restoration projects with high monitoring demands, it is advisable to select sites outside shipping lanes with high traffic density. Minimized utilization pressure in the selected area will facilitate the logistical implementation and will increase the long-term success of the reintroduction measure(s).

Against the background of logistical feasibility and long-term success, a catalogue of existing relevant uses was compiled for the Natura 2000 area BRG. It includes fishing pressure, sand and gravel extraction, submarine cables, and other contraindicated uses, e.g. oil and gas extraction, shipping lanes, and priority areas for shipping (Table 2). Data on the existing relevant uses are summarized in Figure 2. At present, bottom trawling is permitted throughout the German EEZ, including the Natura 2000 areas. In a flatfish conservation area, established in 1989 and covering most of the BRG area, beam-trawl fisheries are regulated to some degree, but not totally excluded. Recently, Germany together with other European fishing nations has recommended fisheries regulation to the European Commission according to Art. 11 of the European Common Fisheries Policy (European Parliament, 2013). These Joint Recommendations intend exclusion of all mobile bottom-contacting fishing-gear in parts of the Natura 2000 areas: BRG, Sylt Outer Reef, and Doggerbank (BMU, 2019). This would substantially reduce impacts from fisheries on the seafloor. Shipping lanes dominate the southern part of BRG. Underwater cables cross BRG to connect the offshore wind farms in the north and are monitored on a regular basis. For some existing cables and all planned and/or currently approved cables, after-use reconstruction is a statutory condition (BSH, 2017a). Licences for sand and gravel extraction are currently not contracted in BRG.

Ostrea edulis occurs at depths of up to 50 m. Depth is, however, considered as a logistical site-selection criterion, since scientific diving operations are an important monitoring tool particularly for pilot restoration sites, but also for assessment of the effectiveness of restoration measures in MPA management. Water depths in BRG range from 18 to 33 m.

→ Site selection: BRG is a marine Natura 2000 area, an OSPAR MPA, and an NCA according to national legislation. It is subject to general legal protection according to European law (particularly HD) and respective national legislation, including requirements for impact assessment. A management plan for the site has not been established yet, but is under consultation. The BRG area meets the criterion: MPA with a certain degree of protection.

→ Site selection: Exclusion of mobile bottom-contacting fishing gear is planned for a large part of BRG. The respective exclusion zone will meet the criterion: absence of mobile bottom-contacting fishing-gear.

 \rightarrow Site selection: Large areas of BRG are free of cables (Figure 2a) and meet the criterion: absence of underwater cables.

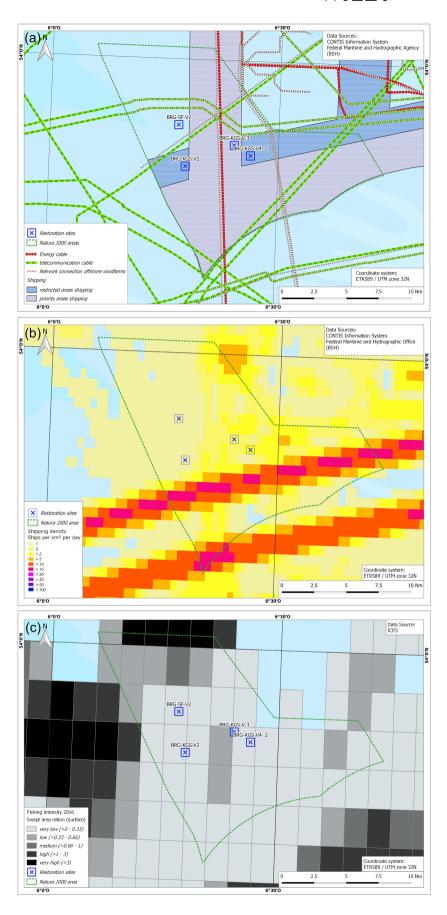


FIGURE 2 Anthropogenic stressors in the Natura 2000 area Borkum Reef Ground and location of selected restoration sites. (a) Energy cables (red), telecommunication cables (green), network connections for offshore windfarms (red dots), priority areas for shipping (blue and light blue) (CONTIS Information System, Federal Maritime and Hydrographic Agency [BSH]). (b) Shipping intensity in 2017 (CONTIS Information System). (c) Fishing intensity of bottom contacting fishing gear in 2016: beam trawl, dredge, otter trawl, seines (ICES, 2016)

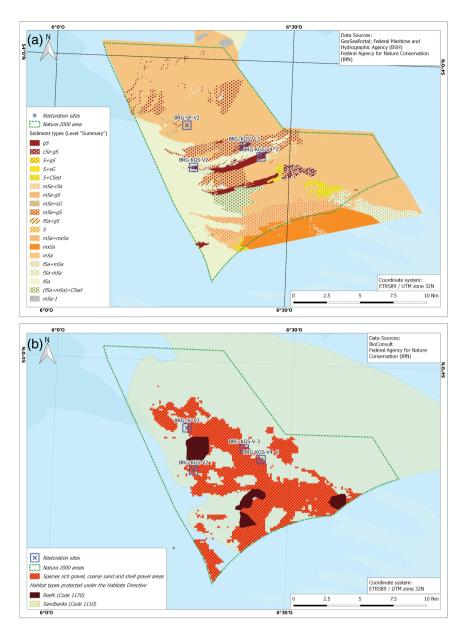


FIGURE 3 Sediment conditions (a) and habitat structures (b) in the Natura 2000 area Borkum Reef Ground; sediment types (a) refer to a classification system of the Guideline for Seafloor Mapping in German Marine Waters (BSH, 2016): gS (gravelly sand), cSa (coarse sands), S (sand), CSed (coarse sediments), mSa (medium Sand), sG (sandy Gravel), fSa (fine sand), mxSa (Mixed Sand), -1 (not defined); - means that it is not possible to differentiate further between the sediment types in the backscatter mosaic, + means that the area shows a small-scale, heterogeneous texture with respect to the named sediment types (BSH, 2016)

 \rightarrow Site selection: BRG meets the criterion: absence of sand and gravel extraction (Figure 2a).

 \rightarrow Site selection: Shipping lanes and priority areas interfere with intensive monitoring demands of pilot studies. Hence, these areas will not be considered for a pilot reef site, but may be appropriate for large-scale biogenic reef restoration as soon as practical implementation has been successfully tested and established.

 \rightarrow Site selection: Water depths within BRG range between 18 and 33 m and meet the criterion: depth allowing scientific diving operations for the monitoring of pilot reefs.

3.3 | Environmental conditions

Environmental data in the Natura 2000 site BRG are shown in Table 3. Water temperature controls the life cycle of oysters. In

spring, food intake and growth of O. edulis start at temperatures above 7°C (Ashton & Brown, 2009; Kamermans et al., 2018), which applies for ca. 8 months/year (Table 3), with maximum growth rates between 16 and 18°C (Laing et al., 2005). Temperature and salinity are always within the tolerance range defined O. edulis. In water depths ≤20 m, the required temperature for reproduction (onset of spawning at approx. 15°C, see (Colsoul et al., n.d.; Gercken & Schmidt, 2014) is reached earlier in the year compared to water depths ≥20 m. Hydrodynamic processes influence larval transport, food availability and food intake. Excessively high current velocities result in mechanical stress such that oysters invest more energy in shell growth to protect themselves or are no longer able to filter food out of the water column. Previous studies have shown that the filtration rate of oysters rises to a maximum with increasing current velocity (Ashton & Brown, 2009; Walne, 1979) but results in low growth rates at a daily maximum tidal current of 0.45 m/s

TABLE 2Relevant site-selection criteria for the ecologicalrestoration of biogenic reefs, namely of the native European oyster inthe North Sea

Site-selection category	Site-selection criteria		
1. Ecological history	1. Former presence of <i>Ostrea edulis</i> and <i>O. edulis</i> beds		
2. Feasibility of restoration	2. Marine protected area (NCA, Natura 2000)		
	3. Absence of bottom-contacting fishery		
	4. Absence of sand and gravel extraction		
	5. Absence of submarine cable areas		
	6. Absence of other contraindicated uses		
	7. Depth		
3. Environmental conditions (abiotic)	8. Temperature		
	9. Salinity		
	10. Current velocity		
	11. Oxygen concentration		
	12. Substrate quality (sediment type/dynamics)		
3. Environmental conditions (biotic)	13. Food availability (chlorophyll concentration)		
	14. Predation		
	15. Competition		
	16. Disease		

Note: Criteria are assigned to three categories: 1) Ecological history, 2) Feasibility of restoration, 3) Environmental conditions. Abbreviation: NCA, nature conservation area.

(Pogoda, Buck, & Hagen, 2011). Extremely low currents allow elevated siltation rates, which limit filtration efficiency of food particles. Current velocities of 0.05–0.1 m/s are necessary to avoid

sedimentation and sediment accumulation (Ashton & Brown, 2009). Current velocity in BRG ranges between 0.27-0.31 m/s, high enough to avoid sedimentation and low enough to ensure good food availability. Currents in the German Bight predominate in easterly and northerly directions (BSH, 2017b). Substrate quality is defined by sediment composition and sediment dynamics. Nineteen different sediment types were identified for BRG (Figure 3a). European oysters settle on various soil substrates, such as stones, gravel, and coarse or medium sand (Figure 6) (Airoldi & Beck, 2007; Colsoul et al., 2020; Laing et al., 2005). Sediment dynamics includes the formation of sand waves and ripples resulting from bed shear stress. Influenced by currents and waves, sand waves can move over the seabed of the German Bight, eventually covering benthic sessile organisms (Kamermans et al., 2018). In deeper waters, waves tend not to reach down to the seabed and therefore their influence decreases with depth. Modelled data of the southern North Sea calculate maximum bed shear stress in BRG of 0.4 N/m², which is within the tolerance range of $<0.6 \text{ N/m}^2$ for oyster restoration (Kamermans et al., 2018). Water turbidity at the site also depends on the grain size of the predominant sediments and influences oyster growth and health (Soletchnik, Ropert, Mazurié, Gildas Fleury, & Le Coz, 2007).

 \rightarrow Site selection: Abiotic environmental conditions in the Natura 2000 area BRG are within the ecological tolerance range of *O. edulis* and meet the criteria: temperature, salinity, oxygen concentration, and current velocity.

 \rightarrow Site selection: Maximum bed shear stress in BRG is 0.4 N/m² and areas with larger grain sizes (medium sand, coarse sand, gravelly sand, sandy gravel, gravel, and shell gravel areas) within BRG are identified as suitable for the construction of a pilot reef and for the implementation of large-scale biogenic reef restoration and meet the criterion: substrate quality.

Chlorophyll concentration indicates the food availability, relevant for metabolic rates and growth performance of oysters. Optimum chlorophyll concentration for O. *edulis* is $2-3 \mu g/L$ (Rogan &

TABLE 3 Environmental parameters at Borkum Reef Ground (average values per month in 25 m depth) extracted from the BSH circulation model for the German Bight (BSHcmod), provided by the German Federal Maritime and Hydrographic Agency (BSH) (Dick et al., 2001)

Month	Temperature [°C]	Salinity [g/L]	Oxygen concentration [mg/L]	Current velocity [m/s]	Chlorophyll concentration [µg/L]
Sep 2017	17.63	33.54	7.38	0.31	3.06
Oct 2017	15.38	34.11	7.99	0.31	1.57
Nov 2017	12.14	34.34	8.59	0.31	1.11
Dec 2017	8.59	34.66	9.39	0.32	0.94
Jan 2018	6.49	34.29	9.88	0.32	1.17
Feb 2018	5.19	33.14	10.18	0.31	2.69
Mar 2018	3.15	32.74	10.80	0.32	3.92
Apr 2018	4.91	32.30	10.29	0.31	1.73
May 2018	8.92	32.68	9.16	0.27	1.55
Jun 2018	13.07	33.72	8.28	0.24	1.57
Jul 2018	14.81	33.56	7.65	0.31	2.36
Aug 2018	16.75	33.07	7.23	0.31	3.13
Sep 2018	17.36	33.44	7.53	0.31	2.38

Cross, 1996). In BRG, these conditions allow optimum growth rates for around 5 months/year (Table 3). Another important factor for oyster survival is the oxygen saturation of the surrounding sea water. Hypoxia thresholds for short-term survival are 3.5 mg/L (Smaal, Kamermans, Kleissen, van Duren, & van der Have, 2017; Vaquer-Sunyer & Duarte, 2008). BRG is located within a well-mixed area of the North Sea with no documented oxygen concentrations <6 mg O₂/L (Topcu & Brockmann, 2015; van Leeuwen, Tett, Mills, & van der Molen, 2015). As data of 2017/2018 constantly exceed 7 mg O_2/L , there is no risk of oxygen depletion in BRG (Table 3). Oyster predators are starfish, e.g. Asteria rubens, Astropecten irregularis; crabs, e.g. Cancer pagurus, Homarus gammarus; and oyster drilling snails, e.g. Urosalpinx cinerea (invasive). Oyster stages with a shell diameter of up to 3 cm are particularly vulnerable to predation pressure due to their relatively soft shell (Yonge, 1960). Figure 4 shows the composition of potential predators in the investigated areas of BRG. Competition for food or settlement substrate will be of importance for the successful and sustainable recruitment of O. edulis at restoration sites. Available hard substrate, namely the stone fields in BRG, are completely covered by sessile invertebrates. Dominating groups of sessile (filter-feeding) epifauna are: Porifera (e.g. Halichondria (halichondria) panicea), Cnidaria (e.g. Alcyonium digitatum, Metridium senile (syn. Metridium dianthus), Sagartia elegans), and Bryozoa (e.g. Flustra foliacea) (Fritsch, 2017; Michaelis et al., 2019). Pathogens can infect oysters at any stage of the life cycle. To date, no pathogens, such as

Bonamia ostreae and Marteilia refringens have been documented in BRG (Merk, Colsoul, & Pogoda, n.d.; TSIS, 2019). Macroparasitic species e.g. Mytilicola intestinalis are of minor relevance at offshore sites, due to their parasite-host life cycle, which often depends on coastal hosts (e.g. seabirds) (Pogoda, Jungblut, Buck, & Hagen, 2012).

Within the national biotope mapping project two corresponding soft bottom communities could be identified in the Natura 2000 area by aggregating species-specific abundance data using fuzzy clustering methods (Figure 5): *Tellina fabula*, mostly found in areas with fine sands and *Goniadella-Spisula*, mostly found in areas with coarse sands and gravel as a typical characteristic of the biotope type 'species rich gravel, coarse sand, and shell gravel areas', which is associated with *Goniadiella bobretzkii*, *Spisula subtruncata*, *S. elliptica*, *Aonides paucibranchiata*, *Branchiostoma lanceolatum*, and *Ophelia limacina* (Rachor & Nehmer, 2003; Salzwedel, Rachor, & Gerdes, 1985). The modelling showed good results with average misclassification rates of 15.5% (BioConsult, in preparation) and illustrate the benthic ecological conditions for potential restoration sites.

 \rightarrow Site selection: Biotic environmental factors in the Natura 2000 site BRG reflect the conditions of the natural distribution of *O. edulis* and meet the criterion: food availability. Predation, competition, and disease need to be investigated in the pilot phase.

 \rightarrow Site selection: The soft bottom community Goniadella-Spisula is associated with areas with coarse sands and gravel and indicates that the criterion substrate quality is fulfilled.

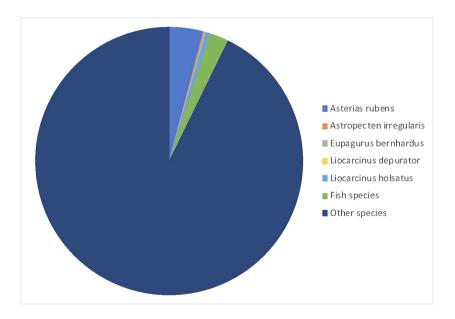


FIGURE 4 Composition of macrofauna at potential restoration sites in the Natura 2000 area Borkum Reef Ground (BRG). Proportions of potential predators, summarized for 10 stations within BRG. Fish species as potential larvae predators: Agonus cataphractus, Arnoglossus latern, Buglossidium luteum, Callionymus lyra, Callionymus reticulatus, Ciliata mustela, Clupea harengus, Gadus morhua, Gasterosteus aculeatus, Hyperoplus immaculatus, Limanda limanda, Liparis liparis, Merlangius merlangus, Mullus surmuletus, Myoxocephalus scorpius, Osmerus eperlanus, Pholis gunellus, Pleuronectes platessa, Pomatoschistus minutus, P. pictus, Scyliorhinus canicula, Sprattus sprattus, Syngnathus rostellatus, Trachurus trachurus, Trisopterus luscus. Other species: Alcyonidium sp., Alloteuthis subulate, Aora typica, Bougainvillia sp., Chamelea gallina, Clytia hemisphaerica, Conopeum reticulum, Corophium acherusicum, Crangon allmanni, C. crangon, Echinocardium cordatum, Electra pilosa, Flustra foliacea, Hydractinia echinate, Macropodia rostrata, Mactra corallina, Melita obtusata, Membranipora membranacea, Obelia dichotoma, Obelia geniculate, Ophiura albida, Ophiura ophiura, Pandalina brevirostris, Pariambus typicus, Phaxas pellucidus, Philocheras trispinosus, Phyllodoce sp., Processa parva, Sepiola atlantica, Sertularia cupressina. Abundance of all species <1 Ind./m²

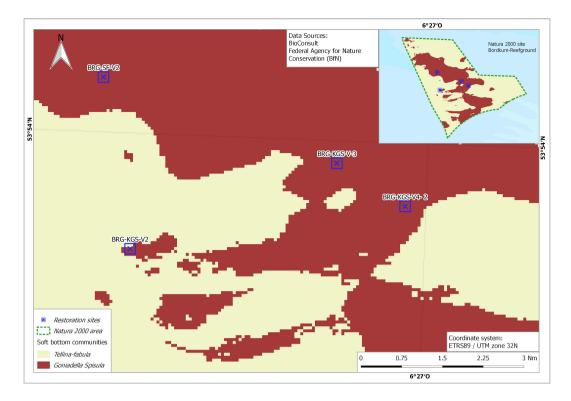


FIGURE 5 Soft bottom communities (*Tellina fabula* and *Goniadella–Spisula*) and location of selected restoration sites within the Natura 2000 area Borkum Reef Ground in the German Exclusive Economic Zone

4 | DISCUSSION

Biogenic reefs are three-dimensional structures, produced by the reef building capacity of specific marine organisms, which are referred to as ecosystem engineers or habitat-forming species. Such reefs are of particular ecological importance as they provide significant habitats for associated species or life stages and effectively enable a broad set of ecosystem services and interactions (Balzer, Boedeker, & Hauke, 2002; OSPAR, 2008; Rabaut, Vincx, & Degraer, 2009). Highly relevant examples are coral reefs in the tropics and shellfish reefs in temperate regions. In the North Sea, tube worms (e.g. Sabellaria spinulosa, S. alveolata, Lanice conchilega), mussels (e.g. Mytilus edulis, Modiolus modiolus) and oysters (e.g. Ostrea edulis) are typical reefbuilding species, which in many regions are either under threat, declining or functionally extinct (Dubois, Commito, Olivier, & Retière, 2006; Fürhaupter, Bildstein, Darr, & Boedeker, 2017; Holt, Rees, Hawkins, & Seed, 1998; Kent, Last, Harries, & Sanderson, 2017). The European oyster O. edulis once formed extensive beds and reefs along the North Sea coast and in offshore regions of moderate depth, but over 90% of former oyster reefs have been lost (Pogoda, 2019).

The maintenance or, if necessary, restoration to favourable conservation status of the habitat type 'reefs' (EU code 1170), including the conservation of its characteristic species, is mandatory according to the EU HD, and is therefore an objective of MPAs hosting this habitat type and designated as Natura 2000 areas under the HD. Accordingly, respective conservation objectives for reefs have been defined for European MPAs in different countries, e.g. for NCAs in Germany (which are Special Areas of Conservation according to the HD), for Special Areas of Conservation in the UK and The Netherlands.

Ecological restoration projects aim at the recovery of the rich species-community of native oyster beds with all its ecosystem functions and services to fulfil the conservation requirements of Natura 2000 areas. The selection of suitable sites is of fundamental importance, as it influences the survival, growth, fitness, reproduction, and recruitment of the species and will determine the success of the whole restoration project (Baine, 2001; Kerckhof, Coolen, Rumes, & Degraer, 2018; Laing et al., 2005; Pollack, Cleveland, Palmer, Reisinger, & Montagna, 2012).

Site-selection criteria were identified for three categories: ecological history (natural distribution range and historical distribution of the target species), feasibility of restoration (regulating framework and logistical considerations for the practical implementation), and environmental conditions (suitability of abiotic and biotic factors for the target species; Table 2). Considering these three categories, a step-by-step approach is recommended for successful site selection. Step 1: ecological restoration aims at the return of species and habitats. It is the process of assisting the recovery of an ecosystem that has been degraded, damaged, or destroyed (Gann et al., 2019). This implies that the former existence of the species and habitat in the area should be considered first (McDonald et al., 2016; SER, 2004). Step 2: ecological restoration has a certain area demand, potentially free of other contra-indicated uses (Figure 2). These regulating and logistical criteria should be the next consideration,

²¹⁷⁴ WILEY-

before collating the inventory of environmental data. Step 3: the ecosystem baseline inventory identifies current ecosystems and their condition, including current abiotic and biotic conditions with respect to the ecological range of the target species and any native and nonnative species evidently persisting on the site, which may interact (McDonald et al., 2016). The suggested hierarchy is well-fitting for the German North Sea. In general, this approach will be transferable to other regions and species, by carefully revising the site-selection criteria, as this list may not be exhaustive, and by adapting the hierarchy to address the specific local requirements.

Within the three categories, a total of 16 site-selection criteria were identified and applied (Table 2, Figures 1–6). Site-selection criterion 1, former presence of *O. edulis*, resulted in the general suitability of the former offshore oyster grounds, reaching from the central German Bight far west and northwest to the Dogger Bank (Figure 1). This extensive area may play a significant role for ecological restoration of *O. edulis* as it may have served as a highly productive broodstock population for the German Bight and the Wadden Sea populations.

The application of site-selection criteria 2–7 (feasibility of restoration), resulted in large areas of BRG that come into consideration for biogenic reef restoration, namely of the native oyster *O. edulis*. Priority shipping areas and water depths \geq 30 m were defined as not appropriate for the installation of pilot reefs, due to the need for frequent survey intervals at the pilot stage. But in general, offshore shipping areas and water depths \leq 30 m do not seem object to future large-scale restoration measures.

The application of site-selection criteria 8–11 (abiotic factors temperature, salinity, current velocity, oxygen concentration) demonstrated the general suitability of BRG in terms of the ecological tolerance range of *O. edulis*. Criterion 12 (abiotic factor substrate quality) is, however, more difficult to apply. Considering the continuous fishing activity over the last decades, the seabed in the area can be defined as highly modified. The natural and preferred settlement substrate, conspecific shells, no longer exists in BRG and data on the general performance and larval recruitment of *O. edulis* on different soft bottom substrates is scarce. Fine sediments of smaller grain sizes (\leq fine sand) were classified as not suitable, due to low current velocities

and high concentrations of suspended particles in the water column, which increase pseudo-faeces production and energy demand in filter-feeding oysters. Existing literature identified coarse sediments, firm sands, and gravel as advantageous for settlement (Colsoul et al., 2020; Kamermans et al., 2018; Sawusdee, Jensen, Collins, & Hauton, 2015). These larger grain sizes are often associated with the soft bottom community Goniadella-Spisula. Accordingly, selected sites are located in areas of medium sand and gravelly sand (Figure 3a) within species-rich gravel, coarse sand, and shell gravel areas (Figure 3a) and within the Goniadella-Spisula distribution (Figure 5). We postulate that, historically, the epibenthic species community of O. edulis beds and reefs was eventually associated with the endobenthic species community Goniadella-Spisula, which may therefore indicate appropriate restoration sites for the European oyster today. Restoration pilot studies should investigate if Goniadella-Spisula can be defined and applied as a relevant indicator for site selection. For this, the full coverage biotope map presented in this paper should be used as one of the main input variables. The map was produced from quality-assured sampling data on the benthic infauna intersected with full coverage and high-resolution data on potential influence factors as, e.g. the sedimentological map presented in Figure 3a.

Recruitment success will not only depend on substrate quality and on-site environmental factors: larval import from and connectivity between sites is a crucial factor for the long-term success of restoration and recovery (McDonald et al., 2016; Puckett et al., 2018). Current speed and direction are important for the spread and successful colonization of the larvae. These factors determine the potential connectivity of restoration sites, e.g. by offering settlement substrate at appropriate locations and at appropriate times. Recent studies, modelling O. edulis larvae as passive particles, show the dispersal of larvae, originating from the closest Dutch restoration area, into the BRG area (Kamermans et al., 2018; Smaal et al., 2017). Hence, broodstock of Dutch restoration projects could act as a potential larval source for future oyster populations in the German North Sea. However, larvae of O. edulis do show an active settlement behaviour (Rodriguez-Perez et al., 2019) and the development and application of a model for more detailed predictions on larval drift and successful



FIGURE 6 Substrate of seabed at the selected restoration site within the Natura 2000 area Borkum Reef Ground in the German Exclusive Economic Zone, assessed in April 2019 (Heincke HE529) (BRG SF V2 = Borkum Reef Ground Sand Field V2) recruitment for the German Bight is a relevant next step for selecting further restoration sites. Ecological connectivity with the surrounding environment will optimize colonization and gene flow potential between restoration sites (McDonald et al., 2016).

The application of site-selection criterion 13 (biotic factor food availability), resulted in the general suitability of BRG with rich food conditions for oyster growth and reproduction (Martin, Littaye-Mariette, Langlade, & Allenou, 1997; Rogan & Cross, 1996). The application of site-selection criterion 14 (biotic factor predation) was clearly limited as ovsters are absent so far. However, common predators on bivalve shellfish reefs, such as the starfish A. rubens and A. irregularis, were present (Castilla, 1972; Spencer, 2008). The establishment of a new habitat will attract a number of associated species, including predators, such as C. pagurus, H. gammarus, and Hyas araneus (Mascaró & Seed, 2001; Shelmerdine & Leslie, 2009). Furthermore, predation on oyster larvae will affect successful recruitment. As the biogenic hard substrate provided by the oysters offers an extensive habitat, predation on ovster larvae by associated sessile filter-feeding epifauna or associated fish species must be considered as a factor (Auby & Maurer, 2004; Tamburri & Zimmer-Faust, 1996). The role of potential higher order predators e.g. of diving seabirds at water depths >20 m is unclear so far (Spencer, 2008). Predator-prey interactions should be assessed carefully once oysters are being restored at a selected site. These data, e.g. in a pilot reef phase, will allow guidance to define numbers and size classes of seed ovsters for successful reef establishment. Likewise, site-selection criterion 15 (biotic factor competition) needs to be assessed during a pilot reef phase. Competition for food and settlement surface is expected from filter-feeding epifauna and sessile reef-associated organisms. Food availability is high and not considered a limiting factor, but settlement substrate should be closely investigated for successful recruitment. In substrate-limited areas, competition is a relevant factor and can be outbalanced by orienting substrate deployment to reproduction cycles of O. edulis (Westby et al., 2019). The application of site-selection criterion 16 (biotic factor disease) resulted in the general suitability of BRG. Critical diseases caused by the protozoans B. ostrea and M. refringens have not been detected in the German Bight so far (Merk et al., n.d.). But, having caused massive die-outs in O. edulis populations in the past (Culloty & Mulcahy, 2007; Heral, 1990), infection status and potential ecological impact of these diseases should be closely investigated once oysters are being restored at a selected site. Recent recommendations provide further guidance regarding the restoration of O. edulis in disease-free areas (Colsoul et al., n.d.; Jeffs, Hancock, zu Ermgassen, & Pogoda, 2019; Pogoda et al., 2019; Sas et al., 2019).

4.1 | Implications for marine conservation and ecological restoration

The application of the identified criteria provided a number of suitable sites for biogenic reef restoration within the Natura 2000 area BRG. As site selection was identified as one of four critical bottlenecks by the Native Oyster Restoration Alliance (NORA) when founded in Berlin 2017, a working group was established to address country and region-specific needs and to facilitate the identification of appropriate sites in terms of practical feasibility (Pogoda, Brown, Hancock, & von Nordheim, 2017; Pogoda et al., 2019). Within the 23 coastal member states, 3,150 marine Natura 2000 areas, covering 551,898 km² (8.5% of the total European Union marine area) have been designated so far (European Commission of Environment, 2019). Correlating the natural and historical distribution range of the European oyster, several Natura 2000 areas can be considered for restoration of biogenic oyster reefs and associated conservation measures. In general, and with reference to criteria 2-7, MPAs are considered as potentially adequate sites for species restoration. This requires, however, that they are well-managed to reduce or avoid impacts from contraindicated uses. MPAs can be considered particularly adequate for species restoration if the conservation objectives explicitly include conservation or restoration of the species in question - not only as part of the community associated with habitat types, which are protected under the HD, but also as conservation features 'as such', e.g. because of their ecological values or threat status. MPAs can thus contribute substantially to conservation or restoration of threatened and/or declining species, as suggested by OSPAR for various species including the European oyster (OSPAR, 2013). At the same time, restoration projects can assist in achieving, or are necessary to achieve the conservation objectives of MPAs. Furthermore, species restoration can be an important step towards achievement of GES according to the MSFD. Accordingly, Germany has defined "restoration of populations of regionally extinct species, e.g. European oysters" as an objective to be achieved under the MSFD (BLANO, 2012), but no according measures have been described or implemented so far (BLANO, 2016).

In conclusion, European oyster restoration in BRG will not only contribute to meeting the conservation objectives of the Natura 2000 area and to achieving the aims of the HD, a favourable conservation status of reefs in the biogeographic region. It will also contribute to meeting the national environmental objectives defined under the MSFD, and thus to achievement of GES as the overall aim. The same may apply for native oyster restoration in other European countries.

5 | CONCLUSIONS & RECOMMENDATIONS

- In this study, categories and criteria were attributed to a specific hierarchy, well-fitting for the German North Sea. In general, this approach will be transferable to other regions and species, by carefully revising and adapting the site-selection criteria and the hierarchy to meet the specific requirements.
- 2. In summary, the collected site-selection data are reflecting an enormously shifted baseline, since the original habitat of sublittoral oyster reefs was lost a long time ago (Pogoda, 2019). In consequence, pilot studies will verify the true qualification of the selected criteria and the selected sites for biogenic reef restoration before scaling up. To extract entire areas best suited for the restoration of the native oyster, GIS-based multicriteria decision analysis

2176 WILEY-

(Eastman, 1999; Pollack et al., 2012) allows to calculate suitability maps by defining constraints and by including different potential influencing factors in terms of a weighted average approach.

- Implementation plans for restoration and upscaling need to integrate species-specific traits with site-specific dynamics and consider transdisciplinary restocking approaches.
- 4. The following criteria should be assessed carefully once oysters are being restored at a selected site: predator-prey interactions; the role of competition for food and space (settlement substrate); and the role and succession of macroparasites and diseases, as the application of these criteria is limited during the siteselection process.
- 6. We postulate that, historically, the epibenthic species community of *O. edulis* beds and reefs was associated with the endobenthic species community *Goniadella-Spisula*, which may therefore indicate appropriate restoration sites for the European oyster today. Restoration pilots should seek to verify if *Goniadella--Spisula* can be defined and applied as a relevant indicator for site selection.
- 7. Besides reefs, sandbanks, and species-rich gravel, coarse sand, and shell gravel areas are protected habitat types within the BRG. Negative impacts of oyster restoration on these habitat types are not expected for BRG, but a specific monitoring to assess potential (positive or negative) effects during the pilot phase is recommended. In general, site selection within MPAs must target to avoid conflicts of conservation aims.
- 8. Besides implementation of measures at selected sites, MPA management also requires an assessment of management effectiveness to enable adaptive management. In this context, the success of oyster restoration in terms of reef structures and species inventory needs to be assessed. Furthermore, the necessary extent of restoration to achieve, along with other measures, the conservation objectives of the respective MPA needs to be defined.
- Site selection for ecological restoration measures needs to address the connectivity of restored populations and of MPAs respectively to achieve the recovery of self-sustaining populations and intact habitats.

ACKNOWLEDGEMENTS

We thank the captains and crews of the research vessels FS Heincke, FS Senckenberg, and FK Uthörn for their substantial support during sampling cruises and data collection. We thank BSH, The Nature Conservancy, Bioconsult Schuchardt & Scholle, Kathrin Heinicke, Peter Hübner, Lars Gutow, Saskia Fritsch, and Meinhard Meiners-Hagen, for providing data and valuable expertise to this work. Furthermore, we thank Dr Janet Brown for the correction of the English manuscript.

The testing and development project RESTORE (grant number 3516892001) is supported by the Federal Agency for Nature Conservation with funds from the Federal Ministry for the Environment, Nature Conservation and Nuclear Safety. The sidescan sonar surveys in 2012 to 2014 were funded by the project ASKAWZ I, a research and development cooperation (contract 10020143) between Senckenberg am Meer and the BSH. It is part of the project SedAWZ coordinated by the BSH and financed by BfN (Cluster 6, Los B).

ORCID

Bernadette Pogoda D https://orcid.org/0000-0003-3997-426X Verena Merk D https://orcid.org/0000-0002-9034-3431 Bérenger Colsoul D https://orcid.org/0000-0002-7891-8036 Tanja Hausen D https://orcid.org/0000-0001-7869-3327

REFERENCES

- Airoldi, L., & Beck, M. W. (2007). Loss, status and trends for coastal marine habitats of Europe. Oceanography and Marine Biology: An Annual Review, 45, 357–405.
- Ashton, E. C., & Brown, J. H. (2009). Review of technical requirements, approaches and regulatory framework for the restoration of native oysters in Scotland. 43pp.
- Auby, I., & Maurer, D. (2004). Study of the reproduction of oysters in the Arcachon Basin. In *IFREMER Report R.INT.DEL/AR* 04-05,1-203. Arcachon, France: French Research Institute for Exploitation of the Sea.
- AWI. (2017). Research vessel HEINCKE operated by the Alfred-Wegener-Institute Helmholtz Centre for Polar and Marine Research. Journal of Large-Scale Research Facilities, 3, A120. https://doi.org/10.17815/jlsrf-3-164
- Baine, M. (2001). Artificial reefs: A review of their design, application, management and performance. Ocean & Coastal Management, 44, 241–259. https://doi.org/10.1016/s0964-5691(01)00048-5
- Balzer, S., Boedeker, D., & Hauke, U. (2002). Interpretation, Abgrenzung und Erfassung der marinen und Küsten-Lebensraumtypen nach Anhang I der FFH-Richtlinie in Deutschland. *Natur Und Landschaft*, 77, 20–28.
- Beck, M. W., Brumbaugh, R. D., Airoldi, L., Carranza, A., Coen, L. D., Crawford, C., ... Guo, X. (2011). Oyster reefs at risk and recommendations for conservation, restoration, and management. *Bioscience*, 61, 107–116. https://doi.org/10.1525/bio.2011.61.2.5
- Berghahn, R., & Ruth, M. (2005). The disappearance of oysters from the Wadden Sea: A cautionary tale for no-take zones. Aquatic Conservation: Marine and Freshwater Ecosystems, 15, 91–104. https://doi.org/ 10.1002/aqc.635
- BfN. (2017). Die Meeresschutzgebiete in der deutschen ausschließlichen Wirtschaftszone der Nordsee - Beschreibung und Zustandsbewertung.
 2. überarb. Aufl. edition. Retrieved from https://www.bfn.de/ fileadmin/BfN/service/Dokumente/skripten/Skript477.pdf
- BLANO. (2012). Festlegung von Umweltzielen für die deutsche Nordsee nach Artikel 10 Meeresstrategie-Rahmenrichtlinie. 48pp. Retrieved from https://www.meeresschutz.info/berichte-art-8-10.html
- BLANO. (2016). MSRL-Maßnahmenprogramm zum Meeresschutz der deutschen Nord- und Ostsee: Bericht gemäß § 45h Absatz 1 des Wasserhaushaltsgesetzes. 128pp. Retrieved from https://www. meeresschutz.info/berichte-art13.html
- BLANO. (2018). Zustand der deutschen Nordseegewässer 2018: Aktualisierung der Anfangsbewertung nach § 45c, der Beschreibung des guten Zustands der Meeresgewässer nach § 45d und der Festlegung von Zielen nach § 45e des Wasserhaushaltsgesetzes zur Umsetzung der Meeresstrategie- Rahmenrichtlinie. 191pp. Retrieved from https://www.meeresschutz.info/berichte-art-8-10.html
- BMU. (2019). Gemeinsame Empfehlung" für das Fischereimanagement in den Natura-2000 Gebieten in der AWZ der Nordsee. Retrieved from https://www.bmu.de/download/gemeinsame-empfehlung-fuerdas-fischereimanagement-in-den-natura-2000-gebieten-in-der-awzder-nords/
- Boedeker, D., Krause, J. C., & von Nordheim, H. (2006). Interpretation, identification and ecological assessment of the NATURA 2000 habitats "sandbank" and "reef". In H. von Nordheim, D. Boedeker, & J. C. Krause (Eds.), Progress in marine conservation in Europe: NATURA 2000 sites in German offshore waters (pp. 47–64). Berlin, Heidelberg: Springer Berlin Heidelberg.

- Breiman, L. (2001). Random forests. *Machine Learning*, 45, 5–32. https:// doi.org/10.1023/A:1010933404324
- BSH. (2016). Guideline for seafloor mapping in German marine waters using high-resolution sonars. Bundesamt für Seeschifffahrt Und Hydrographie (BSH), 147pp.
- BSH. (2017a). Bundesfachplan Offshore für die deutsche ausschließliche
 Wirtschaftszone der Nordsee 2016/2017 und Umweltbericht.
 Bundesamt für Seeschifffahrt Und Hydrographie (BSH), 131pp.

BSH. (2017b). Der küstennahe Gezeitenstrom in der Deutschen Bucht.

- BUND, D, DNR, Greenpeace, NABU, Schutzstation Wattenmeer, WDC, WWF. (2018). Stellungnahme der Umweltverbände zu den Entwürfen der Managementpläne für Die Naturschutzgebiete der Deutschen AWZ der Nordsee. 30. Retrieved from https://www.bund.net/ fileadmin/user_upload_bund/publikationen/meere/meere_management_ naturschutzgebiete_nordsee_stellungnahme.pdf
- Caspers, H. (1950). Die Lebensgemeinschaft der Helgoländer Austernbank. Helgoländer Wissenschaftliche Meeresuntersuchungen, 3, 119–169. https://doi.org/10.1007/BF02252090
- Castilla, J. C. (1972). Responses of Asterias rubens to bivalve prey in a Y-maze. Marine Biology, 12, 222–228. https://doi.org/10.1007/bf00346770
- CBD. (1992). Convention on biological diversity. Retrieved from https:// www.cbd.int/doc/legal/cbd-en.pdf
- CBD. (2018). Decision adopted by the Conference of the Parties to the Convention on Biological Diversity at its fourteenth meeting. 14/1. Updated assessment of progress towards selected Aichi Biodiversity Targets and options to accelerate progress. 6.
- Colsoul, B., Boudry, P., Pérez-Parallé, M. L., Bratoš Cetinić, A., Hugh-Jones, T., Arzul, I., ... Pogoda, B. (n.d.). Substantial and sustainable production of European flat oyster seeds (Ostrea edulis Linnaeus, 1758) for restoration and mariculture: A review on knowledge and production techniques. Manuscript in preparation
- Colsoul, B., Pouvreau, S., Di-Poi-Broussard, C., Peter, C., Merk, V., & Pogoda, B. (2020). Substantial and sustainable supply of additional substrates for the ecological restoration of the European flat oyster (Ostrea edulis Linnaeus, 1758). Manuscript submitted for publication
- Culloty, S. C., & Mulcahy, M. F. (2007). Bonamia ostreae in the native oyster Ostrea edulis—A review. Marine Environment and Health Series, 29, 1–36.
- Dick, S., Kleine, E., Müller-Navarra, S. H., Klein, H., & Komo, H. (2001). The operational circulation model of BSH (BSHcmod). *Berichte Des Bundesamtes für Seeschiftfahrt Und Hydrographie*, 48.
- Dubois, S., Commito, J. A., Olivier, F., & Retière, C. (2006). Effects of epibionts on Sabellaria alveolata (L.) biogenic reefs and their associated fauna in the Bay of Mont Saint-Michel. Estuarine, Coastal and Shelf Science, 68, 635–646. https://doi.org/10.1016/j.ecss.2006.03.010
- Eastman, J. R. (1999). Multi-criteria evaluation and GIS. Geographical Information Systems, 1, 493–502.
- Elsäßer, B., Fariñas-Franco, J. M., Wilson, C. D., Kregting, L., & Roberts, D. (2013). Identifying optimal sites for natural recovery and restoration of impacted biogenic habitats in a special area of conservation using hydrodynamic and habitat suitability modelling. *Journal of Sea Research*, 77, 11–21. https://doi.org/10.1016/j.seares.2012.12.006
- European Commission DG Environment. (2013). Interpretation Manual of European Union Habitats - Appendix 1: Marine Habitat types definitions, EUR 28 C.F.R.
- European Commission of Environment. (2019). The EU nature directives: Protecting Europe's marine biodiversity. Retrieved from https://ec. europa.eu/environment/nature/natura2000/marine/index_en.htm
- European Environment Agency (EEA). (2019). EUNIS marine habitat classification 2019. Retrieved from https://www.eea.europa.eu/ data-and-maps/data/eunis-habitat-classification/eunis-marine-habitat-classification-review-2019
- European Parliament. (1992). Council directive 92/43/EEC of 21 May 1992 on the conservation of natural habitats and of wild fauna and flora. 43 (47–50).

- European Parliament. (2008). Directive 2008/56/EC of the European Parliament and of the Council of 17 June 2008 establishing a framework for community action in the field of marine environmental policy (Marine Strategy Framework Directive). 21 (19-40).
- European Parliament. (2009). Council directive 2009/147/EC of 30 November 2009 on the conservation of wild birds (Bird directive, BD). Retrieved from https://eur-lex.europa.eu/legal-content/EN/TXT/ ?uri=CELEX:32009L0147
- European Parliament. (2013). Council directive 1380/2013 of 11 December 2013 on the common fisheries policy (CFP).
- Fritsch, S. (2017). Vergleichende ökologische Untersuchung sublitoraler Rifstrukturen in den FFH-Gebieten Borkum-Riffgrund und Sylter Außenriff anhand digitaler Unterwasservideos. (Masterarbeit).
- Fürhaupter, K., Bildstein, T., Darr, A., & Boedeker, D. (2017). Rote Liste der Biotoptypen der Meere. In P. Finck, S. Heinze, U. Raths, U. Riecken, & A. Ssymank (Eds.), Rote Liste der gefährdeten Biotoptypen Deutschlands: dritte fortgeschriebene Fassung 2017 (Vol. 156133–150 u) (pp. 227–324). Bonn: Bundesamt für Naturschutz.
- Gann, G. D., McDonald, T., Walder, B., Aronson, J., Nelson, C. R., Jonson, J., ... Dixon, K. W. (2019). In G. D. Gann, T. McDonald, & B. Walder (Eds.), International principles and standards for the practice of ecological restoration (Second ed.). Society for Ecological Restoration.
- Gercken, J., & Schmidt, A. (2014). Current status of the European oyster (Ostrea edulis) and possibilities for restoration in the German North Sea. Bfn-Skripten, 379, 1–88.
- Gillies, C., Creighton, C., & McLeod, I. (Eds.) (2015). Shellfish reef habitats: A synopsis to underpin the repair and conservation of Australia's environmentally, socially and economically important bays and estuaries. Townsville: Centre for Tropical Water and Aquatic Ecosystem Research (TropWATER) publication, James Cook University.
- HELCOM. & OSPAR. (2003a). Declaration of the first Joint Ministerial Meeting of the Helsinki and OSPAR Commissions. Bremen, 25–26 June 2003. 7.
- HELCOM. & OSPAR. (2003b). Joint HELCOM/OSPAR Work Programme on Marine Protected Areas. First Joint Ministerial Meeting of the Helsinki and OSPAR Commissions (JMM). Bremen, 25–26 June 2003. 2.
- Heral, M. (1990). Traditional oyster culture in France. In G. Barnabé & J. F. de IB Solbe (Eds.), Aquaculture (1st ed., Vol. 2) (pp. 342–387). Chichester, UK: Ellis Horwood.
- Holt, T., Rees, E. I., Hawkins, S. J., & Seed, R. (1998). Biogenic reefs: An overview of dynamics and sensitivity characteristics for conservation management of marine SACs.: Scottish Association for Marine Science (UK Marine SACs Project).
- ICES (2016). OSPAR request 2016 for further development of fishing intensity and pressure mapping (WGSFD). Retrieved from https:// www.ices.dk/sites/pub/Publication%20Reports/Forms/DispForm.asp x?ID=32178
- IUCN/SSC. (2013). In IUCN species survival Commision. (Ed.), Guidelines for reintroductions and other conservation translocations (Vol. 1). Gland, Schweiz: IUCN Species Survival Commision.
- Jeffs, A., Hancock, B., zu Ermgassen, P., & Pogoda, B. (2019). Biosecurity and permitting in shellfish reef restoration. In J. Fitzsimons, S. Branigan, R. D. Brumbaugh, T. McDonald, & P. zu Ermgassen (Eds.), *Restoration guidelines for shellfish reefs* (pp. 30–35). Arlington VA, USA: the Nature Conservancy.
- Kamermans, P., Walles, B., Kraan, M., van Duren, L., Kleissen, F., van der Have, T., ... Poelman, M. (2018). Offshore wind farms as potential locations for flat oyster (*Ostrea edulis*) restoration in the Dutch North Sea. *Sustainability*, 10, 1–24, 3942. https://doi.org/10.3390/su10113942
- Kent, F. E. A., Last, K. S., Harries, D. B., & Sanderson, W. G. (2017). In situ biodeposition measurements on a *Modiolus modiolus* (horse mussel) reef provide insights into ecosystem services. *Estuarine, Coastal and Shelf Science, 184*, 151–157. https://doi.org/10.1016/j.ecss.2016. 11.014

2178 WILEY-

- Kerckhof, F., Coolen, J. W. P., Rumes, B., & Degraer, S. (2018). Recent findings of wild European flat oysters *Ostrea edulis* (Linnaeus, 1758) in Belgian and Dutch offshore waters: New perspectives for offshore oyster reef restoration in the southern North Sea. *Belgian Journal of Zoology*, 148, 13–24. https://doi.org/10.26496/bjz.2018.16
- Laing, I., Walker, P., & Areal, F. (2005). A feasibility study of native oyster (Ostrea edulis) stock regeneration in the United Kingdom. The Centre for Environment, Fisheries & Aquaculture Science (CEFAS). 1–95.
- Martin, A. G., Littaye-Mariette, A., Langlade, A., & Allenou, J. P. (1997). Cycle de reproduction naturelle de l'huître plate Ostrea edulis [Natural reproductive cycle of the flat oyster Ostrea edulis]. In N. Devauchelle, J. Barret, & G. Salaun (Eds.), The natural and controlled reproduction of cultivated bivalves in France: symposium report (pp. 21–33). IFREMER: Nantes, France.
- Mascaró, M., & Seed, R. (2001). Foraging behavior of juvenile Carcinus maenas (L.) and Cancer pagurus L. Marine Biology, 139, 1135–1145. https://doi.org/10.1007/s002270100677
- McDonald, T., Gann, G., Jonson, J., & Dixon, K. (2016). International standards for the practice of ecological restoration-including principles and key concepts. (Society for Ecological Restoration: Washington, DC, USA.). Soil-Tec, Inc.,© Marcel Huijser, Bethanie Walder.
- Merk, V., Colsoul, B., & Pogoda, B. (n.d.). Health status of *Ostrea edulis* in offshore restoration experiments in the German Bight. Manuscript in preparation
- Michaelis, R., Hass, H. C., Mielck, F., Papenmeier, S., Sander, L., Gutow, L., & Wiltshire, K. H. (2019). Epibenthic assemblages of hardsubstrate habitats in the German Bight (south-eastern North Sea) described using drift videos. *Continental Shelf Research*, 175, 30–41. https://doi.org/10.1016/j.csr.2019.01.011
- Neudecker, T. (1990). The history of the former German Oyster Fishery and Mariculture: 400 years of crown lay on oyster. Paper presented at the Proceedings of the 4th International Congress on the History of Oceanography, Hamburg.
- NSGBRgV. (2017). Verordnung über die Festsetzung des Naturschutzgebietes "Borkum Riffgrund". Retrieved from https://www. gesetze-im-internet.de/nsgbrgv/
- Olsen, O. T. (1883). The Piscatorial Atlas of the North Sea, English and St. George's Channels, Illustrating the Fishing Ports, Boats, Gear, Species of Fish (How, Where, and When Caught), and Other Information Concerning Fish and Fisheries. London: Taylor and Francis.
- OSPAR. (1992). OSPAR convention for the protection of the marine environment of the north-East Atlantic. London, UK: OSPAR Commission.
- OSPAR. (2008). OSPAR list of threatened and/or declining species and habitats. OSPAR Convention for the Protection of the Marine Environment of the North-East Atlantic, (Reference Number: 2008-6).
- OSPAR. (2010). OSPAR recommendation 2003/3 on a network of marine protected areas, adopted by OSPAR 2003 (OSPAR 03/17/1, Annex 9), amended by OSPAR Recommendation 2010/2 (OSPAR 10/23/1, Annex 7). 5.
- OSPAR (2013). OSPAR Recommendation 2013/4 on furthering the protection and conservation of Ostrea edulis in Region II of the OSPAR maritime area and Ostrea edulis beds in Regions II, III and IV of the OSPAR maritime area.
- OSPAR. (2017a). 2016 status report on the OSPAR network of marine protected areas., 69. Retrieved from https://www.ospar.org/ documents?v=37521
- OSPAR. (2017b). Intermediate assessment 2017. Retrieved from https://oap.ospar.org/en/ospar-assessments/intermediate-assessment-2017
- Pesch, R., Propp, C., Darr, A., Bartholomä, A., Beisiegel, K., Bildstein, T., ... Lambers-Huesmann, M. (2016). Progress in marine biotope mapping in Germany. Progress in Marine Conservation in Europe 2015, BfN-Skripten, 451, 115–120.
- Pogoda, B. (2019). Current status of European oyster decline and restoration in Germany. *Humanities*, 8, 1–9. https://doi.org/10.3390/h8010009

- Pogoda, B., Brown, J., Hancock, B., Preston, J., Pouvreau, S., Kamermans, P., ... von Nordheim, H. (2019). The Native Oyster Restoration Alliance (NORA) and the Berlin Oyster Recommendation: Bringing back a key ecosystem engineer by developing and supporting best practice in Europe. Aquatic Living Resources, 32, 1–13. https://doi.org/ 10.1051/alr/2019012
- Pogoda, B., Brown, J., Hancock, B., & von Nordheim, H. (2017). Berlin oyster recommendation on the future of native oyster restoration in Europe, Part I, preface and recommendations. Paper presented at the Kick-off Workshop Berlin "Native oyster restoration in Europe- current activities and future perspectives", Berlin.
- Pogoda, B., Buck, B. H., & Hagen, W. (2011). Growth performance and condition of oysters (*Crassostrea gigas* and *Ostrea edulis*) farmed in an offshore environment (North Sea, Germany). Aquaculture, 319, 484–492. https://doi.org/10.1016/j.aquaculture.2011.07.017
- Pogoda, B., Jungblut, S., Buck, B. H., & Hagen, W. (2012). Infestation of oysters and mussels by mytilicolid copepods: Differences between natural coastal habitats and two offshore cultivation sites in the German Bight. *Journal of Applied Ichthyology*, 28, 756–765. https://doi. org/10.1111/jai.12025
- Pollack, J. B., Cleveland, A., Palmer, T. A., Reisinger, A. S., & Montagna, P. A. (2012). A restoration suitability index model for the eastern oyster (*Crassostrea virginica*) in the Mission-Aransas Estuary, TX, USA. *PLoS ONE*, 7, e40839. https://doi.org/10.1371/journal.pone. 0040839
- Puckett, B. J., Theuerkauf, S. J., Eggleston, D. B., Guajardo, R., Hardy, C., Gao, J., & Luettich, R. A. (2018). Integrating larval dispersal, permitting, and logistical factors within a validated habitat suitability index for oyster restoration. *Frontiers in Marine Science*, *5*, 1–14. https://doi.org/ 10.3389/fmars.2018.00076
- Rabaut, M., Vincx, M., & Degraer, S. (2009). Do Lanice conchilega (sandmason) aggregations classify as reefs? Quantifying habitat modifying effects. *Helgoland Marine Research*, 63, 37–46. https://doi.org/10. 1007/s10152-008-0137-4
- Rachor, E., & Nehmer, P. (2003). Erfassung und Bewertung ökologisch wertvoller Lebensräume in der Nordsee.
- Roberts, C. (2007). The unnatural history of the sea. Island Press.
- Rodriguez-Perez, A., James, M., Donnan, D. W., Henry, T. B., Møller, L. F., & Sanderson, W. G. (2019). Conservation and restoration of a keystone species: Understanding the settlement preferences of the European oyster (Ostrea edulis). Marine Pollution Bulletin, 138, 312–321. https://doi.org/10.1016/j.marpolbul.2018.11.032
- Rogan, E., & Cross, T. F. (1996). Nutrient dynamics and plankton cycles in artificial ponds used in the production of oyster *Ostrea edulis* L. spat. *Aquaculture Research*, *27*, 9–23. https://doi.org/10.1111/j.1365-2109. 1996.tb00962.x
- Salzwedel, H., Rachor, E., & Gerdes, D. (1985). Benthic macrofauna communities in the German Bight. Veröff. Inst. Meeresforsch. Bremerh, 20, 199–267.
- Sas, H., Didderen, K., van der Have, T., Kamermans, P., van den Wijngaard, K., & Reuchlin, E. (2019). Recommendations for flat oyster restoration in the North Sea. ark.eu/schelpdierbanken
- Sawusdee, A., Jensen, A. C., Collins, K. J., & Hauton, C. (2015). Improvements in the physiological performance of European flat oysters *Ostrea edulis* (Linnaeus, 1758) cultured on elevated reef structures: Implications for oyster restoration. *Aquaculture*, 444, 41–48. https:// doi.org/10.1016/j.aquaculture.2015.03.022
- SER. (2004). The SER international primer on ecological restoration. Tuscon, Arizona, S. f. E. R. I. S. a. P. W. Group. Retrieved from www. ser.org
- Shelmerdine, R. L., & Leslie, B. (2009). Restocking of the native oyster, Ostrea edulis, in Shetland: Habitat identification study. Scottish Natural Heritage Comissioned Report No. 396, 26.
- Smaal, A., Kamermans, P., Kleissen, F., van Duren, L., & van der Have, T. (2017). Flat oysters on offshore wind farms: Opportunities for the

development of flat oyster populations on existing and planned wind farms in the Dutch section of the North Sea. Wageningen: Wageningen Research rapport.

- Smaal, A. C., Kamermans, P., van der Have, T. M., Engelsma, M., & Sas, H. J. W. (2015). Feasibility of flat oyster (*Ostrea edulis* L.) restoration in the Dutch part of the North Sea. 58.
- Smyth, D., & Roberts, D. (2010). The European oyster (Ostrea edulis) and its epibiotic succession. Hydrobiologia, 655, 25–36. https://doi.org/10. 1007/s10750-010-0401-x
- Soletchnik, P., Ropert, M., Mazurié, J., Gildas Fleury, P., & Le Coz, F. (2007). Relationships between oyster mortality patterns and environmental data from monitoring databases along the coasts of France. *Aquaculture*, 271, 384–400. https://doi.org/10.1016/j.aquaculture.2007.02.049
- Spencer, B. E. (2008). Bivalve predators and their control. In B. E. Spencer (Ed.), *Molluscan shellfish farming* (pp. 203–227). Oxford, UK: Blackwell Publishing, Fishing News Books.
- Tamburri, M. N., & Zimmer-Faust, R. K. (1996). Suspension feeding: Basic mechanisms controlling recognition and ingestion of larvae. *Limnology* and Oceanography, 41, 1188–1197. https://doi.org/10.4319/lo.1996. 41.6.1188
- Thurstan, R. H., Hawkins, J. P., Raby, L., & Roberts, C. M. (2013). Oyster (Ostrea edulis) extirpation and ecosystem transformation in the Firth of Forth, Scotland. Journal for Nature Conservation, 21, 253–261. https:// doi.org/10.1016/j.jnc.2013.01.004
- Topcu, H. D., & Brockmann, U. H. (2015). Seasonal oxygen depletion in the North Sea, a review. *Marine Pollution Bulletin*, 99, 5–27. https:// doi.org/10.1016/j.marpolbul.2015.06.021
- TSIS. (2019). Nationales Tierseucheninformationssystem. Retrieved from https://www.tsis.fli.de/Reports/YearOverview.aspx
- UN. (2002). Report of the world summit on sustainable development. Johannesburg, South Africa. 167pp.
- van Leeuwen, S., Tett, P., Mills, D., & van der Molen, J. (2015). Stratified and nonstratified areas in the N orth Sea: Long-term variability and

biological and policy implications. *Journal of Geophysical Research: Oceans*, 120, 4670–4686. https://doi.org/10.1002/2014JC010485

- Vaquer-Sunyer, R., & Duarte, C. M. (2008). Thresholds of hypoxia for marine biodiversity. Proceedings of the National Academy of Sciences of the United States of America, 105, 15452–15457. https://doi.org/10. 1073/pnas.0803833105
- Walne, P. R. (1979). Culture of bivalve molluscs: 50 years' experience at Conwy. Fishing News Books Ltd.
- Westby, S., Geselbracht, L., & Pogoda, B. (2019). Shellfish reef restoration in practice. In J. Fitzsimons, S. Branigan, R. D. Brumbaugh, T. McDonald, & P. zu Ermgassen (Eds.), *Restoration guidelines for shellfish reefs* (pp. 36–48). Arlington VA, USA: The Nature Conservancy.
- Wiltshire, K. H. (2017). Urbanization of coastal and shelf seas In: Conference proceedings COME 2017 Decommissioning of Offshore Geotechnical. In COME-Decommissioning 2017: TUHH Hamburg University of Technology.

Yonge, C. M. (1960). Oysters. London: Collins.

zu Ermgassen, P. S. E., Hancock, B., DeAngelis, B., Greene, J., Schuster, E., Spalding, M., & Brumbaugh, R. (2016). Setting objectives for oyster habitat restoration using ecosystem services: A manager's guide (p. 76). Arlington VA: TNC.

How to cite this article: Pogoda B, Merk V, Colsoul B, et al. Site selection for biogenic reef restoration in offshore environments: The Natura 2000 area Borkum Reef Ground as a case study for native oyster restoration. *Aquatic Conserv: Mar Freshw Ecosyst.* 2020;30:2163–2179. <u>https://doi.org/10.</u> 1002/aqc.3405