ALFRED-WEGENER-INSTITUT HELMHOLTZ-ZENTRUM FÜR POLAR-UND MEERESFORSCHUNG

ENVIRONMENTAL AND INFRASTRUCTURE INTEGRITY IN PERMAFROST REGIONS

Russian Conference with International Participation on the Occasion of the 60th Anniversary of the Melnikov Permafrost Institute (MPI), Yakutsk, Russia, September 28-30, 2020

J. Strauss¹, C. Rutkowski^{1,2}, J. Lenz¹, A. Lang², S. Mothes³, T. Reemtsma³, J. Wolter^{1,4}, M. Ulrich⁵, A. Fedorov⁶, M. Grigoriev⁶, L. Schirrmeister¹, H. Lantuit^{1,4} and G. Grosse^{1,4}

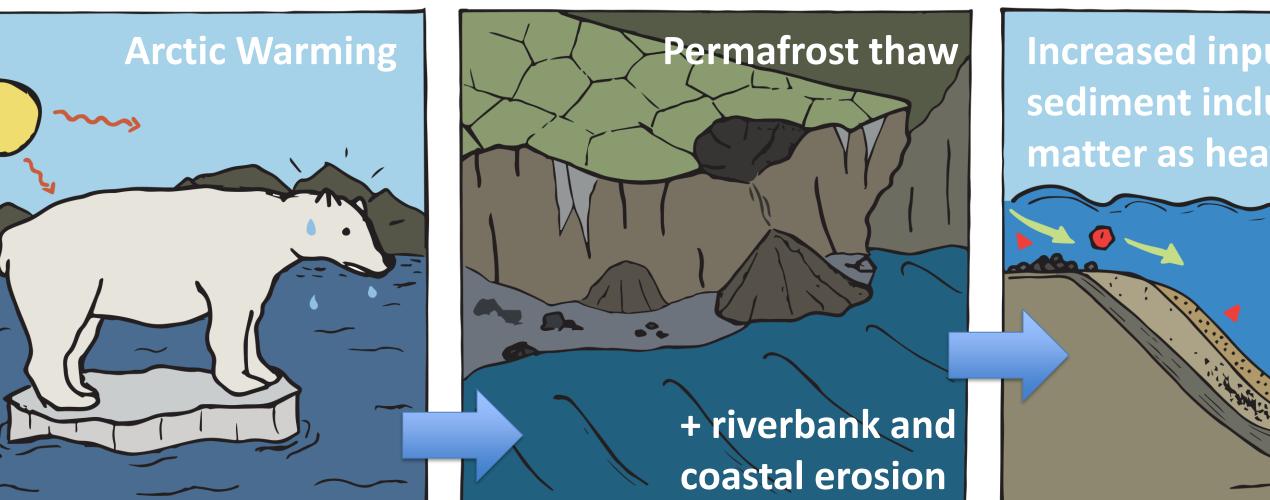
¹Permafrost Research Section, Alfred Wegener Institute Helmholtz Centre for Polar and Marine Research, Potsdam, 14473, Germany; ²Department of Geography and Geology, Paris Lodron University Salzburg, 5020, Austria; ³Department of Analytical Chemistry, Helmholtz-Centre for Environmental Research – UFZ, Leipzig, 04318, Germany; ⁴Institute of Geosciences, University, Leipzig University, Leipzig, 04103, Germany; ⁶Laboratory of Permafrost Landscapes and Laboratory of General Geocryology, Melnikov Permafrost Institute Siberian Branch of the Russian Academy of Sciences, Yakutsk, 677010, Russia

MERCURY IN DEEP ICE-RICH PERMAFROST DEPOSITS

OF SIBERIA

Background

Mercury (Hg) is a natural element from Earth's lithosphere with geogen and anthropogen driven emission and has harmful consequences to neural networks along food chain. Schuster et al. (2018) found a significant amount of Hg in Arctic soils of Alaska (43 \pm 30 μ g kg⁻¹) but a significant data gap for Siberian deposits exists.

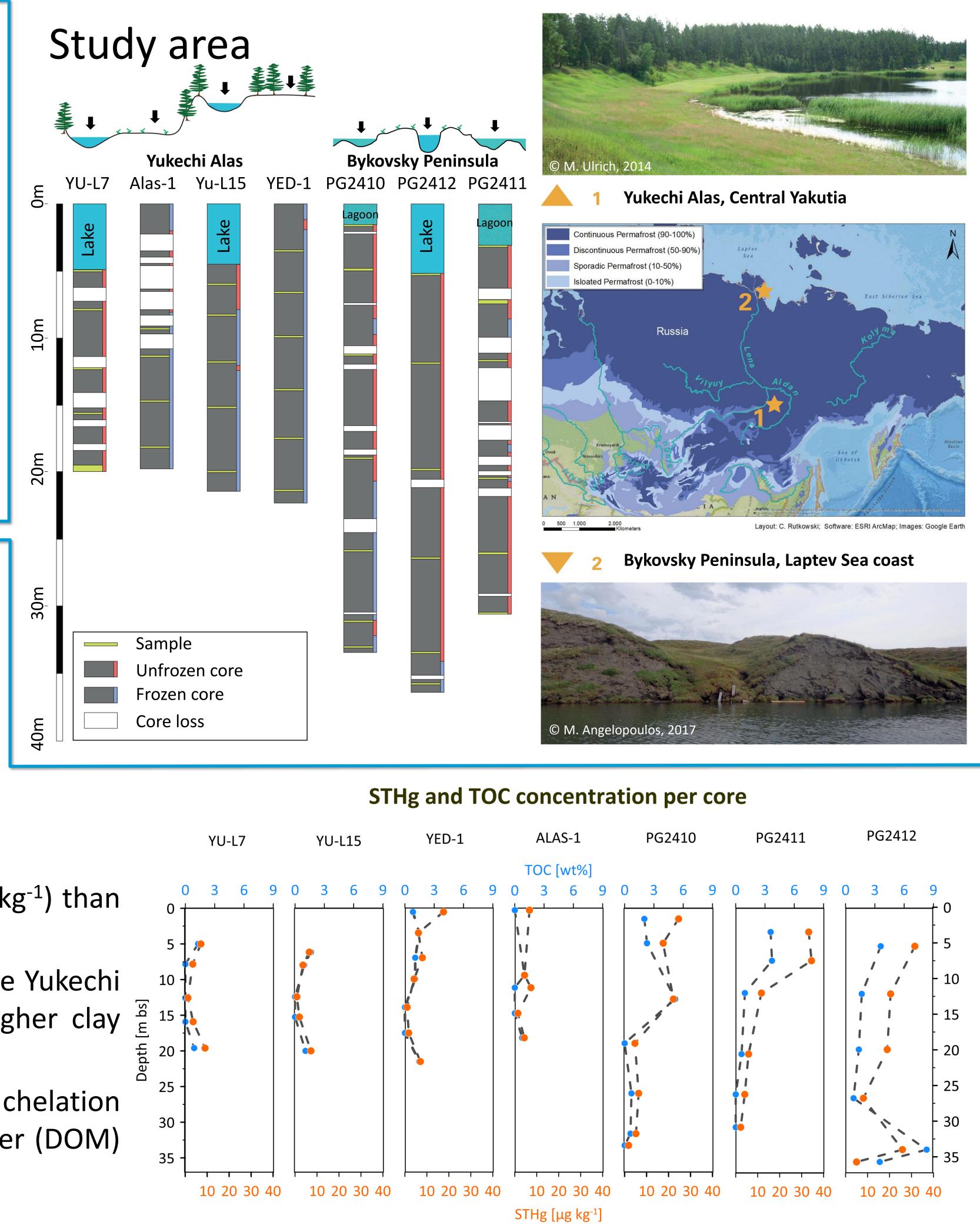


Increased input of sediment including other matter as heavy metals


This study aims to address this gap and to start quantifying the Hg amount in deep ice rich permafrost of north-eastern Siberia.

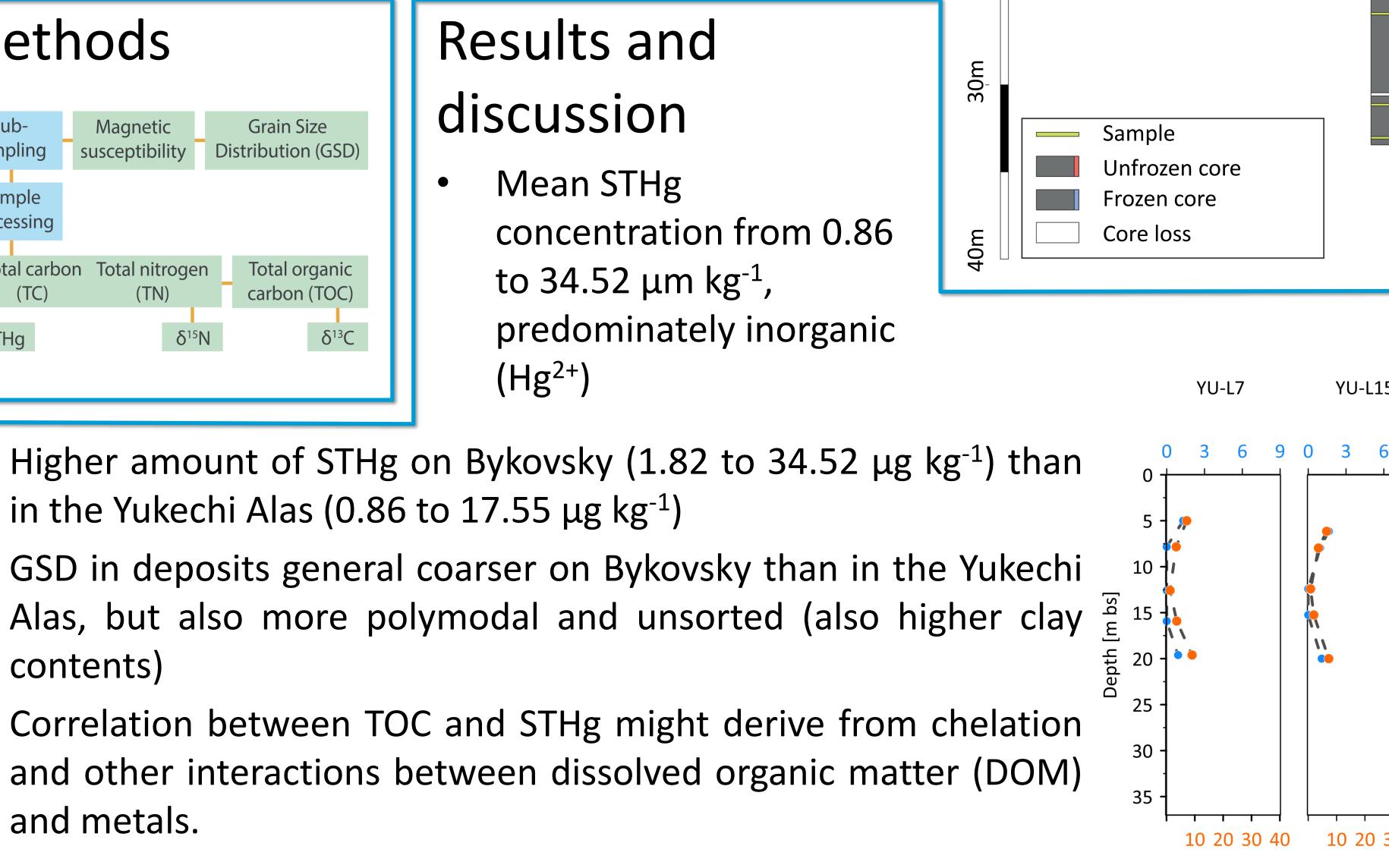
Research questions

- Which difference in soil total mercury (STHg) concentration in deep permafrost soils of the Yedoma domain exists compared to shallow permafrost soil levels?
- 2. How is STHg correlated with grain size, (organic) carbon, nitrogen and magnetic susceptibility?
- How can distinct permafrost landscape features 3. (Pleistocene vs. Holocene, unfrozen zones in the permafrost area vs. deposits of water flooded lagoons) be clearly distinguished in terms of their mercury enrichment?



Methods





Permafrost

2018.

al,

et

Reference: Schuster

Conclusions

contents)

and metals.

- 1. Deep Siberian permafrost deposits (up to 36 m below surface) contain 9.92 μm Hg kg⁻¹ soil in average that might re-enter the global cycle with ongoing thawing, but the amount is not alarming and less than found e.g. in Schuster et al. (2018). EU threshold for contaminated soils is 1.0 - 1.5 mg kg⁻¹.
- 2. The enrichment of STHg is predominantly correlated with GSD, TN and TOC content as well as magnetic susceptibility in this study. There is no correlation between STHg concentration and bulk density, carbon age or organic matter origin.
- 3. The difference in STHg concentration between different permafrost landscape features is not significant but is remarkable between both study areas. This might be well explained by proximity to the ocean and different sedimentation regimes.















AWI Potsdam Jens.Strauss@awi.de Telegrafenberg A45 14473 Potsdam 049 331 2882185