



#### **OSPAR Convention**

The Convention for the Protection of the Marine Environment of the North-East Atlantic (the "OSPAR Convention") was opened for signature at the Ministerial Meeting of the former Oslo and Paris Commissions in Paris on 22 September 1992. The Convention entered into force on 25 March 1998. The Contracting Parties are Belgium, Denmark, the European Union, Finland, France, Germany, Iceland, Ireland, Luxembourg, the Netherlands, Norway, Portugal, Spain, Sweden, Switzerland and the United Kingdom.

#### **Convention OSPAR**

La Convention pour la protection du milieu marin de l'Atlantique du Nord-Est, dite Convention OSPAR, a été ouverte à la signature à la réunion ministérielle des anciennes Commissions d'Oslo et de Paris, à Paris le 22 septembre 1992. La Convention est entrée en vigueur le 25 mars 1998. Les Parties contractantes sont l'Allemagne, la Belgique, le Danemark, l'Espagne, la Finlande, la France, l'Irlande, l'Islande, le Luxembourg, la Norvège, les Pays-Bas, le Portugal, le Royaume- Uni de Grande Bretagne et d'Irlande du Nord, la Suède, la Suisse et l'Union européenne

# **Recommended citation**

de Bettignies T., de Bettignies F., Bartsch I., Bekkby T., Boiffin A., Casado de Amezúa P., Christie H., Edwards H., Fournier N., García A., Gauthier L., Gillham K., Halling C., Harrald M., Hennicke J., Hernández S., Kilnäs M., Martinez B., Mieszkowska N., Moore P., Moy F., Mueller M., Norderhaug K. M., Ó Cadhla O., Parry M., Ramsay K., Robertson M., Russel T., Serrão E., Smale D., Sousa Pinto I., Steen H., Street M., Walday M., Werner T., La Rivière M. (2021). Background Document for Kelp Forests habitat. OSPAR 788/2021, 66 pp. ISBN 978-1-913840-15-0

# Acknowledgements

This report has been prepared by Thibaut de Bettignies, Florian de Bettignies and Marie La Rivière (UMS PatriNat, French Biodiversity Agency/National Museum of Natural History/CNRS), based on an initial proposal from Oceana, with contributions to the drafting or proof-reading from (by alphabetical order) Helena Alvarez, Lena Avellan, Inka Bartsch, Trine Bekkby, Alice Boiffin, Pilar Casado de Amezúa, Hartvig Christie, Hugh Edwards, Nicolas Fournier, Ana García, Laureline Gauthier, Karen Gillham, Christina Halling, Marion Harrald, Janos Hennicke, Sandra Hernández, Anna Karlsson, Maria Kilnäs, Brezo Martínez Díaz-Caneja, Michael McLeod, Barbara Middleton, Nova Mieszkowska, Pippa Moore, Frithjof Moy, Miriam Mueller, Kjell-Magnus Norderhaug, Oliver Ó Cadhla, Megan Parry, Kirsten Ramsay, Morven Robertson, Elisabeth Rosendal, Trudy Russel, Ester Serrão, Dan Smale, Philip Stamp, Andrew Stanger, Isabel Sousa Pinto, Henning Steen, Margaret Street, Mats Walday and Thorsten Werner.

#### OSPAR Commission 2021

# Contents

Bac	kground Document for Kelp Forest habitat	1		
E	xecutive Summary	4		
R	écapitulatif	4		
a)	Threat and link to human activities	5		
b)	Existing management measures	19		
c)	Management needs and actions to be taken by OSPAR	27		
d)	Brief summary of the proposed monitoring system (see appendix 2)	31		
e)	References	31		
f)	Contacts	41		
g)	Overview of contribution made by Contracting Parties	41		
•••	endix 1: Predictions of Kelp Forests distribution in the NE-Atlantic region from Species Distribudes and the NE-Atlantic region from Species Distributes and the NE-Atlantic region from Species and the NE-Atlantic region from Species Distributes and the NE-Atlantic region from Species Distributes and t	ution 43		
Арр	endix 2: Detailed description of the proposed monitoring and assessment strategy	57		
Арр	Appendix 3 : Threats on Kelp Forests habitats in OSPAR region V			

# **Executive Summary**

This Background Document on Kelp Forest habitat has been developed by OSPAR following the inclusion of this species on the OSPAR List of threatened and/or declining species and habitats (<u>OSPAR</u> <u>Agreement 2008-6</u>). The inclusion of the feature on the list was supported by an analysis against the Texel-Faial criteria (<u>OSPAR Agreement 2019-03</u>), as presented in the case report (<u>publication 358/2008</u>). This Background Document provides proposals for action and includes measures that could be taken to improve the conservation status of the species. In agreeing to the publication of this document the OSPAR Contracting Parties have indicated the need to further review these proposals. However, the publication of this background document does not imply any formal endorsement of these proposals by the OSPAR Commission. On the basis of the further review of these proposals, OSPAR will continue its work to ensure the protection of Kelp Forest habitat, where necessary in cooperation with other competent organisations. This background document may be updated to reflect further developments or additional information that become available on the status of the species.

# Récapitulatif

Le présent document de fond sur Les forêts de varechs a été élaboré par OSPAR après l'inclusion de cette espèce dans la Liste OSPAR des espèces et habitats ménacés et/ou en déclin (<u>Accord OSPAR</u> <u>2008-6</u>). L'inclusion de l'espèce à été soutenue par une analyse par rapport aux critères Texel-Faial (<u>Accord OSPAR 2019-03</u>), qui se trouve dans le rapport de cas (<u>publication 358/2008</u>). Ce document fournit des proposition d'actions et des mesures qui pourraient être prises dans le but d'améliorer l'état de conservation de l'espèce. En se mettant d'accord sur la publication de ce document, les Parties Contractantes OSPAR ont indiqué la nécessité de réviser de nouveau ces propositions. La publication de ce document ne signifie pas, par conséquence, que la Commission OSPAR adopte elle-même et à titre formel ces propositions. Après la nouvelle révision de ces propositions, OSPAR poursuivra ses travaux dans le but d'assurer la protection de Les forêts de varechs, le cas échéant avec la coopération d'autres organisations compétentes. Ce document de fond pourra être mis à jour pour tenir compte de nouvelles avancées ou des informations nouvelles qui deviendront disponibles concernant le statut de l'éspèce.

# a) Threat and link to human activities

Table 1: Listed habitats dominating features (from Case Report OSPAR Publication 787/2021)

Region II	Region III	Region IV
<ul> <li>- Alaria esculenta dominated forest: Probability of significant decline - Potentially threatened</li> <li>- Laminaria digitata dominated forest: Probability of significant decline - Potentially threatened</li> <li>- Saccharina latissima dominated forest: Significantly declined - Currently threatened</li> </ul>	<ul> <li>Alaria esculenta dominated forest: Probability of significant decline in the French EEZ - Potentially threatened</li> <li>Laminaria digitata dominated forest: Probability of significant decline in the French EEZ - Potentially threatened</li> </ul>	<ul> <li>Laminaria digitata         <ul> <li>dominated forest: Significantly             declined - Currently             threatened</li> <li>Laminaria hyperborea             dominated forest: Severely             declined - Currently             threatened</li> <li>Laminaria ochroleuca             dominated forest: Severely             declined - Currently             threatened</li> <li>Laminaria ochroleuca             dominated forest: Severely             declined - Currently             threatened</li> <li>Saccharina latissima             dominated forest: Significantly             declined - Currently             threatened</li> <li>Saccorhiza polyschides             dominated forest: Significantly             declined - Currently             threatened</li> </ul> </li> </ul>

The potential synergistic or cumulative effects on Kelp Forests of several pressures interacting at the same place and time are still unknown, but exposition to multiple stressors will surely undermine the resistance and resilience of Kelp Forests contributing to their decline (Strain et al. 2015, Araújo et al. 2016). An increasing body of literature demonstrates the transitions from diverse and complex Kelp Forests to simple turf algae mediated by human activities through geographically disparate abiotic (e.g. warming and eutrophication) and biotic (e.g. herbivory and epiphytism) drivers of Kelp Forests loss (Table 2). The mechanistic understanding of each individual pressure and impacts is detailed in Table 2 below.

Background document on kelp forest habitat

Table 2: Summary of the main threats and impacts to Kelp Forests<sup>1</sup>

Type of pressure <sup>2</sup>	Region II	Region III (French EEZ only)	Region IV
Changes in suspended solids (water clarity)	Dredging for navigational g as deposits of dredged Agriculture [MSFD], Fore [MSFD]. General pressure/threat: turbidity (see turbidity concentrations linked with light availability for Kelp Fo (iii) kelp density (Spilmon photophilic algae, turbidity (Birkett et al. 1998) and h Conversely, an important i because of high light stree Compared to the growing to a lesser extent <i>L. digit</i> conditions), <i>A. esculenta</i> for	activities <sup>3</sup> : <u>Mariculture</u> ( <u>purposes, Dumping of waste</u> <u>materials</u> ), <u>Land reclama</u> <u>stry [MSFD], Industrial us</u> Distribution of Kelp Fore proxies: phytoplankton a kelp abundance) (Burrows 2 prests affect (i) growth, (ii) pl t et al. 2009, Jasper & Hil y then (iv) reduces depth di ence their total surface cov ncrease in water clarity is lik ess and resulting photodan conditions of <i>S. latissima</i> (s <i>ata</i> forests (from wave-exp prests are growing in high wa osed to high turbidity stress	ss or other matter (as well tion - Coastal defence; ses [MSFD], Urban uses sts is strongly linked to nd suspended material 2012). The resulting lower notosynthetic activity and l 2015). Given kelps are stribution of Kelp Forests ver (Eriksson et al. 2002). ely to impact Kelp Forests nages (Díez et al. 2012). sheltered conditions) and posed to more sheltered ave-exposed environment
	Level of threat: - High for <i>S. latissima</i> forests - Medium for <i>L. digitata</i> and <i>A. esculenta</i> forests The increase of coastal waters darkening or "browning" in Norway is an important threat to <i>S. latissima</i> forests (Gundersen et al. 2014). In southeast Norway, higher turbidity led to a severe reduction of <i>S.</i> <i>latissima</i> depth distribution (Rueness & Fredriksen 1991, Moy & Christie 2012). On the coast of France (south of Region II), the increase in turbidity likely due to high river discharge, dredging	Level of threat: Medium Northern and western Brittany waters (France) are usually clear, except for sheltered and very sheltered areas (e.g. rias, estuaries, bays) where turbidity is higher (Derrien-Courtel et al. 2013). <i>L. digitata</i> inhabits exposed sites but can also support more sheltered conditions given water turbidity is low (Raybaud et al. 2013). The increase in turbidity has been reported as one of the potential factors explaining the loss of <i>L. digitata</i> forests in Normandy (south of the region II, border	Level of threat: Low On the Spanish Basque coast (southeast Bay of Biscay), a decrease in water turbidity has been reported, likely due to lower rain resulting in a decrease in land run-off. A substantial increase in light availability may be a stress factor for some kelp species as observed for other macroalgae (Díez et al. 2012, Quintano et al. 2015).

<sup>&</sup>lt;sup>1 1</sup> Additionnal information on threat in OSPAR region V is provided in Appendix 3

<sup>&</sup>lt;sup>2</sup> Pressures list from the OSPAR JAMPS 2014-2023 (OSPAR Agreement 2014-02, Table II), completed with additional climate change related pressures from Garrard & Tyler-Walters, 2020.

<sup>&</sup>lt;sup>3</sup> Human activities listed from the OSPAR JAMP 2014-2023 (OSPAR Agreement 2014-02, Table I), completed with the MFSD list of uses and human activities affecting the marine environment (EU 2017/845, Annex III, Table 2b). Mariculture comprises any type of aquaculture including kelp culture. Climate change is also included as a cause of threat and encapsulates all human activities leading to the different aspects of climate change.

OSPAR Commission 2021

Type of	Region II	Region III (French EEZ	Region IV
pressure <sup>2</sup>	activities and climate- driven modifications in wind regime is highly suspected to be one of the main stressors affecting <i>L. digitata</i> forests. In highly turbid environments, suspension feeders such as mussels can develop extensively (into banks) and outcompete Kelp Forests (Cosson 1999, F. Gevaert pers. comm.). In region II around the Island of Helgoland, an increase in water clarity led to an amelioration of <i>L. hyperborea</i> depth distribution (Pehlke &	only) with region III) (Cosson 1999). The connectivity of <i>L. digitata</i> populations in French region III is impacted by habitat discontinuity (i.e. long sandy beaches) and leads to Kelp Forests isolation (Billot et al. 2003, Valero et al. 2011), making them more prone to additional stress such as increasing turbidity.	
Bartsch 2008).Siltation rate changes (incl. smothering)Cause of threat/human activities: Mariculture (intensive in Region for navigational purposes, Dumping of wastes or other matter deposits of dredged materials), Land reclamation - Coastal defence [MSFD], Forestry [MSFD], Industrial uses [MSFD], Urban uses [MSF General pressure/threat: Operations that lead to an increase in rocky habitats (e.g. dredging activity, land run-off, coastal de detrimental effects on Kelp Forests (Birkett et al. 1998). Siltation c kelp recruitment by covering the substrate and preventing att spores, (ii) affect growth and development of germlings by smo scouring, and (iii) in extreme case reduce photosynthesis activity smothering (Birkett et al. 1998, Pedersen & Snoeijs 2001, Isæus Roleda & Dethleff 2011), likely to cause decline in kelp population Forests growing in sheltered conditions (such as rias, fjords and I subject to a relatively high siltation stress, particularly if changes in and water movement regime are occurring. A. esculenta forests ar high wave-exposed environment and are therefore less exposed to I stress. However, scouring by particles in the water column can impact due to strong hydrodynamism (Birkett et al. 1998).Level of threat:Level of threat:		other matter (as well as astal defence; Agriculture an uses [MSFD].n increase in siltation in f, coastal defence) have B). Siltation can (i) reduce reventing attachment of dings by smothering and nesis activity of adults by 2001, Isæus et al. 2004, selp populations. All Kelp , fjords and bays) can be v if changes in land runoff nta forests are growing in s exposed to high siltation column can have a high 998).Level of threat:	
	<ul> <li>High for <i>S. latissima</i> forests</li> <li>Medium for <i>L. digitata, A. esculenta</i> forests</li> <li>In Norway, an intense increase in area covered by silt caused significant reduction of</li> </ul>	Medium No documented regional specificities, general evaluation of threat applies	MediumNodocumentedregionalspecificities,generalevaluationofthreatapplies

			iment on kelp forest habita
Type of	Region II	Region III (French EEZ	Region IV
pressure <sup>2</sup>		only)	
	bare rocks in some sites		
	(e.g. Moy et al. 2008).		
	The effect of siltation		
	on <i>S. latissima</i> forests is		
	magnified by the shift		
	toward turf algae that		
	intensely trap sediment		
	and limit kelp recovery		
	(Moy & Christie 2012,		
	Christie et al. 2019).		
	In the south of Region II		
	(border of region III), on		
	the French coast,		
	siltation and		
	smothering are		
	reported as possible factors explaining the		
	loss of <i>L. digitata</i> forests		
	(Cosson 1999, Gevaert		
	pers. comm.). The		
	change in		
	sedimentation,		
	enhanced by the		
	extension of mussel		
	banks, limits the		
	recruitment of <i>L</i> .		
	<i>digitata</i> and can		
	increase the		
	competition with the		
	invasive macroalgae		
	Sargassum muticum (Cosson 1999).		
	(COSSOII 1999).		
Penetration	-	tivities: Fisheries, Placemer	
and/or	_	n, Dredging for navigation	
disturbance of		t of cables and pipelines, 1	ourism and recreational
the substrate below the	activities (Trampling).		
surface of the	Level of threat: Low		
seabed,	-	dredging gears (targeting sp	
including		allation of human infrastru	
abrasion		, fragment Kelp Forests an	
		at. This pressure is very un	-
		s or within boulder fields.	-
		<i>digitata, S. latissima</i> ) can essment has been reporte	
		ing recruits could potentially	
	(Tyler-Walters & Arnold 20		aamage keip mulviuuals
Nutrient	Cause of threat/human ac	tivities: Mariculture (intens	ive in Region II), Dumping
enrichment &		(as well as deposits of dredg	
	[MSED] Forestry [MSED]	Industrial uses [MSFD], Urba	an uses [MSFD]

OSPAR Commission 2021

Type of pressure <sup>2</sup>	Region II	Region III (French EEZ only)	Region IV
Organic enrichment	growth but high level of e Eriksson et al. 2002, review impacting Kelp Forests ar development of kelp epip phytoplankton bloom (see of pressures and impacts the term "Eutrophication moderately wave-exposed fjords and bays) and its ef et al. 2015). <i>A. esculenta</i> for where the turnover of s	A minimum level of nutrie nrichment can seriously alte wed in Filbee-Dexter & Wer re usually driven by two m shytes and (ii) an increase i 'Changes in suspended solid of high nutrient enrichmen ". Eutrophication affects k d to sheltered environmen fect is usually reduced in ex- prests are growing in high wa eawater is higher and the e less exposed to over-enric	er kelp development (e.g. nberg 2018). The process nechanisms: (i) the over- n water turbidity due to ds' section). All these sets t can be encapsulated in Kelp Forests primarily in t (i.e. archipelagos, rias, kposed sites (Norderhaug nve-exposed environment e nutrients continuously
	Level of threat:	Level of threat: Low	Level of threat: Medium
	<ul> <li>High for S. latissima forests</li> <li>Medium for L. digitata forests</li> <li>Low for A. esculenta forests</li> <li>Low for A. esculenta forests</li> <li>Excessive nutrient enrichment, often induced by fish farming, sewage discharge and agricultural nutrient run- off (Birkett et al. 1998, Skarbøvik et al. 2017), is responsible for nearshore coastal eutrophication in region II (Cloern 2001). Chronic eutrophication has been identified as one of the main drivers (in combination with climate change) for the replacement of S. latissima forests by filamentous turf algae (Pedersen &amp; Snoeijs 2001, Eriksson et al. 2002, Moy &amp; Christie 2012). The excess in nutrients favoured the growth of filamentous species, including kelp epiphytes, whose heavy fouling can cause kelp mortality (Andersen et al. 2011). S. latissima inhabiting sheltered</li> </ul>	Level of threat: Low Nutrient enrichment leading to eutrophication is reported as relatively low in Region III.	In the north-western part of the Iberian Peninsula the opposite situation occurs because of a reduction in nutrient availability. The change in wind regime weakens the summer upwelling (Sydeman et al. 2014) and the decrease in land run-off leads to an increase in summer seawater stratification and reduction in nutrient availability. Observations and models suggested that low upwelling and poor nutrient conditions are impacting kelp growth and recruitment (Fernández 2011, Assis et al. 2017, Franco et al. 2018).

			iment on keip forest habita
Type of pressure <sup>2</sup>	Region II	Region III (French EEZ only)	Region IV
	environments is particularly impacted by nutrient enrichment.		
Synthetic compound contamination	of wastes or other matter	t <b>ivities</b> : <u>Mariculture (intens)</u> (as well as deposits of dredg) Industrial uses [MSFD], Urba	ed materials); Agriculture
(incl. pesticides, antifoulant, pharmaceuticals)	terrestrial run-off and coar both agricultural and non macroalgae (Cole et al. 199	Kelp Forests are subject stal activities in the coastal -agricultural situations are 99). Therapeutant used in fis e.g. hydrogen peroxide again 019).	fringe. Herbicides used in reported as very toxic to h farming can be harmful
	Level of threat:	Level of threat:	Level of threat: Medium
	<ul> <li>Medium for S. latissima forests</li> <li>Low for L. digitata, A.</li> </ul>	Medium No documented regional specificities, general evaluation of	Pollution has been reported as a highly relevant pressure acting on Kelp Forests
	<i>esculenta</i> forests Juveniles of <i>S. latissima</i> growing near fish farms are highly sensitive to chemicals (Haugland et al. 2019).	threat applies	reduction in the southern Iberian Peninsula (Araújo et al. 2016).
Transition elements and	Cause of threat/human ad uses [MSFD], Urban uses [	ctivities: <u>Mariculture (intens</u> MSFD].	sive in Region II); Industrial
organo-metal (e.g. TBT contamination)	cadmium) are likely to cause concentration in seawater the food chain can also alt Kelp Forests (Birkett et al coatings on the nets to lim discharge and accumulate pollution is known to impa- (Thompson & Burrows 1 <i>esculenta</i> inhabiting respe	: Metals (such as coppe se sub-lethal effects on kelp r (Tyler-Walters 2008). Accu ter predator survival with po . 1998). Copper is used in t nit algal growth (Skarbøvik e ion below the cages (Simp act growth and ontogenic d .984, Brinkhuis & Chung S ctively wave exposed and hi ference of fish farms for mor	species depending on their umulation of metals along ossible top-down effect on fish farming as antifouling et al. 2017), leading to high oson et al. 2013). Copper evelopment of <i>S. latissima</i> 1986). <i>L. digitata</i> and <i>A.</i> ghly exposed areas, will be
	Level of threat:	Level of threat: Low	Level of threat:
	- <b>Medium</b> for <i>S.</i>	No documented	Medium
	<i>latissima</i> forests - <b>Low</b> for <i>L. digitata</i> and <i>A. esculenta</i> forests	regional specificities, general evaluation of threat applies	Pollution impacting Kelp Forests has been reported in the
	Copper discharges from intensive fish farming can impact wild populations of <i>S.</i> <i>latissima</i> in the vicinity.		southern Iberian Peninsula (Araújo et al. 2016).

OSPAR Commission 2021

OSPAR Commissio Type of	Region II	Region III (French EEZ	Region IV
pressure <sup>2</sup>		only)	
Hydrocarbon and PAHCause of threat/human activities: Exploration for and exploitation of oil an and placement and decommissioning of structures for the exploitation of oil gas, Maritime transportation.Level of threat: Low to MediumAccidental oil spill and chronic hydrocarbon discharge can have toxic effect Kelp Forests. Kelp species are little susceptible to direct smothering b 		e can have toxic effects on direct smothering by oil rien & Dixon 1976) but the be algicidal and reduce t et al. 1998). A chronic low <i>digitata</i> in the second and ver after an oil-free season opulations of <i>A. esculenta</i> ntamination than subtidal because most studies were & Pryor 2013). Even if the depends on concentration	
Hydrological process: Water flow changes, emergence regime changes, wave exposure changes	hydrocarbon pollution (Birkett et al. 1998).Cause of threat/human activities: Land reclamation / Coastal defence, Sand and gravel extraction - Exploration and exploitation of deep sea mineral resources, including deep sea mining, Dredging for navigational purposes, Mariculture (intensive in region II), Installations and structures – offshore wind farms and other marine energy developments, Construction or placement of artificial reefs.Level of threat: Low Any alteration of hydrological process (flow rate, emergence regime, wave exposure) can affect Kelp Forests and lead to changes of depositional and		
Introduction or spread of non- indigenous species (NIS)	(intensive in region II), Clin General pressure/threat: invasive macroalgal specie Asparagopsis armata, Cod native kelp species (Ruene 2019, García-Gómez et al. highly variable and site-sp as passengers of change ra esculenta forests inhabit macroalgal invasive specie herbivorous fishes have southern OSPAR regions (	Competition for substratumes, such as <i>Sargassum mut</i> <i>lium fragile</i> and <i>Ruguloptery</i> ss 1989, Jasper & Hill 2015, C 2020). However, the impact ecific, and such species can ather than <i>driver</i> of decline t more exposed sites an es has been reported so far been increasingly reported Franco et al. 2020) with like er temperate reef systems (I	n, light and nutrients with <i>icum, Undaria pinnatifida,</i> <i>ix okamureae</i> is a threat to Casado-Amezúa et al. 2016, of invasive species may be be considered sometimes (Epstein & Smale 2018). <i>A.</i> d no competitions with ar. Tropical populations of d moving north into the ely associated damages to
	Level of threat: - High for <i>L. digitata</i> and <i>S. latissima</i> forests - Low for <i>A. esculenta</i> forests	Level of threat: - Medium for <i>L. digitata</i> forests - Low for <i>A. esculenta</i> forests	Level of threat: High Region IV and particularly the Galician Rías region on the north- western Iberian Peninsula are considered

		Dackgi ouriu uocu	iment on kelp forest habitat	
Type of pressure <sup>2</sup>	Region II	Region III (French EEZ only)	Region IV	
	<i>S. muticum</i> has replaced many Kelp Forests in the south-west of the Region II in France (Cosson 1999). In Denmark, <i>S.</i> <i>muticum</i> invasion was followed by a decrease in abundance of <i>S. latissima</i> (Stæhr et al. 2000). The competition is mainly for space and light (Stæhr et al. 2000). Once established, <i>S. muticum</i> is known to modify hydrodynamics and could lead to an increase in water turbidity and siltation affecting native kelp species (Cosson 1999).	The threat posed by NIS is poorly documented in region III but, according to documented impacts in region IV, it may be amplified in the future for Kelp Forests of region III.	as a hotspot for NIS introduction (Bárbara 2008). Tropical populations of herbivorous fishes are reported to have moved into temperate areas of Portugal and NW Spain due to seawater warming (Franco et al. 2020) and are very likely to damage Kelp Forests (Tuya et al. 2012, Franco et al. 2015, 2017).	
Removal of target species	on Kelp Forests: (i) direct in i.e. reduction in Kelp Fore targeted, i.e. overfishing of fishes that can cause diffe populations. Typically, ove of urchin populations and i 2002, Ling et al. 2009, 202	ctivities: Fisheries Removal of target species can have two kinds of impact mpacts when kelp species are commercially harvested ests; and (ii) indirect impacts when other species are f key predators such as crabs, cods and other predator erent trophic cascades leading to a reduction in kelp erfishing of urchin' predators can result in an outbreak intense grazing pressure on Kelp Forests (Steneck et al 15). Different gears exist for harvesting kelps and the ill depend on the gear used (Marine Scotland 2016).		
	Level of threat: High Overfishing of piscivorous fishes (such as cods) can result in an increase of small fishes predation on mesograzers, that control the development of epiphytes on <i>S.</i> <i>latissima</i> (Moy & Christie 2012). In some cases, overfishing can therefore lead to "pseudo- eutrophication" effect with the overgrown of filamentous algae (e.g. Moksnes et al. 2008,	Level of threat: - High for <i>L. digitata</i> forests - Medium for <i>A.</i> <i>esculenta</i> forests <i>L. digitata</i> wild populations have been commercially harvested in France since the beginning of the 19 <sup>th</sup> . A shift in kelp species composition from <i>L.</i> <i>digitata</i> to <i>S. polyschides</i> can occur after harvesting (Engelen et al. 2011). This replacement could become durable	Level of threat: Medium The harvesting of kelp species increased in NW Iberia in recent years ( <i>L.</i> <i>hyperborea</i> , <i>L.</i> <i>ochroleuca</i> , <i>S. latissima</i> , <i>S. polyschides</i> ) but its intensity and impacts have not been properly assessed (Garcia- Tasende & Peteiro 2015, Casado-Amezúa et al. 2019). Given the climatic refuge area for Kelp Forests and ongoing decline in NW Spain and Portugal, this activity is	

OSPAR Commission 2021

Type of pressure <sup>2</sup>	Region II	Region III (French EEZ only)	Region IV
	led to phase shift from Kelp Forests to "simple barrens" (Hagen 1983, Norderhaug & Christie 2009). Fishing of urchin' predators (e.g. edible crab <i>Cancer Pagurus</i> , cod <i>Gadus morhua</i> ) was recognized as an important threat to Kelp Forests (Fagerli et al. 2014).	region IV (Southern Brittany, border of region III) where a gradual replacement has been reported (S. Derrien- Courtel pers. com., Arzel 1998, Engelen et al. 2011). Concurrent habitat fragmentation and intensive harvesting can exacerbate Kelp Forests decline initiated by climate change (Raybaud et al. 2013), therefore leading to a loss of rare genetic diversity and local adaptations for resilience (Robuchon et al. 2014, King et al. 2019, 2020a). It should be noted that <i>L.</i> <i>hyperborea</i> (considered as "not declining" in region III but in strong regression in France) is harvested by bottom trawling. The two <i>Laminaria</i> fisheries are tightly linked (same vessel but different harvesting gears/timing) and a reduction of <i>L.</i> <i>digitata</i> harvesting could lead to activity report on <i>L. hyperborea</i> . Direct harvesting of <i>A.</i> <i>esculenta</i> is rare but it has recently received commercial interest in UK for food provision as "Sea Vegetables" or "Atlantic Wakame Kelp" (Stamp & Tyler-Walters 2015). No studies report the presence of harvesting in the French EEZ but care should be taken for potential future harvesting activities in trailing edge populations.	limiting the resilience of population to climate change pressure (Borja et al. 2013, Mineur et al. 2015) In the north of Region IV (border region III - south Brittany), <i>L. digitata</i> and <i>L. hyperborea</i> are commercially harvested. Although kelp harvesting is regulated in France to ensure regrowth of kelp stock and technical adaptations are made to limit mitigate impact on associated communities, there are still a lack of knowledge on Kelp Forests resilience after harvesting. In others regions, full recovery of the whole community is still not reached several years following disturbance (Rinde et al. 1992, Christie et al. 1998, Steen et al. 2016).

			Iment on Kelp forest habitat
Type of pressure <sup>2</sup>	Region II	Region III (French EEZ only)	Region IV
Genetic modification	Cause of threat/human activities: <u>Mariculture (kelp culture only).</u> Level of threat: Low to Medium		
and translocation of indigenous species, Introduction of microbial pathogens	Level of threat: Low to Medium The growing interest in kelp aquaculture and the potential areas to develop this activity (Thomas et al. 2019, Broch et al. 2019) could be a threat for natural Kelp Forests if the development of culture is not properly managed. Facilitation of kelp disease, alteration of population genetics and wider alterations to the local physiochemical environment form the potential threats of kelp culture development (Campbell et al. 2019).		
	Cause of threat/human ad	<b>tivities</b> : <u>Climate change.</u>	
Climate Change (Global warming & Marine heatwaves)	considered as a major thr limited growth, reproduct range edge. Increase in affecting rain regime and can have differing effects higher in the north of the or nutrient-enriched wate kelps forests (Moy et al. 20 al. 2017) (see Nutrient en extreme increases in seaw intensity and frequency an South West Australia), hea	Gradual increase in air/ eat to Kelp Forests (lethal e ion and recruitment), not o air temperatures will also subsequent land run-off. Th depending on OSPAR region OSPAR regions) and lead to ers (eutrophication) with bo 008, Fernández 2011, Norde richment & Organic enrichr ater temperature (marine he d can also threaten Kelp Fo twaves led to a complete re minated by tropical and sub	effect and sublethal effect: only at their southernmost have indirect effects by he changes in land run-off ns (lower in the south and o nutrient depleted-waters oth detrimental effects on erhaug et al. 2015, Assis et nent section). Sudden and eatwaves) are increasing in rests. In other regions (e.g. gime shift from temperate
	Level of threat: High	Level of threat: High	Level of threat: High
	In the south of Region II, <i>A. esculenta</i> has shown severe decline in the English Channel during a warm period in the 1950s (Southward et al. 1995). Climate models predict population losses from south-western England (Mieszkowska et al. 2005). <i>A. esculenta</i> does not recruit over 15 °C and the interaction with <i>L.</i> <i>digitata</i> changes along temperature gradient indicating that global warming may also change kelp species interactions (Zacher et al. 2019). In Helgoland, <i>L. digitata</i>	The level of threat of increasing seawater temperature is particularly high in region III where both listed species ( <i>A. esculenta, L. digitata</i> ) are closed to their southernmost distribution limits. Projected habitat models are all indicating severe regional decline or extinction of both species (Mieszkowska et al. 2005, Müller et al. 2009, Raybaud et al. 2013, Araújo et al. 2016, Assis et al. 2018) (Annex 1). However, some Kelp Forests may persist like	L. digitata distribution in Region IV is restricted to southern Brittany. Populations already show signs of maladaptive response and decline in genetic diversity (Oppliger et al. 2014). Seawater temperature models predict that these populations, subjected to strong stratification of water during summer, are at risk of extinction due to increasing temperature (Raybaud et al. 2013, Assis et al. 2018). In southern Brittany, L. hyperborea seems to be
	populations showed a decrease in reproduction	in the Iroise Sea where the Ushant tidal front	gradually replaced by Saccorhiza polyschides

#### OSPAR Commission 2021

ype of Region II essure <sup>2</sup>	ion III (French EEZ only)	Region IV
ype of essure2Region IIduetohig temperature uppermost stands during a severe sum heat stress regenera the year after (Bartso 	ibutes to maintai water durin ner by preventin nern Brittany (L r et al. 2009 ult et al. 2011). Th omenon migh in that northern ata populations in te are currently less ted by temperatur souther lations (Davoult e 011) but they coul nighly impacted in e if the Ushant from ces. lations of <i>L. digitat</i> rittany and south England have lowed tic diversity that hern populations build developed ntageous tation for climat	Engelen et al. 2011). The Iberian Peninsula i one of the most affected areas by climate change in the Atlantic coast o Europe (Belkin 2009) The species <i>L</i> <i>hyperborea</i> , <i>L</i> <i>ochroleuca</i> , <i>S. latissima</i> <i>S. polyschides</i> have undergone range contractions and/o decline in abundance in response to seawate warming along the Iberian Peninsula (Casado-Amezúa et al. 2019). Warming is more pronounced in the eastern Cantabrian Sea t (+ 0.26°C per decade Goikoetxea et al. 2009 compared to othe regions (+ 0.15°C per decade, Gómez-Gesteira et al. 2011). <i>L. hyperborea</i> and <i>S.</i> <i>latissima</i> are now restricted to the north west of the Iberian Peninsula in the Uppe and Lower Rias region (Casado-Amezúa et al. 2019). The warm temperate kelp, <i>L</i> <i>ochroleuca</i> and <i>S.</i> <i>polyschides</i> , are also found in the souther

Type of	Pagion II		
pressure <sup>2</sup>	Region II	Region III (French EEZ only)	Region IV
	See section below "Evaluation of climate change impacts on Kelp Forests distribution using Species Distribution Models (SDM)" for up-to- date Kelp Forests projected distributions.		northern Portugal has been observed to be weaker due to a decrease in favourable winds (Lemos & Pires 2004, Sydeman et al. 2014). This can cause an increase in summer seawater temperature and a decrease of nutrient availability with additive effect on kelp performance (Franco et al. 2018). In addition to local extinction and decline in abundance, the four species have shown a shift into deeper and colder waters with smaller individuals (Martínez et al. 2015, Casado-Amezúa et al. 2019). The increase in temperature can also increase the grazing rate of herbivorous species with higher impact on Kelp Forests (Vergés et al. 2016). The long periods of consecutive summer days with a temperature higher than 20-22°C, which corresponds to survival kelp limits, have increased and have detrimental effect on Kelp Forests (Fernández 2011). Important heatwaves with maximal temperature of 26.5°C and 25.5°C have been experienced in 2003 and 2006 and affected photosynthesis, growth and individual survival of kelp species (Casado- Amezúa et al. 2019).

OSPAR Commission 2021

Type of pressure <sup>2</sup>	Region II	Region III (French EEZ only)	Region IV	
			See section below "Evaluation of climate change impacts on Kelp Forests distribution using SDM" for up-to- date Kelp Forests projected distributions.	
Storms and	Cause of threat/human activities: Climate change.			
waves	Level of threat: Medium			
	An increase in the frequency and intensity of storms caused by climate change is observed and predicted in Europe (Lozano et al. 2004). Severe storms increase breakage and dislodgment of kelp individuals (Filbee-Dexter & Scheibling 2012 de Bettignies et al. 2013), induce mortality (Smale & Vance 2016), may decrease complexity of kelp food web (Byrnes et al. 2011) and can increase turbidity due to sediment resuspension (Birkett et al. 1998). Kelp species inhabiting exposed area are more likely to be impacted by storm pressure.			
Sea-level rise	Cause of threat/human activities: Climate change.			
	Level of threat: Medium			
		d lead to an upward migr wer water (e.g. <i>A. esculen</i> quate substratum is availa	ta and L. digitata) and in	

#### Prediction of climate change impacts on Kelp Forests distribution using Species Distribution Models (RCPs IPCC climatic scenarios for 2090-2100)

Authors: Sandra Hernández, Ana García, Brezo Martínez. Institution: Universidad Rey Juan Carlos, Spain.

**PROJECTIONS.** For methodology and maps, see Appendix 1. Projections showed a contraction of the southern distributional limits of all kelp-forests forming species considered, mainly driven by winter and summer ocean warming, matching to recent evidence of decline in southern Europe (e.g. Casado-Amezúa et al. 2019) and worldwide (e.g. Wernberg et al. 2016). Such projections were increasingly drastic from the RPC2.6 IPCC scenario where hardly any changes were seen, until the RCP8.5 IPCC scenario where the distributional changes were very evident. These projections agree with the previous ones done under the RCP8.5 using similar ecological niche modelling approaches for these species (Assis et al. 2017). Potential refugee areas of benign climatic conditions were projected in the northern coast of the British Islands and Northern Norway. In contrast to the predictions of contraction by physical stress, the colonization of new areas depends on the species been able to disperse and establish in a new community, and thus is largely related to biotic factors not included in SDMs. Thus, projected expansions northwards remain uncertain, whereas contractions are more likely to occur as the climate surpass the species physiological tolerance, as is currently occurring (e.g. SDMs in Martínez et al. 2018).

The distributional changes projected for each species are explained below according to the models based on the intermediate climate change scenarios (RCP4.5 and RCP6.0), which according to the latest studios are the most probable that occur in the future (see Hausfather and Peters 2020):

• Alaria esculenta (Figure A1. A) was projected to disappear from France, southern Ireland and UK, and from some stretches of coast along Iceland (summer and winter warming). The model suggested present-day less favourable conditions in Denmark, Sweden, North Iceland and northern Norway, that may be biased by less presence records in those areas compared to those along the British Islands. Projections suggested persistence along South Iceland, the northern half of the British Islands and Ireland, and most of the coast of Norway, but lower probability of persistence in the south coast facing the North Sea.

• Laminaria digitata (Figure A1. B) was projected to disappear from France with the only exception of Brittany, and some parts of the southern coast of the British Islands. As in *A. esculenta*, the model suggested present-day less favourable conditions in Denmark, North Iceland, and northern Norway, that may be biased by less presence records in those areas compared to those along the British Islands. Persistence and expansion of this species was projected in Norway, Sweden, South Iceland, most of UK, and Ireland.

• *L. hyperborea* (Figure A1. C) was projected to disappear from Portugal, Spain, most part of the French coast, and from some parts of the south-coast of the UK due to the summer and winter warming. The model suggested present-day unfavourable conditions in Germany, Denmark, North Iceland and North Norway, that may be biased by less presence records such areas. Uncolonized areas of potential suitable habitat would appear in northern Norway, which may represent a refugee area, if species dispersal and biotic interactions with the recipient communities allow the species establishment. Ireland, South Iceland and UK would be continuing presenting suitable areas where this species could persist.

• *L. ochroleuca* (Figure A1. D) was projected to disappear from Morocco, Azores Islands and South Spain, and to expand northwards along the whole Ireland and to northern unoccupied

locations of British Islands and France if promoted by biotic conditions. As occurred with the previous species, the present-day model did not consider as favourable parts of the current distribution due to the less presence of records there. This was the case of the Canary Islands where this species only present one record for modelling.

• Saccharina latissima (Figure A1. E) was projected to disappear from Portugal, Spain, most part of the French coast, some areas from the southern coast of the United Kingdom, Germany, Denmark and Sweden. This was related by the SDM to summer and winter warming in the south, plus salinity changes as approaching to the Baltic Sea. Potential refugee areas were suggested in UK, Ireland, Norway and South Iceland.

• Saccorhiza polyschides (Figure A1. F) was projected to disappear from Morocco and southern coasts of Portugal and Spain by means of summer and winter warming in these areas. The model suggested present-day less favourable conditions in Norway where this species is currently present, that may be biased by less presence records in that country. Projections suggested persistence along most of the coast of Portugal, North Spain, France, Belgium, Netherlands, UK, Ireland and some parts of the southern coast of Norway and Iceland.

# b) Existing management measures

Kelp Forests habitats are included in several local, national and regional conservation plans including European directives implementation and Marine Protected Areas management. Such listings serve to highlight the conservation needs of the habitat, but successful protection depends on specific actions that follow. Current management is mostly focused on the direct exploitation of kelps (Meland & Rebours 2012).

#### Legislation and legal protection

The ecological importance of Kelp Forests is such that it is nowadays protected by the European legislation:

#### • Bern Convention:

- Recommendation No. 152 (2011) of the Standing Committee, adopted on 2 December 2011, on Marine Biodiversity and Climate Change.

Laminaria species are listed under paragraph 20 "Accelerate the preparation and implementation of species-specific conservation plans focusing on Bern Convention marine features that may be most vulnerable to climate change, such as species that are known to depend on climate-sensitive habitats, or which already face an elevated risk of local extinction. The following lists are not comprehensive but focus on some species/groups already identified as potentially threatened according to existing knowledge".

Kelp Forests are cited under paragraph 21 "Take conservation measures to protect and restore habitats expected to be most affected by climate change, including in overseas territories, such as lowland coastal areas, beaches, seagrasses, Kelp Forests, mangroves, reefs etc. Focus efforts on species not covered by the Bern Convention but protected under other national or international agreements".

- Appendix I - Strictly protected flora species, status in force since 4 March 2000. *Laminaria ochroleuca* is listed in the Mediterranean.

#### • Habitats Directive : Annex 1 (Directive 92/43/EEC)

Kelp Forests as defined in the Case Report may be included in the following habitat types of Community interest:

- 1170 Reefs
- 1130 Estuaries
- 1150 Coastal lagoons
- 1160 Large shallow inlets and bays

The provisions of the Habitats Directive thus protect Kelp Forests in designated Natura 2000 sites. The conservation status of the 1170 Reefs habitat type in the Marine Atlantic biogeographic region was assessed as *Unfavourable - Bad* (U2) due to several Member states reporting Unfavourable – Bad (U2) for both parameters *Structure and Functions* and *Future Prospects* (EEA, 2019).

#### • Links with the Water Framework Directive & Marine Strategy Framework Directive

Kelp Forests forming species are often considered in the implementation of the **Water Framework Directive** (WFD; Directive 2000/60/EC) as *Biological Quality Element* (*Macroalgae*) to evaluate the biological quality of coastal waters through a dedicated monitoring network. There is a strong link with the secondary criteria D5C7 (*Macrophyte communities*) of the Descriptor 5 (Human-induced eutrophication) of the **Marine Strategy Framework Directive** (MSFD; Directive 2008/56/EC) to evaluate the Good Environmental Status (GES). Kelp Forests can also be considered for the MSFD-GES assessment of *Infralittoral rock and biogenic reef* (listed as MSFD benthic broad habitat types) relating to Descriptor 1 (*Biodiversity*) and 6 (*Sea-floor integrity*). More specifically Kelp Forests can be monitored for the primary Descriptors D6C4 (*extent of loss of the habitat type resulting from anthropogenic pressure*) and D6C5 (*extent of adverse effects from anthropogenic pressure on the condition of the habitat type*).

#### • At the regional level, Kelp Forests are listed in:

- the North-East Atlantic Red List under different habitat types (codes: A3.11, A3.12, A3.15, A3.21, A3.22, A3.31, A3.32) but they are all identified as *Data Deficient*.

- the HELCOM Red List of Baltic Sea biotopes and habitats under "Baltic photic shell gravel dominated by kelp" (code AA.E1C4) as *Near Threatened*.

- the HELCOM Red List of Baltic Sea biotope complexes under "Reefs" (code: 1170) as Vulnerable.

#### • At the national level Kelp Forests are listed in:

In Norway:

- the Norwegian Red List for Habitat (2018) under "*S. latissima* forest in the North Sea south and Skagerrak region" as *Endangered*.

#### In Spain:

- Scientific experts proposed to include the species *L. hyperborea*, *L. ochroleuca*, *S. latissima* and *S. polyschides* in the National Catálogo Español de Especies Amenazadas (CEA) and in the Listado de Especies Silvestres en Régimen de Protección Especial (LESPE) with the status *Endangered* (Casado-Amezúa et al. 2016).

#### • Legislation and legal protection

They exist for kelp harvesting activity and for indirect pressures such as fisheries, aggregate extraction, coastal development, shipping, pollution from agriculture, nutrient run-off and marine aquaculture activities (see dedicated sections below).

#### **Communication and Awareness Raising**

Actions such as outreach programs, public exhibitions, video reports are used to inform the general public and are mainly developed in MPAs. For example in France, the Iroise Marine Natural Park (PNMI listed as OSPAR MPA) built a traveling exhibition for the general public to present the richness and ecosystems services of Kelp Forests under the *VALMER* project (Vanhoutte-Brunier et al. 2016).

Citizen science projects can allow to increase awareness and improve knowledge on Kelp Forests. For example in Europe, the projects *Big Seaweed Search* (UK, Natural History Museum and the Marine Conservation Society, <u>www.bigseaweedsearch.org</u>) and *Coastwatch Europe Seaweed* (Ireland, <u>http://coastwatch.org/europe/seaweed/</u>) involved citizen to understand changes in distribution of seaweeds including kelp species. In the USA, the citizen science project *Floating Forest* (<u>https://blog.floatingforests.org</u>) allows to analyse thousands of images of Kelp Forests mapping to understand changes in kelp cover and environmental drivers.

#### **Monitoring and Assessment**

Monitoring and assessment programs relative to Kelp Forests habitats are mainly associated with state indicators related to European directives (WFD, HD, MSFD), MPAs management and regulation of Kelp Forests harvesting. At the European scale, the Biodiversity Knowledge programme (under EUFP7) gathered distribution data and expert knowledge to assess the status, trends and drivers of Kelp Forests across Europe (Araújo et al. 2016), and was the cornerstone of the present document.

In Norway, only *L. hyperborea* and *S. latissima* have been mapped and monitored. The largest *L. hyperborea* forests have been mapped and identified as part of the National program for mapping of biodiversity - coast (Bekkby et al. 2013). There is no particular monitoring, with the exception of monitoring associated with *L. hyperborea* harvesting (e.g. Steen et al. 2019, Steen 2019, 2020). *S. latissima* forests have only been sporadically mapped by the National program. However, this species dominated forests have been monitored as part of the coastal monitoring program (e.g. Fagerli et al. 2018, Kaurin et al. 2018). The development of spatial model of kelp distribution and its comparison with actual distribution is used to assess kelp disappearance (e.g. Bekkby & Moy 2011).

In the UK, monitoring and assessment of Kelp Forests have been carried out mainly in MPAs (e.g. Lundy SAC, Scilly Island SAC; Axelsson et al. 2014, Vance & Ellis 2016). The MarClim project and the Centre for Environmental Data and Recording (CEDaR) collected data on kelp distribution. In 2020, the MarClim Project intended to include monitoring and assessment of changes of Kelp Forests habitats due to climate change. Metrics have been proposed to assess the condition of kelp habitats (Burrows et al. 2014) which would be used for the assessment of Good Environmental Status (GES) for the UK Marine Strategy, however, further work is currently ongoing (started 2019) to test and refine these metrics to create an operational kelp indicator. Northern Ireland has planned to start mapping Kelp Forests, including citizen science projects.

In France, Kelp Forests are followed under monitoring programs and a sites network along the Atlantic French coast (REBENT-Bretagne, implementation of WFD and MSFD). A quality index of subtidal macroalgae has been developed to assess the ecological status of coastal water : Quality Index of Subtidal Macroalgae (QISubMac, Le Gal & Derrien-Courtel 2015). This indicator is based on several metrics including (mostly related to *L. hyperborea*): depth extension, composition and density of Kelp Forests, composition of associated species (diversity, opportunistic and sensitive species), size of kelp stipe and stipe epiphytes assessment. Additionally, the NATURALG project (de Bettignies et al. in prep.) is merging indicators knowledge from REBENT, WFD and MSFD to propose integrated indicators and pragmatic monitoring methods of Kelp Forests status for the conservation needs of MPAs manager (focus on Natura 2000 sites).

<u>In Germany</u>, regular quantitative monitoring of Kelp Forests takes place for the WFD assessment and for the HELCOM-monitoring program in the Baltic Sea (Wiltshire et al. 2010, Araújo et al. 2016, Kuhlenkamp et al. 2020).

In Spain, several monitoring programs exist under the MSFD in the Spanish Atlantic coast (MSFD, Law 41/2010). In particular, the HB program (Benthic habitats) with several subprograms (rocky subtidal, benthic protected species and human interactions) including Kelp Forests. Monitoring programs derived from the application of the MSFD are complemented with those derived by the WFD. An indicator for the assessment of macroalgae for the WFD, the *Quality of Rocky Bottoms index*, has also been developed (CFR; Guinda et al. 2014).

Other monitoring initiatives are being carried out by Spanish scientific institutions:

- Kelp Forests monitoring in Illas Atlánticas National Park (NW Iberian Peninsula) (BIOCOST group, University of La Coruña, <u>https://cica.udc.gal/en/groups/biologia-costera</u>).

- monitoring of benthic communities in the Basque Country coasts (Bay of Biscay) since 1999 and periodical monitoring of *S. polyschides* around the Iberian coasts (Marine Benthos Research Group, University of Basque Country, <u>https://www.ehu.eus/en/web/bentos/home</u>).

- monitoring of intertidal and subtidal macroalgae in Cantabria (Bay of Biscay) since 2005 to assess their ecological status according to WFD (<u>https://ihcantabria.com/en/</u>).

Spanish scientific experts proposed a standardized protocol of monitoring within a sites network along the Spanish coastline to assess changes in community and conservation status of seaweeds including 4 Kelp Forest-forming species (*L. hyperborea*, *L. ochroleuca*, *S. latissima* and *S. polyschides*). The protocol consists in annual determination of species cover using quadrats and coupling results with abiotic variables (temperature, light, nutrient, waves) (Casado-Amezúa et al. 2016).

<u>In Portugal</u>, few monitoring programs exist since 2010 including transects with video images in the northern region. The project *Sea Forester* (<u>https://ihcantabria.com/en/</u>) will include monitoring program and citizen science to map existing Kelp Forests.

#### **Marine Protected Areas**

Kelp Forests occur in many Marine Protected Areas (MPAs) although sites are rarely designated specifically for this habitat, but rather designated for broader scale habitats that can include Kelp Forests (e.g. Habitats Directive's Annex I habitat types in Natura 2000 sites). Thus, very few management measures specifically target the conservation of Kelp Forests in MPAs.

In Norway, several MPAs of different kinds such as national parks and reserves include Kelp Forests and many of these sites are also designated as OSPAR MPAs. Harvesting of kelp is

restricted to some parts of Norway and is prohibited in the reserves along the coast and in reference areas. 15 of 36 suggested areas, have been protected under the Nature management Act and several of these contain Kelp Forests. There is an ongoing work on white paper for the protection of marine areas. Local areas with Kelp Forests may also be given protection through The Planning and Building act.

In the UK, 77 MPAs are known to include Kelp Forests habitats. These sites are also part of the UK OSPAR MPA network. UK Kelp Forests are protected as a component of Annex I Habitats that are designated within the UK Special Area of Conservation network. Furthermore, Kelp Forests are a designated feature within Marine Conservation Zones (MCZs) under the Marine and Coastal Access Act 2009 in England and Northern Ireland, and within Nature Conservation MPAs in Scotland (where kelp beds are listed as a Priority Marine Feature) under the Marine (Scotland) Act 2010. The habitat is also protected as a component of the lower part of 'Intertidal Rock' in Sites of Special Scientific Interest (SSSIs) in England, Wales and Scotland and in Areas of Special Scientific Interest (ASSIs) in Northern Ireland. Northern Ireland (NI) is currently considering the addition of this habitat to the Priority Marine Feature list for the NI inshore region. Work is ongoing to implement the management measures considered necessary to achieve the conservation objectives of the UK MPA network and to put in place monitoring programmes to detect the measures effectiveness over time.

<u>In France</u>, several MPAs of different kinds (e.g., Marine Natural Park, Natura 2000 sites, Marine Reserves) include kelps forests. Many of these sites are also designated as OSPAR MPAs (<u>http://mpa.ospar.org/home\_ospar</u>). The Iroise Natural Marine Park (part of the OSPAR MPA network) has developed numerous projects to ameliorate knowledge of Kelp Forests, including mapping, regulations of harvesting and pressure-impact studies (see Research and Knowledge generation section).

<u>In Spain</u>, the creation of MPAs is identified by experts as the main effort required for Kelp Forests conservation (Araújo et al. 2016). The designation of a new MPA in the Northwest region of Spain (Galicia) is in discussion in 2020, with a special focus on the conservation of macroalgae and the creation of climatic refugees' area.

<u>In Germany</u>, Kelp Forests in the North Sea occur in the Marine Protected Area at the reef around Helgoland, 60 km off the Wadden Sea coast, but there is no specific program targeting Kelp Forests conservation (Araújo et al. 2016).

#### **Pressures from Human Activities**

#### Management on direct exploitation

Kelp Forests are harvested for industrial purposes along the west coast of Norway, the French Channel coast and west Britany, along some parts of the UK coast (west of Scotland) and Ireland. It is also exploited at smaller scale in Portugal and Spain.

Existing regulations depend on the country, the species targeted, the harvesting technique, and usually involve different tools : licenses or harvesting authorisations, quotas by harvesting zone, individual quotas by boat, harvesting size and fallow periods (Meland & Rebours 2012).

In the UK, kelp harvesting (targeting A. esculenta, L. digitata, L. hyperborea, S. latissima and S. polyschides) and management vary. In Northern Ireland, mechanical harvesting of kelp would

be licensable activity, but no application has been received yet in 2020. In Scotland, a provision in The Scottish Crown Estate Act passed by the Scottish Parliament (21 November 2018, section 15) has made it illegal to mechanically harvest whole kelp plants (if removal would inhibit the regrowth of the individual plant) for commercial purposes. In England, harvesting is not banned outright but, is regulated by the Inshore Fisheries Conservation Authorities (IFCAs). In MPAs, harvesting requires permission by Natural England. Generally, only hand gathering (no mechanical collection) is allowed and both commercial and non-commercial harvesters are required to follow a seaweed harvesting code of conduct. In Wales, there have not been any request yet, in 2020, for large scale/mechanical harvesting of kelp.

In Norway, *L. hyperborea* has been harvested by trawl for alginate extraction since the 1970s, with annual landings of around 150,000 tons. The Norwegian kelp harvesting regulation includes licenses, harvesting authorisations and sector-based management. The kelp management plans are evaluated every fifth year. The coastline where *L. hyperborea* harvesting takes place (between Rogaland to Trøndelag counties on the west coast of Norway) is divided into sectors one nautical mile wide in the north-south direction. The sectors (denoted by a unique number and a letter (A-E indicating harvesting period)) are open to kelp harvesting every fifth year (following a four-year fallow period) in a rotational cycle and arranged in a manner that prevents neighbouring sectors from being harvested in subsequent years. Kelp harvesting is not allowed below 20 meters depth and is also prohibited in the reserves and reference areas along the coast. The harvesting sectors and reference areas are annually monitored by the Institute of Marine Research. Advice regarding the scheduled forthcoming harvest is provided for the management (Directorate of Fisheries) based on the observed restoration status of the kelp assemblages in each sector (Steen 2019, 2020).

In Sweden, commercial harvesting of macroalgae is forbidden in MPAs.

In France, L. digitata (from 40,000 to 60,000 tons per year) and L. hyperborea (from 20,000 to 30,000 tons per year) forests are commercially and mechanically harvested in Brittany. The principal areas of exploitation are located along the North Finistère and within the Molène Archipelago in the Iroise Marine Natural Park (PNMI, an OSPAR MPA), which include the largest Kelp Forests field in Europe. The regulation of kelp harvesting is defined in a specific commission composed of kelp harvesters, government services, scientists and seaweed processing industry representatives. Decisions are validated by the public authorities. The PNMI in which the major part of the exploitation takes place, has mapped Kelp Forests, evaluated the exploitable biomass stock and tracked fishing effort. Harvesting is regulated by licences limiting the number of vessels that all have to be equipped with a Vessel Monitoring System. L. digitata harvesting management includes seasonal restrictions (6 months per year), daily biomass quotas, the assignment of specific restricted collection zone to each vessel and a limited annual harvesting stock to each collection zone. L. hyperborea harvesting regulations also include a rotational setasides with 1/3 of the area that can be exploited for a year and then lied fallow for the following 2 years to allow for stock recovery. The harvesting is organised in mapped grid in which a maximal exploitable stock is determined. Furthermore, some areas are closed to L. hyperborea exploitation for conservation purpose (biodiversity, habitat protection, sensitive species) and cohabitation between fishing professions.

<u>In Spain</u>, kelp harvesting is increasing, particularly in Galicia (NW Iberian Peninsula) with 113 tons harvested in 2013. In the Galician coasts, Law 11/2008 of Galician Fisheries establishes the framework for algae collection within Galician waters. The preparation of management plans is regulated by Decree 153/2019 (in force in all those aspects that do not contradict Law 11/2008).

Management plans for seaweeds collection, are established pluriannual (every three years). This plan constitutes the set of rules and guidelines that will govern the harvesting of seaweeds, establishing also which seaweeds are allowed to be harvested. In 2020, the Fisheries Department of the Autonomous Government of Galicia has approved a research project that aims to evaluate the effectiveness of the current management plans for seaweed harvesting in order to adapt the model to a new paradigm base on the seaweed's biology and through an ecosystem approach. For now, although there are extraction programs, these do not contain specific plans adapted to the situation of the natural populations, and particular biological characteristics of each species (Garcia-Tasende & Peteiro 2015).

#### Management on indirect pressure

The decline of water quality is a major stressor for Kelp Forests habitats. For EU Member States more general measures on water quality management are specified under the EU Water Framework Directive (EC/2000/60) which tackle problems relative to eutrophication, pollution, industry and agriculture run-off, to achieve *Good status* for coastal waters.

Water quality management legislation is also in place in the UK including: the Water Environment (Water Framework Directive) Regulations 2017 in England and Wales, the Water Environment (Water Framework Directive) Regulations (Northern Ireland) 2017 in Northern Ireland and the Water Environment and Water Services (Scotland) Act 2003.

Other management measures protecting benthic habitats such as Kelp Forests may include fisheries byelaws and regulations to manage demersal fishing activities, licensing of activities (such as aggregate extraction, aquaculture, renewable developments, oil and gas activities, coastal development, shipping, etc), decrease the effluent of nutrients, management of pollution from agricultural, energy production, industrial, residential, recreational and marine aquaculture activities.

#### **Research and Knowledge generation**

Many research projects have been conducted on the decline of Kelp Forests in Europe and worldwide (e.g. Krumhansl et al. 2016, Filbee-Dexter & Wernberg 2018, Wernberg et al. 2019, Casado-Amezúa et al. 2019 and references therein).

Additionally, national research projects have been developed in association with kelp harvesters to improve knowledge on harvesting impacts and improve management of harvested Kelp Forests. Such projects include:

- mapping of distribution and biomass of harvested species to help spatial planning (e.g. Bajjouk et al. 2015, van Son et al., 2020).

- assessment of kelp harvesting impact on kelp biomass, the associated biodiversity and the functioning of trophic food webs (e.g., HYPERIMP, SLAMIR and SEPALG projects; (Davoult et al. 2011, Christie et al. 2014, Steen et al. 2016).

- assessment of acoustic signature of kelp harvester vessels to study the impact on marine mammals (Clorennec & Le Provost 2016).

- assessment of ecosystem services provide by Kelp Forests (e.g., VALMER - INTERREG IV, Vanhoutte-Brunier et al. 2016, Norderhaug et al. 2020).

Other knowledge generation projects include, amongst others, genetic monitoring to detect changes in population size and connectivity (e.g. Valero et al. 2011, Robuchon et al. 2014, King et al. 2020), spatial models of distribution (e.g. Bekkby & Moy 2011), the impact of climate changes and other pressures (e.g. Voerman et al. 2013, Norderhaug et al. 2015), the plasticity of kelp species along distribution gradients (e.g. EU-project MARFOR: Monteiro et al. 2019,

Liesner et al. 2020a b, King et al. 2020b) and predicting models of the effects of climate changes (e.g. Assis et al. 2017, Martínez et al. 2018).

In Ireland, research programs are starting in 2020. The research project (*KelpRes*) aims to better understand Kelp Forests' ecology including : surveys, ecology, genetic diversity, resilience, assessment and monitoring of Kelp Forests distribution and "health" (Schoenrock et al. 2020b a).

Research programs conducted on Kelp Forests recovery are numerous and innovative restoration methods are currently under development (for restoration recommendations see Bekkby et al. 2020). Kelp Forests restoration can be based on the improvement of local environmental conditions, such as the level of sediment and nutrients (bottom-up control; e.g. Strain et al. 2015). Other strategies involve the control of urchin population by the creation of MPAs that increase urchin predator populations (Leleu et al. 2012), the direct reintroduction of predators (e.g. Ling et al. 2015) or the removal or killing of urchins (e.g. Sunnset et al. 2010, Sanderson et al. 2016). More active restoration measures have been used to restore local forest loss such as the construction of artificial reefs (e.g. in the USA: Reed et al. 2006), the transplantation of adult or juvenile kelps from a donor site (e.g. in Japan: Unno & Hasegawa 2010; Australia, *Operation Crayweed*) or the out-planting of lab-cultured kelps (e.g. in Norway: *'Green gravels'* Fredriksen et al. 2020). Different *ex-situ* conservation actions (germplasm banks) are under development in Spain.

Several international projects are ongoing in 2020 to increase knowledge on kelp distribution and develop restoration programs. For example, the project *Marine Forests* (<u>https://marineforests</u>), supported by scientists and volunteer citizens, aims to build and maintain an open-source database of seaweeds distribution, including Kelp Forests. The project *Sea Forester* (<u>http://seaforester.org</u>) supports monitoring, Kelp Forests restoration projects and database development of restoration programs in Europe (Portugal) and internationally (e.g. *Green Gravel* project, Australia).

The current high loss rate of entire Kelp Forests and predicted threats from climate warming have recently fostered innovative research into using emerging genetic technologies (e.g. transplantation of stress-tolerant strains), and associated guidelines and decision tools for Kelp Forests restoration (Wood et al. 2019, Layton et al. 2020, Coleman et al. 2020, Eger et al. 2020). These methods have rarely been adapted in the field and have never been tested on Kelp Forests yet, so there is great uncertainty about their effectiveness and the potential risks posed by the transplantation of genetically different organisms. However, the dramatic loss of Kelp Forests for entire areas, such as in the northern Iberian Peninsula, and the difficulty to manage the major threat of climate change in a short and effective delay, leads to a point where such measures should be discussed.

# c) Management needs and actions to be taken by OSPAR

#### **Background considerations**

The most important actions to prevent Kelp Forests loss are:

- a) Protection of the known and likely occurrences (potential adequate areas) of Kelp Forests from further degradation.
- b) Control and treatment of urban, agriculture, industrial and mariculture sewage to reduce the loading with nutrients, organic matter and chemicals.
- c) Regulation of land use to reduce nutrient runoff and siltation due to soil erosion.
- d) Regulation of land reclamation, coastal construction, dredging and dumping activities close to Kelp Forests which can affect hydrological process and sediment deposition.
- e) Regulation of CO<sub>2</sub> emission to address the effects of climate change
- f) Regulation of damaging activities on seabed and kelp species.
- g) Regulation of key predator fisheries such as crabs and cods, whose reduction of populations can cause trophic cascades leading to a reduction in Kelp Forests.
- h)Development of Kelp Forests restoration programs where Kelp Forests locally are disappearing or disappeared.
- i) Development of research project on climatic refuge areas.
- j) Monitoring of Kelp Forests distribution and knowledge acquisition on their ecology to better understand local and global impacts and long-term survival factors.

#### General Recommendations for measures and activities

Active local management of Kelp Forests should be encouraged as evidence shows that local factors play a dominant role in driving Kelp Forests dynamics and their region-specific responses to stressors (Krumhansl et al. 2016, Filbee-Dexter & Wernberg 2018). Furthermore, local and regional stressors are more amenable to management and conservation actions than global stressors (Strain et al. 2015) and the reduction of local pressures is essential to improve the resilience of Kelp Forests.

Pressures induced by climate change such as global warming, increase of marine heatwaves, increase of storms magnitude and frequency are major stressors for Kelp Forests. Management measures to reduce these impacts should include the reduction of CO<sub>2</sub> emission and the development of active restoration projects to increase Kelp Forests resilience. The most important regional pressures include the alteration of water quality (i.e. decrease of water clarity, nutrient and organic enrichment, pollution), increase in siltation rate and introduction of non-indigenous species. Management measures should further regulate the human activities leading to an alteration of Kelp Forests habitats.

Another management measure may be to further regulate commercial harvesting of kelps to ensure the sustainability of natural resources. Measures could include developing alternative "less damaging" methods of harvesting, establishing (longer) fallow periods, limiting harvesting in vulnerable areas, long-term management plans, and controlling substrate removal or physical damage to the habitat, for instance through comprehensive environmental impact assessments (Marine Scotland, 2016). When measures fall outside the remit of OSPAR, OSPAR can communicate an opinion on its concern about these habitats and their biological communities to the relevant bodies. OSPAR could also introduce any relevant supporting measures that fall within its own remit if such measures exist.

Studies have demonstrated that well managed MPAs with high level of protection can be effective at protecting existing Kelp Forests and may also allow for their recovery following

impacts (Halpern & Warner 2002). Management programs could be designated under both national and international levels and measures could directly or indirectly benefit Kelp Forests (Table 3). As Kelp Forests are covered by the EU Habitats Directive and therefore covered in the Natura 2000 sites network across most of the OSPAR area, priority management action could be focused on assessing the ecological coherence of the existing MPAs network for Kelp Forests habitats at the regional level (see EU guidelines for network- and site-criteria for an ecologically coherent network under the HD). If significant gaps are identified management plans could include the designation of new MPAs. As Kelp Forests are mostly included in existing MPAs under broader habitat definition (e.g. "reefs" under the HD) and are rarely specifically targeted by management measures, the implementation of management plans adapted for the conservation and restoration of Kelp Forests should be set up where this habitat is degraded or receding northwards and/or when key threats are identified. This holds also for areas where Kelp Forests disappeared but were known to occur. When management plan and measures exist, the OSPAR Commission should assess their efficiency in protecting Kelp Forests. Given the high level of pressure and threat from seawater warming, a safeguarding strategy of Kelp Forests located in *climatic refuge areas* should be prioritized and such localities included in priority within the MPAs network.

Activities	Legal Basis	Relevant authority
Improvement of management in existing MPAs, Designation of MPAs (national MPAs, Natura 2000 sites, OSPAR MPAs)	National legislation or national legislation in conjunction with the EU Habitat and Birds Directives OSPAR	National ministries/agencies European Community OSPAR MOP
Protection, surveillance and monitoring of MPAs for the habitat	National legislation or national legislation in conjunction with the EU Habitat and Birds Directives	National authorities, provincial authorities, national park administration
Fishing (Territorial waters, EEZ or equivalent)	National legislation or for EU Member States the CFP UN FAO Code of Conduct for Responsible Fisheries, and FAO Compliance Agreement	National ministries/agencies European Community, or the Commission in case of emergency measures FAO
Kelp harvesting	National legislation or for EU Member States the CFP	National ministries/agencies European Community, or the Commission in case of emergency measures
Nutrient reduction	National legislation or national legislation in conjunction with the EU Nitrates Urban Wastewater Directive and the WFD OSPAR: nutrient reduction programmes	European Community OSPAR MOP
Pollution	National legislation	National ministries/agencies

**Table 3**: Competent authorities and their role in the management of Kelp Forests in the OSPARMaritime Area.

	OSPAR	OSPAR MOP
Mineral, petroleum, gas and oil extraction (Legal continental shelf)	UNCLOS	National ministries/agencies under the UNCLOS legal basis
Protection, communication,	OSPAR	Other Organisations
research		OSPAR MOP
Climate change	UNFCCC	UNFCCC COP
		OSPAR MOP

#### Possible recommendations for further measures and activities

Legislation and legal protection

- Enforce the legislation for the protection of the known and likely occurrences of Kelp Forests from further degradation.
- Include A. esculenta, L. digitata, L. hyperborea, L. ochroleuca, S. latissima and S. polyschides forests in the national and European red lists of ecosystems where decline is recognized.
- Explore and extend the use of other policy instruments for the protection of Kelp Forests notably Environmental Impact Assessment (EIA), Strategic Environmental Assessment (SEA), and ocean and coastal planning.

Marine Protected Areas

- Integrate Kelp Forests protection into national and regional MPAs networks, including under the EU Habitats Directive, ensuring adequate representation of Kelp Forests habitats and species.
- Improve and enforce existing management systems where Kelp Forests occur in existing MPAs, to ensure adequate habitat protection.
- Develop relevant and targeted management measures for the specific protection of Kelp Forests.
- Protect areas which have a potential for Kelp Forests recovery and/or which can act as climatic refuge areas.

Pressures from human activities

- Improve and speed-up nutrient reduction (nitrogen and phosphorus compounds) in accordance with EU Directives.
- Limit activities which decrease water transparency and increase siltation rate (e.g. land runoff, coastal reclamation, dredging activity) close to Kelp Forests.
- Dedicate more resources to the study of the impacts of harvesting and mariculture on Kelp Forests functioning and biodiversity, including the risks posed by the spread of NIS and kelp disease.
- Develop a regional approach to reducing the interaction of fishing gear with Kelp Forests in cooperation with fisheries management bodies and ensure the sustainability of such natural resources.
- Improve regulation of fisheries of predators of kelp grazers to avoid the risk of trophic cascade deleterious to Kelp Forests.
- Develop guidelines for responsible and sustainable management of Kelp Forests and associated biota.

Communication and awareness raising

- Raise awareness of the importance of Kelp Forests and their sensitivity to climate change and regional pressures to national authorities and general public.
- Improve the knowledge transfer and communication between local, national and international works on Kelp Forests.
- Improve the coordination of management approaches at the international level.
- Improve international, national and regional exchange of scientific data.

Research and knowledge generation

- Investigate the current and future occurrence and status of Kelp Forests through field surveys and predictive modelling.
- Improve information on population dynamics and genetic diversity (all regions), resilience, ecological status and functionality of Kelp Forests, including their ecosystems services (e.g. coastal protection, carbon storage, nursery ground for commercially valuable species).
- Identify the effect of individual and cumulative pressures, e. g. climate change, on Kelp Forests and assess the cumulative impacts of multiple stressors at local and regional scales.
- Support research on recovery and active restoration of Kelp Forests. These projects could include *in-situ* seeding and transplantation methodologies (e.g. selection of stress-tolerant strains), artificial reef deployment if habitat is destroyed and *ex-situ* conservation methods (e.g. seed banks and cultures).

Monitoring and assessment

• Develop a long-term monitoring and assessment programs within the entire OSPAR geographical range and shared between Contracting Parties with quantitative datasets to address the knowledge gaps in Kelp Forests distribution (including mapping and modelling), ecological state and surrounding abiotic factors.

#### Proposals for actions and measures / Role of OSPAR

It is proposed that the OSPAR Commission should:

- a) Inform the European Commission of OSPAR work to ensure that ongoing work is linked with the Habitat Directive (Natura 2000), Water Framework Directive and the Marine Strategy Framework Directive to avoid duplication of work;
- b) Regularly assess the effectiveness of management plans in place in the OSPAR MPA network regarding Kelp Forests conservation and adapt its recommendation to competent authorities and/or Contracting Parties accordingly;
- c) Agree arrangements, in conjunction with other authorities, for the coordinated implementation of the monitoring and assessment system for Kelp Forests for the OSPAR area, which co-ordinate activities at the national level for data collation, monitoring and management and build on work undertaken under existing mechanism such as biodiversity plan and Natura 2000;
- d) Where management activities are outside the remit of OSPAR, request and advise the relevant authorities of desired conservation actions;
- e) Develop and adopt guidelines for the protection and management of Kelp Forests.

It is proposed that OSPAR recommend that Contracting Parties should:

a) Introduce legislation to protect Kelp Forests;

- b) Designate areas which are important for Kelp Forests as protected areas with management plans that ensure the protection of Kelp Forests under the OSPAR's Marine Protected Area (MPA) program as well as within Natura 2000;
- c) Intensify efforts to reduce discharges and emissions of nutrients and hazardous substances to Kelp Forests into the marine environment in accordance with relevant European Community legislation;
- d) Implement the monitoring and assessment system, in order to complete knowledge base and provide indicator for the state and recovery of the habitat;
- e) Whenever applicable, seek ways and means to broaden the knowledge base on the occurrence of threats to Kelp Forests by gathering additional knowledge from sources such as national planning authorities, environmental impact assessments and post-development monitoring, research institutes, fisheries research, local sea-fisheries committees, commercial and recreational fisheries, Non-governmental organisations (NGOs) and the general public;
- f) Map of distribution and abundance of Kelp Forests for conservation measures purposes;
- g) Promote harvesting reserves and other spatial management tools in Kelp Forests;
- h) Address and minimise adverse impacts on Kelp Forests arising from human activities such as dredging, dumping of wastes and kelp harvesting in waters under its national jurisdiction;
- i) Ensure by appropriate management that any introduction of invasive and/or nonindigenous macroalgae species is avoided through marine aquaculture and marine transportation;
- j) Raise awareness for the importance and maintenance of good ecological conditions of Kelp Forests among relevant management authorities and actors, including industry sectors and the general public;

It is proposed that OSPAR should establish a mechanism by which Contracting Parties report back on the implementation of the above recommendations and the implementation of the monitoring and assessment strategy so that progress can be evaluated in conjunction with the future assessment of habitat status.

# d) Brief summary of the proposed monitoring system (see appendix 2)

Various monitoring programs of Kelp Forests exist in Europe but there is still deficiency in information on Kelp Forests distribution and ecological status, and there is a need of coordination and data exchange. The proposed monitoring system is based on three complementary approaches: (i) long-term monitoring of Kelp Forests distribution and biomass stock, (ii) identification of the main pressures and effectiveness of management measures to reduce them and (iii) fine-scale assessment of kelp populations, individuals and associated biota.

# e) References

Andersen GS, Steen H, Christie H, Fredriksen S, Moy FE (2011) Seasonal patterns of sporophyte growth, fertility, fouling, and mortality of *Saccharina latissima* in Skagerrak, Norway: implications for forest recovery. J Mar Biol 2011:1–8.

Araújo RM, Assis J, Aguillar R, Airoldi L, Bárbara I, Bartsch I, Bekkby T, Christie H, Davoult D, Derrien-Courtel S, Fernandez C, Fredriksen S, Gevaert F, Gundersen H, Le Gal A, Lévêque L,

Mieszkowska N, Norderhaug KM, Oliveira P, Puente A, Rico JM, Rinde E, Schubert H, Strain EM, Valero M, Viard F, Sousa-Pinto I (2016) Status, trends and drivers of Kelp Forests in Europe: an expert assessment. Biodivers Conserv 25:1319–1348.

Arzel P (1998) Les laminaires sur les côtes bretonnes, évolution de l'exploitation et de la flottille de pêche, état actuel et perspectives, Ifremer. Plouzané.

Assis J, Araújo MB, Serrão EA (2018) Projected climate changes threaten ancient refugia of Kelp Forests in the North Atlantic. Glob Change Biol 24:e55–e66.

Assis J, Berecibar E, Claro B, Alberto F, Reed D, Raimondi P, Serrão EA (2017) Major shifts at the range edge of marine forests: the combined effects of climate changes and limited dispersal. Sci Rep 7:44348.

Axelsson M, Dewey S, Wilson J (2014) Isles of Scilly Complex SAC: reef feature condition assessment. Kelp Forest communities and vertical rock: 2013 baseline dive survey. Natural England.

Bajjouk T, Rochette S, Laurans M, Ehrhold A, Hamdi A, Le Niliot P (2015) Multi-approach mapping to help spatial planning and management of the kelp species *L. digitata* and *L. hyperborea*: case study of the Molène Archipelago, Brittany. J Sea Res 100:2–21.

Bárbara I (2008) *Chrysymenia wrightii* (Rhodymeniales, Rhodophyta) a new non-native species for the European Atlantic Coast. Aquat Invasions 3:367–375.

Bartsch I, Vogt J, Pehlke C, Hanelt D (2013) Prevailing sea surface temperatures inhibit summer reproduction of the kelp *Laminaria digitata* at Helgoland (North Sea). J Phycol 49:1061–1073.

Bekkby T, Moy FE (2011) Developing spatial models of sugar kelp (*Saccharina latissima*) potential distribution under natural conditions and areas of its disappearance in Skagerrak. Estuar Coast Shelf Sci 95:477–483.

Bekkby T, Moy FE, Olsen H, Rinde E, Bodvin T, Bøe R, Steen H, Grefsrud ES, Espeland SH, Pedersen A, Jørgensen NM (2013) The Norwegian programme for mapping of marine habitats – providing knowledge and maps for ICZMP. In: *Global Challenges in Integrated Coastal Zone Management*. John Wiley & Sons, Ltd, p 19–30

Bekkby T, Papadopoulou N, Fiorentino D, McOwen CJ, Rinde E, Boström C, Carreiro-Silva M, Linares C, Andersen GS, Bengil EGT, Bilan M, Cebrian E, Cerrano C, Danovaro R, Fagerli CW, Fraschetti S, Gagnon K, Gambi C, Gundersen H, Kipson S, Kotta J, Morato T, Ojaveer H, Ramirez-Llodra E, Smith CJ (2020) Habitat features and their influence on the restoration potential of marine habitats in Europe. Front Mar Sci 7:184.

Belkin IM (2009) Rapid warming of Large Marine Ecosystems. Prog Oceanogr 81:207–213.

Bennett S, Wernberg T, de Bettignies T, Kendrick GA, Anderson RJ, Bolton JJ, Rodgers KL, Shears NT, Leclerc J-C, Lévêque L, Davoult D, Christie HC (2015) Canopy interactions and physical stress gradients in subtidal communities. Ecol Lett 18:677–686.

de Bettignies T, de Bettignies F, Leclerc J-C, Lévèque L, Le Gall L, Thiriet P, Davoult D (in prep.) Subtidal reef indicators along an estuarine gradient.

de Bettignies T, Wernberg T, Lavery PS, Vanderklift MA, Mohring MB (2013) Contrasting mechanisms of dislodgement and erosion contribute to production of kelp detritus. Limnol Oceanogr 58:1680–1688.

Billot C, Engel C, Rousvoal S, Kloareg B, Valero M (2003) Current patterns, habitat discontinuities and population genetic structure: the case of the kelp *Laminaria digitata* in the English Channel. Mar Ecol Prog Ser 253:111–121.

Birkett DA, Maggs CA, Dring MJ, Boaden PJS, Seed R (1998) Infralittoral reef biotopes with kelp species (volume VII). An overview of dynamic and sensitivity characteristics for conservation management of marine SACs. Scottish Association of Marine Sciences (UK Marine SACs Project).

Bokn T (1985) Effects of diesel oil on commercial benthic algae in Norway. International Oil Spill Conference Proceedings 1985:491–496.

Borja Á, Fontán A, Muxika I (2013) Interactions between climatic variables and human pressures upon a macroalgae population: Implications for management. Ocean Coast Manag 76:85–95.

Brinkhuis BH, Chung IK (1986) The effects of copper on the fine structure of the kelp *Laminaria saccharina* (L.) Lamour. Mar Environ Res 19:205–223.

Broch OJ, Alver MO, Bekkby T, Gundersen H, Forbord S, Handå A, Skjermo J, Hancke K (2019) The kelp cultivation potential in coastal and offshore regions of Norway. Front Mar Sci 5:529.

Burrows M (2012) Influences of wave fetch, tidal flow and ocean colour on subtidal rocky communities. Mar Ecol Prog Ser 445:193–207.

Burrows MT, Smale D, O'Connor N, Rein HV, Moore P (2014) Developing indicators of good environmental status for UK kelp habitats. Part 1: developing proposals for potential indicators. SAMS/MBA/QUB/UAber for JNCC, Peterborough.

Byrnes JE, Reed DC, Cardinale BJ, Cavanaugh KC, Holbrook SJ, Schmitt RJ (2011) Climate-driven increases in storm frequency simplify Kelp Forest food webs. Glob Chang Biol 17:2513–2524.

Casado-Amezúa P, Altamirano M, Bárbara I, Bermejo R, Borja Á, Díez I, Gallardo T, Garcia A, Garcia-Tasende M, Gorostiaga JM, Guinda X, Haroun R, Hernández I, Herrera R, Juanes JA, Muxika Í, Peña V, Peteiro C, Puente A, Quintana I, Rodríguez L, Sangil C, Tuya F, Viejo RM, Sansón M, Tuya F, Viejo R, Martínez B (2016) Categorización, según su grado de amenaza, de especies de macrófitos fundadores de bosques y praderas marinas en el atlántico español. University Rey Juan Carlos, Spain.

Casado-Amezúa P, Araújo R, Bárbara I, Bermejo R, Borja Á, Díez I, Fernández C, Gorostiaga JM, Guinda X, Hernández I, Juanes JA, Peña V, Peteiro C, Puente A, Quintana I, Tuya F, Viejo RM, Altamirano M, Gallardo T, Martínez B (2019) Distributional shifts of canopy-forming seaweeds from the Atlantic coast of Southern Europe. Biodivers Conserv 28:1151–1172.

Christie H, Andersen GS, Bekkby T, Fagerli CW, Gitmark JK, Gundersen H, Rinde E (2019) Shifts between sugar kelp and turf algae in Norway: regime shifts or fluctuations between different opportunistic seaweed species? Front Mar Sci 6:72.

Christie H, Fredriksen S, Rinde E (1998) Regrowth of kelp and colonization of epiphyte and fauna community after kelp trawling at the coast of Norway. Hydrobiologia 375:49–58.

Christie H, Gundersen H, Rinde E, Bekkby T (2014) Stortareskog som indikator i «Naturindeks for Norge». Norsk institutt for vannforskning (NIVA).

Cloern J (2001) Our evolving conceptual model of the coastal eutrophication problem. Mar Ecol Prog Ser 210:223–253.

Clorennec D, Le Provost G (2016) Caractérisation des bruits sous-marins d'un navire goémonier à peigne dans le Parc naturel marin d'Iroise. Quiet-Oceans.

Cole S, Codling ID, Parr W, Zabel T (1999) Guidelines for managing water quality impacts within UK European Marine sites. Natura 2000 report prepared for the UK Marine SACs Project. Water Research Council, Swindon.

Coleman MA, Wood G, Filbee-Dexter K, Minne AJP, Goold HD, Vergés A, Marzinelli EM, Steinberg PD, Wernberg T (2020) Restore or redefine: future trajectories for restoration. Front Mar Sci 7:237.

Cosson J (1999) Sur la disparition progressive de *Laminaria digitata* sur les côtes du Calvados (France). Cryptogamie algologie 20:35–42.

Davoult D, Engel CR, Arzel P, Knoch D, Laurans M (2011) Environmental factors and commercial harvesting: exploring possible links behind the decline of the kelp *Laminaria digitata* in Brittany, France. Cah Biol Mar 52:429–434.

Derrien-Courtel S, Le Gal A, Grall J (2013) Regional-scale analysis of subtidal rocky shore community. Helgol Mar Res 67:697–712.

Díez I, Muguerza N, Santolaria A, Ganzedo U, Gorostiaga JM (2012) Seaweed assemblage changes in the eastern Cantabrian Sea and their potential relationship to climate change. Estuar Coast Shelf Sci 99:108–120.

EEA (2019) Conservation status of habitat types and species: datasets from Article 17, Habitats Directive 92/43/EEC reporting. Prod-ID: DAT-15-en Created 19 Oct 202 - https://www.eea.europa.eu/data-and-maps/data/article-17-database-habitats-directive-92-43-eec-2. Consulted 09 Dec. 2020

Eger AM, Verges A, Choi CG, Christie H, Coleman MA, Fagerli CW, Fujita D, Hasegawa M, Kim JH, Mayer-Pinto M, Reed DC, Steinberg P, Marzinelli E (2020) Financial and institutional support are important for large-scale Kelp Forest restoration. EcoEvoRXiv [Preprint].

Engelen AH, Lévèque L, Destombe C, Valero M (2011) Spatial and temporal patterns of recovery of low intertidal *Laminaria digitata* after experimental spring and autumn removal. Cah Biol Mar 52:441–453.

Epstein G, Smale DA (2018) Environmental and ecological factors influencing the spillover of the non-native kelp, *Undaria pinnatifida*, from marinas into natural rocky reef communities. Biol Invasions 20:1049–1072.

Eriksson BK, Johansson G, Snoeijs P (2002) Long-term changes in the macroalgal vegetation of the inner Gullmar Fjord, Swedish Skagerrak coast. J Phycol 38:284–296.

Eriksson BK, Ljunggren L, Sandström A, Johansson G, Mattila J, Rubach A, Råberg S, Snickars M (2009) Declines in predatory fish promote bloom-forming macroalgae. Ecol Appl 19:1975–1988.

Fagerli C, Norderhaug K, Christie H, Pedersen M, Fredriksen S (2014) Predators of the destructive sea urchin *Strongylocentrotus droebachiensis* on the Norwegian coast. Mar Ecol Prog Ser 502:207–218.

Fagerli CW, Trannum HC, Staalstrøm A, Eikrem W, Gitmark J, Marty S, Sørensen K (2018) ØKOKYST – delprogram Skagerrak Årsrapport 2018. Norsk institutt for vannforskning (NIVA).

Fernández C (2011) The retreat of large brown seaweeds on the north coast of Spain: the case of *Saccorhiza polyschides*. Eur J Phycol 46:352–360.

Filbee-Dexter K, Scheibling R (2012) Hurricane-mediated defoliation of kelp beds and pulsed delivery of kelp detritus to offshore sedimentary habitats. Mar Ecol Prog Ser 455:51–64.

Filbee-Dexter K, Wernberg T (2018) Rise of turfs: a new battlefront for globally declining Kelp Forests. BioScience 68:64–76.

Franco JN, Arenas F, Sousa-Pinto I, de los Santos CB (2020) Snapshot of macroalgae and fish assemblages in temperate reefs in the southern European Atlantic ecoregion. Diversity 12:26.

Franco JN, Tuya F, Bertocci I, Rodríguez L, Martínez B, Sousa-Pinto I, Arenas F (2018) The 'golden kelp' *Laminaria ochroleuca* under global change: integrating multiple eco-physiological responses with species distribution models. J Ecol 106:47–58.

Franco JN, Wernberg T, Bertocci I, Duarte P, Jacinto D, Vasco-Rodrigues N, Tuya F (2015) Herbivory drives kelp recruits into 'hiding' in a warm ocean climate. Mar Ecol Prog Ser 536:1–9.

Franco JN, Wernberg T, Bertocci I, Jacinto D, Maranhão P, Pereira T, Martinez B, Arenas F, Sousa-Pinto I, Tuya F (2017) Modulation of different kelp life stages by herbivory: compensatory growth versus population decimation. Mar Biol 164:164.

Fredriksen S, Filbee-Dexter K, Norderhaug KM, Steen H, Bodvin T, Coleman MA, Moy F, Wernberg T (2020) Green gravel: a novel restoration tool to combat Kelp Forest decline. Sci Rep 10:3983.

García-Gómez JC, Sempere-Valverde J, González AR, Martínez-Chacón M, Olaya-Ponzone L, Sánchez-Moyano E, Ostalé-Valriberas E, Megina C (2020) From exotic to invasive in record time: the extreme impact of *Rugulopteryx okamurae* (Dictyotales, Ochrophyta) in the strait of Gibraltar. Sci Total Environ 704:135408.

Garcia-Tasende M, Peteiro C (2015) Explotación de las macroalgas marinas: Galicia como caso de estudio hacia una gestión sostenible de los recursos. Revista Ambienta 111:116–132.

Garrard S.L., Tyler-Walters H (2020). Habitat (biotope) sensitivity assessments for climate change pressures. Report from the Marine Life Information Network, to Dept. for Environment, Food and Rural Affairs (Defra) & Joint Nature Conservation Committee (JNCC). *Marine Biological Association of the United Kingdom, Plymouth,* 21 pp.Goikoetxea N, Borja Á, Fontán A, González M, Valencia V (2009) Trends and anomalies in sea-surface temperature, observed over the last 60 years, within the southeastern Bay of Biscay. Cont Shelf Res 29:1060–1069.

Gómez-Gesteira M, Gimeno L, deCastro M, Lorenzo M, Alvarez I, Nieto R, Taboada J, Crespo A, Ramos A, Iglesias I, Gómez-Gesteira J, Santo F, Barriopedro D, Trigo I (2011) The state of climate in NW Iberia. Clim Res 48:109–144.

Guinda X, Gracia A, Puente A, Juanes JA, Rzhanov Y, Mayer L (2014) Application of landscape mosaics for the assessment of subtidal macroalgae communities using the CFR index. Deep Sea Research Part II: Topical Studies in Oceanography 106:207–215.

Gundersen H, Norderhaug KM, Christie HC, Moy FE, Hjermann DØ, Vedal J, Ledang AB, Gitmark JK, Walday M (2014) Tallknusing av sukkertaredata. Norsk institutt for vannforskning (NIVA).

Hagen NT (1983) Destructive grazing of kelp beds by sea urchins in Vestfjorden, northern Norway. Sarsia 68:177–190.

Halpern BS, Warner RR (2002) Marine reserves have rapid and lasting effects. Ecol Lett 5:361–366.

Haugland B, Rastrick S, Agnalt A, Husa V, Kutti T, Samuelsen O (2019) Mortality and reduced photosynthetic performance in sugar kelp *Saccharina latissima* caused by the salmon-lice therapeutant hydrogen peroxide. Aquacult Environ Interact 11:1–17.

Isæus M, Malm T, Persson S, Svensson A (2004) Effects of filamentous algae and sediment on recruitment and survival of *Fucus serratus* (Phaeophyceae) juveniles in the eutrophic Baltic Sea. Eur J Phycol 39:301–307.

Jasper C, Hill JM (2015) [*Laminaria digitata*] on moderately exposed sublittoral fringe bedrock. In: *Marine Life Information Network: biology and sensitivity key information reviews*, Tyler-Walters H. and Hiscock K. Plymouth: Marine Biological Association of the United Kingdom, p 29 Kaurin MM, Dybvik E, Vidgren H, Helland A (2018) ØKOKYST – delprogram Nordsjøen Sør. Årsrapport 2018. Rambøll Norge.

King NG, McKeown NJ, Smale DA, Bradbury S, Stamp T, Jüterbock A, Egilsdóttir H, Groves EA, Moore PJ (2020a) Hierarchical genetic structuring in the cool boreal kelp, *Laminaria digitata*: implications for conservation and management. ICES J Mar Sci fsaa055.

King NG, McKeown NJ, Smale DA, Wilcockson DC, Hoelters L, Groves EA, Stamp T, Moore PJ (2019) Evidence for different thermal ecotypes in range centre and trailing edge kelp populations. J Exp Mar Biol Ecol 514–515:10–17.

King NG, Moore PJ, Pessarrodona A, Burrows MT, Porter J, Bue M, Smale DA (2020b) Ecological performance differs between range centre and trailing edge populations of a cold-water kelp: implications for estimating net primary productivity. Mar Biol 167:137.

Krumhansl KA, Okamoto DK, Rassweiler A, Novak M, Bolton JJ, Cavanaugh KC, Connell SD, Johnson CR, Konar B, Ling SD, Micheli F, Norderhaug KM, Pérez-Matus A, Sousa-Pinto I, Reed DC, Salomon AK, Shears NT, Wernberg T, Anderson RJ, Barrett NS, Buschmann AH, Carr MH, Caselle JE, Derrien-Courtel S, Edgar GJ, Edwards M, Estes JA, Goodwin C, Kenner MC, Kushner DJ, Moy FE, Nunn J, Steneck RS, Vásquez J, Watson J, Witman JD, Byrnes JEK (2016) Global patterns of Kelp Forest change over the past half-century. Proc Natl Acad Sci USA 113:13785–13790.

Kuhlenkamp R, Kind B, Schubert P, Bartsch I (2020) Water Framework Directive Monitoring 2017-2020. Component Macrophytobenthos N5 Helgoland. EQR Evaluation 2017-2019. Final Report. MMH-Report 33 to the State Agency for Agriculture, Environment and Rural Areas (LLUR-SH). Alfred-Wegener Institute for Polar and Marine Research.

Layton C, Coleman MA, Marzinelli EM, Steinberg PD, Swearer SE, Vergés A, Wernberg T, Johnson CR (2020) Kelp Forest restoration in Australia. Front Mar Sci 7:74.

Le Boyer A, Cambon G, Daniault N, Herbette S, Le Cann B, Marie L, Morin P (2009) Observations of the Ushant tidal front in September 2007. Cont Shelf Res 29:1026–1037.

Le Gal A, Derrien-Courtel S (2015) Quality Index of Subtidal Macroalgae (QISubMac): A suitable tool for ecological quality status assessment under the scope of the European Water Framework Directive. Mar Pollut Bull 101:334–348.

Leleu K, Remy-Zephir B, Grace R, Costello MJ (2012) Mapping habitats in a marine reserve showed how a 30-year trophic cascade altered ecosystem structure. Biol Conserv 155:193–201.

Lemos RT, Pires HO (2004) The upwelling regime off the West Portuguese Coast, 1941-2000. Int J Climatol 24:511–524.

Lewis M, Pryor R (2013) Toxicities of oils, dispersants and dispersed oils to algae and aquatic plants: review and database value to resource sustainability. Environ Pollut 180:345–367.

Liesner D, Fouqueau L, Valero M, Roleda MY, Pearson GA, Bischof K, Valentin K, Bartsch I (2020a) Heat stress responses and population genetics of the kelp Laminaria digitata (Phaeophyceae) across latitudes reveal differentiation among North Atlantic populations. Ecol Evol:34.

Liesner D, Shama LNS, Diehl N, Valentin K, Bartsch I (2020b) Thermal plasticity of the kelp *Laminaria digitata* (Phaeophyceae) across life cycle stages reveals the importance of cold seasons for marine forests. Front Mar Sci 7:456.

Lima FP, Ribeiro PA, Queiroz N, Hawkins SJ, Santos AM (2007) Do distributional shifts of northern and southern species of algae match the warming pattern? Glob Change Biol 13:2592–2604.

Ling SD, Johnson CR, Frusher SD, Ridgway KR (2009) Overfishing reduces resilience of kelp beds to climate-driven catastrophic phase shift. Proc Natl Acad Sci U S A 106:22341–22345.

Ling SD, Scheibling RE, Rassweiler A, Johnson CR, Shears N, Connell SD, Salomon AK, Norderhaug KM, Pérez-Matus A, Hernández JC, Clemente S, Blamey LK, Hereu B, Ballesteros E, Sala E, Garrabou J, Cebrian E, Zabala M, Fujita D, Johnson LE (2015) Global regime shift dynamics of catastrophic sea urchin overgrazing. Philosophical Transactions of the Royal Society B: Biological Sciences 370:20130269.

Lozano I, Devoy RJN, May W, Andersen U (2004) Storminess and vulnerability along the Atlantic coastlines of Europe: analysis of storm records and of a greenhouse gases induced climate scenario. Mar Biol 210:205–225.

Marine Scotland (2016) Wild Seaweed Harvesting: Strategic Environmental Assessment Environmental Report. Scottish Government.

Martínez B, Afonso-Carrillo J, Anadón R, Araújo R, Arenas F, Arrontes J, Bárbara I, Borja A, Díez I, Duarte L (2015) Regresión de las algas marinas en la costa atlántica de la Península Ibérica y en las Islas Canarias por efecto del cambio climático. ALGAS, Boletin Informativo Sociedad Espanola Ficologia 49:5–12.

Martínez B, Radford B, Thomsen MS, Connell SD, Carreño F, Bradshaw CJA, Fordham DA, Russell BD, Gurgel CFD, Wernberg T (2018) Distribution models predict large contractions of habitatforming seaweeds in response to ocean warming. Divers Distrib 24:1350–1366.

Martins N, Pearson GA, Bernard J, Serrão EA, Bartsch I (2020) Thermal traits for reproduction and recruitment differ between Arctic and Atlantic kelp Laminaria digitata. PLoS ONE 15:e0235388.

Martins N, Tanttu H, Pearson GA, Serrão EA, Bartsch I (2017) Interactions of daylength, temperature and nutrients affect thresholds for life stage transitions in the kelp Laminaria digitata (Phaeophyceae). Bot Mar 60.

Meland M, Rebours C (2012) Introduction to the management and regulation of Norwegian seaweed industry. Bioforsk Fokus 7:275–277.

Mieszkowska N, Leaper R, Moore P, Kendall MA, Burrows MT, Lear D, Poloczanska E, Moschella PS, Thompson RC, Herbert RJ, Laffoley D, Baxter J, Southward AJ (2005) Marine biodiversity and climate change (MarClim). Assessing and predicting the influence of climatic change using intertidal rocky shore biota. Final report for United Kingdom funders. Marine Biological Association of the U. K., UK.

Mineur F, Arenas F, Assis J, Davies AJ, Engelen AH, Fernandes F, Malta E, Thibaut T, Van Nguyen T, Vaz-Pinto F, Vranken S, Serrão EA, De Clerck O (2015) European seaweeds under pressure: consequences for communities and ecosystem functioning. J Sea Res 98:91–108.

Moksnes P-O, Gullström M, Tryman K, Baden S (2008) Trophic cascades in a temperate seagrass community. Oikos 117:763–777.

Monteiro CMM, Li H, Bischof K, Bartsch I, Valentin KU, Corre E, Collén J, Harms L, Glöckner G, Heinrich S (2019) Is geographical variation driving the transcriptomic responses to multiple stressors in the kelp Saccharina latissima? BMC Plant Biol 19:513.

Moy F, Christie H, Stten H, Stålnacke P, Aksnes D, Alve E, Aure J, Bekkby T, Fredriksen S, Gitmark J, Hackett B, Magnusson J, Pengerud A, Sjøtun K, Sørensen K, Tveiten L, Øygarden L, Åsen PA (2008) Sluttrapport fra Sukkertareprosjektet 2005-2008. Final report from the Sugar Kelp Project 2005-2008. Norsk institutt for vannforskning (NIVA).

Moy FE, Christie H (2012) Large-scale shift from sugar kelp (*Saccharina latissima*) to ephemeral algae along the south and west coast of Norway. Mar Biol Res 8:309–321.

Müller R, Laepple T, Bartsch I, Wiencke C (2009) Impact of oceanic warming on the distribution of seaweeds in polar and cold-temperate waters. Bot Mar 52:617–638.

Norderhaug KM, Christie HC (2009) Sea urchin grazing and kelp re-vegetation in the NE Atlantic. Marine Biology Research 5:515–528.

Norderhaug KM, Gundersen H, Pedersen A, Moy F, Green N, Walday M, Gitmark J, Ledang A, Bjerkeng B, Hjermann D, Trannum H (2015) Effects of climate and eutrophication on the diversity of hard bottom communities on the Skagerrak coast 1990-2010. Mar Ecol Prog Ser 530:29–46.

Norderhaug KM, Filbee-Dexter K, Freitas C, Christensen L, Mellerud I, Thormas J, van Son T, Moy F, Vázquez Alonso M, Steen H. 2020 Ecosystem-level effects of large-scale disturbance in Kelp Forests. Submitted Mar Ecol Prog Ser. Mar Ecol Prog Ser: ITRSav4.O'Brien PY, Dixon PS (1976) The effects of oils and oil components on algae: a review. Br Phycol J 11:115–142.

Oppliger LV, von Dassow P, Bouchemousse S, Robuchon M, Valero M, Correa JA, Mauger S, Destombe C (2014) Alteration of sexual reproduction and genetic diversity in the kelp species *Laminaria digitata* at the southern limit of its range. PLoS ONE 9:e102518.

Pedersen M, Snoeijs P (2001) Patterns of macroalgal diversity, community composition and long-term changes along the Swedish west coast. Hydrobiologia 459:83–102.

Pehlke C, Bartsch I (2008) Changes in depth distribution and biomass of sublittoral seaweeds at Helgoland (North Sea) between 1970 and 2005. Clim Res 37:135–147.

Quintano E, Díez I, Muguerza N, Santolaria A, Gorostiaga JM (2015) Epiphytic flora on *Gelidium corneum* (Rhodophyta: Gelidiales) in relation to wave exposure and depth. Sci Mar 79:479–486.

Raybaud V, Beaugrand G, Goberville E, Delebecq G, Destombe C, Valero M, Davoult D, Morin P, Gevaert F (2013) Decline in Kelp in West Europe and Climate. PLoS ONE 8:e66044.

Reed DC, Schroeter SC, Huang D, Anderson TW, Ambrose RF (2006) Quantitative assessment of different artificial reef designs in mitigating losses to Kelp Forest fishes. Bull Mar Sci 78:133–150.

Rinde E, Christie H, Fagerli CW, Bekkby T, Gundersen H, Norderhaug KM, Hjermann DØ (2014) The influence of physical factors on kelp and sea urchin distribution in previously and still grazed areas in the NE Atlantic. PLoS ONE 9:e100222.

Rinde E, Christie H, Fredriksen S, Sivertsen A (1992) Økologiske konsekvenser av taretråling: Betydning av tareskogens struktur for forekomst av hapterfauna, bunn-fauna og epifytter. Norsk institutt for naturforskning (NINA).

Robuchon M, Le Gall L, Mauger S, Valero M (2014) Contrasting genetic diversity patterns in two sister kelp species co-distributed along the coast of Brittany, France. Mol Ecol 23:2669–2685.

Roleda MY, Dethleff D (2011) Storm-generated sediment deposition on rocky shores: Simulating burial effects on the physiology and morphology of *Saccharina latissima* sporophytes. Mar Biol Res 7:213–223.

Rueness J (1989) *Sargassum muticum* and other introduced Japanese macroalgae: biological pollution of European coasts. Mar Pollut Bull 20:173–176.

Rueness J, Fredriksen S (1991) An assessment of possible pollution effects on the benthic algae of the outer Oslofjord, Norway. Oebalia 17:223–235.

Sanderson JC, Ling SD, Dominguez JG, Johnson CR (2016) Limited effectiveness of divers to mitigate 'barrens' formation by culling sea urchins while fishing for abalone. Mar Freshw Res 67:84–95.

Schoenrock KM, Chan KM, O'Callaghan T, O'Callaghan R, Golden A, Krueger-Hadfield SA, Power AM (2020a) A review of subtidal Kelp Forests in Ireland: from first descriptions to new habitat monitoring techniques. Ecol Evol 00:1–14.

Schoenrock KM, O' Connor AM, Mauger S, Valero M, Neiva J, Serrão EÁ, Krueger-Hadfield SA (2020b) Genetic diversity of a marine foundation species, *Laminaria hyperborea* (Gunnerus) Foslie, along the coast of Ireland. Eur J Phycol 00:1–17.

Simpson SL, Spadaro DA, O'Brien D (2013) Incorporating bioavailability into management limits for copper in sediments contaminated by antifouling paint used in aquaculture. Chemosphere 93:2499–2506.

Skarbøvik E, Allan I, Sample JE, Greipsland I, Selvik JR, Schancke LB, Beldring S, St\aalnacke P, Kaste  $\emptyset$  (2017) Riverine inputs and direct discharges to Norwegian coastal waters - 2016. Norwegian Institute for Water Research (NIVA).

Smale DA, Vance T (2016) Climate-driven shifts in species' distributions may exacerbate the impacts of storm disturbances on North-east Atlantic Kelp Forests. Mar Freshw Res 67:65–74.

Southward AJ, Hawkins SJ, Burrows MT (1995) Seventy years' observations of changes in distribution and abundance of zooplankton and intertidal organisms in the western English Channel in relation to rising sea temperature. J Therm Biol 20:127–155.

Spilmont N, Denis L, Artigas LF, Caloin F, Courcot L, Créach A, Desroy N, Gevaert F, Hacquebart P, Hubas C, Janquin M-A, Lemoine Y, Luczak C, Migné A, Rauch M, Davoult D (2009) Impact of the *Phaeocystis globosa* spring bloom on the intertidal benthic compartment in the eastern English Channel: a synthesis. Mar Pollut Bull 58:55–63.

Stæhr P, Pedersen M, Thomsen M, Wernberg T, Krause-Jensen D (2000) Invasion of *Sargassum muticum* in Limfjorden (Denmark) and its possible impact on the indigenous macroalgal community. Mar Ecol Prog Ser 207:79–88.

Stamp TE, Tyler-Walters H (2015) [*Alaria esculenta*] on exposed sublittoral fringe bedrock. In: *Marine Life Information Network: biology and sensitivity key information reviews*, Tyler-Walters H. and Hiscock K. Marine Biological Association of the United Kingdom, Plymouth: Marine Biological Association of the United Kingdom, p 26

Steen H. 2019. Tilstandsvurdering av C-felt for tarehøsting i Rogaland og Sogn og Fjordane i 2019. Assessment of C-fields for kelp harvesting in Rogaland and Sogn og Fjordane in 2019. Institute of Marine Research. Rapport fra Havforskningen 2019-32.

Steen H. 2020. Tilstandsvurdering av høstefelt for stortare i Møre og Romsdal og Trøndelag i 2020. Assessment of kelp harvesting fields in Møre og Romsdal and Trøndelag in 2020. Institute of Marine Research. Rapport fra Havforskningen 2020-31.

Steen H, Moy FE, Bodvin T, Husa V (2016) Regrowth after kelp harvesting in Nord-Trøndelag, Norway. ICES J Mar Sci 73:2708–2720.

Steen H, Norderhaug M, Moy F (2019) Tareundersøkelser i Nordland 2019. Kelp studies in Nordland in 2019. Institute of Marine Research. Rapport fra Havforskningen 2020-7.

Steneck RS, Graham MH, Bourque BJ, Corbett D, Erlandson JM, Estes JA, Tegner MJ (2002) Kelp Forest ecosystems: biodiversity, stability, resilience and future. Environmental Conservation 29.

Strain EMA, van Belzen J, van Dalen J, Bouma TJ, Airoldi L (2015) Management of local stressors can improve the resilience of marine canopy algae to global stressors. PLoS ONE 10:e0120837.

Sunnset BH, Strand HK, Moy F (2010) Treatment may help kelp to recover. Institute of Marine Research.

Sydeman WJ, García-Reyes M, Schoeman DS, Rykaczewski RR, Thompson SA, Black BA, Bograd SJ (2014) Climate change and wind intensification in coastal upwelling ecosystems. Science 345:77–80.

Thomas J-BE, Ramos FS, Gröndahl F (2019) Identifying suitable sites for macroalgae cultivation on the Swedish West Coast. Coast Manage 47:88–106.

Thompson RS, Burrows EM (1984) The toxicity of copper, zinc, and mercury to the brown macroalga *Laminaria saccharina*. In: *Ecotoxicological testing for the marine environment*, Persoone, G., Jaspers, E., Claus, C. State University of Ghent and Inst. Mar. Sci. Res., Bredene, Belgium, p 259–270

Tuya F, Cacabelos E, Duarte P, Jacinto D, Castro J, Silva T, Bertocci I, Franco J, Arenas F, Coca J, Wernberg T (2012) Patterns of landscape and assemblage structure along a latitudinal gradient in ocean climate. Mar Ecol Prog Ser 466:9–19.

Tyler-Walters H (2008) *Alaria esculenta*. Dabberlocks. In: *Marine Life Information Network: biology and sensitivity key information reviews*, Tyler-Walters H. and Hiscock K. Marine Biological Association of the United Kingdom, Plymouth: Marine Biological Association of the United Kingdom, p 26

Tyler-Walters H, Arnold C (2008) Sensitivity of Intertidal Benthic Habitats to Impacts Caused by Access to Fishing Grounds. Report to Cyngor Cefn Gwlad Cymru / Countryside Council for Wales from the Marine Life Information Network (MarLIN). Marine Biological Association of the UK, Plymouth.

Unno Y, Hasegawa M (2010) Restoration of *Ecklonia cava* forest on Hainan coast, Shizuoka Prefecture. Bull Fish Res Agen 32:119–124.

Valero M, Destombe C, Mauger S, Ribout C, Engel CR, Daguin-Thiebaut C, Tellier F (2011) Using genetic tools for sustainable management of kelps: a literature review and the example of *Laminaria digitata*. Cah Biol Mar 52:467–483.

van Son TC, Nikolioudakis N, Steen H, Albretsen J, Furevik BR, Elvenes S, Moy F and Norderhaug KM. 2020. Achieving Reliable Estimates of the Spatial Distribution of Kelp Biomass. Frontiers in Marine Science. 7:107.Vance T, Ellis R (2016) Lundy SAC: subtidal reef condition assessment and no take zone benthic monitoring survey 2014/15. Natural England.

Vanhoutte-Brunier A, Laurans M, Mongruel R, Guyader O, Davoult D, Marzin A, Vaschalde D, Charles M, Niliot PL (2016) Évaluation des services écosystémiques du champ de laminaires de l'archipel de Molène. Retour d'expérience du site du Parc naturel marin d'Iroise. Rapport des projets VALMER Interreg IV A Manche et IDEALG ANR Investissements d'avenirs. Parc naturel marin d'Iroise, Brest.

Vergés A, Doropoulos C, Malcolm HA, Skye M, Garcia-Pizá M, Marzinelli EM, Campbell AH, Ballesteros E, Hoey AS, Vila-Concejo A, Bozec Y-M, Steinberg PD (2016) Long-term empirical evidence of ocean warming leading to tropicalization of fish communities, increased herbivory, and loss of kelp. Proc Natl Acad Sci USA 113:13791–13796.

Voerman SE, Llera E, Rico JM (2013) Climate driven changes in subtidal Kelp Forest communities in NW Spain. Mar Environ Res 90:119–127.

Wernberg T, Bennett S, Babcock R, de Bettignies T, Cure K, Depczynski M, Dufois F, Fromont J, Fulton C, Hovey R, Harvey E, Holmes T, Kendrick G, Radford B, Santana-Garcon J, Saunders B, Smale D, Thomsen M, Tuckett C, Wilson S (2016) Climate-driven regime shift of a temperate marine ecosystem. Science 353:169–172.

Wernberg T, Krumhansl K, Filbee-Dexter K, Pedersen MF (2019) Status and trends for the world's Kelp Forests. In: *World seas: an environmental evaluation. Vol III: ecological issues and environmental impacts*, C. Sheppard Elsevier. p 57–78

Wernberg T, Smale DA, Tuya F, Thomsen MS, Langlois TJ, de Bettignies T, Bennett S, Rousseaux CS (2013) An extreme climatic event alters marine ecosystem structure in a global biodiversity hotspot. Nat Clim Change 3:78–82.

Wiltshire KH, Kraberg A, Bartsch I, Boersma M, Franke H-D, Freund J, Gebühr C, Gerdts G, Stockmann K, Wichels A (2010) Helgoland Roads, North Sea: 45 Years of Change. Estuar Coast 33:295–310.

Wood G, Marzinelli EM, Coleman MA, Campbell AH, Santini NS, Kajlich L, Verdura J, Wodak J, Steinberg PD, Vergés A (2019) Restoring subtidal marine macrophytes in the Anthropocene: trajectories and future-proofing. Mar Freshw Res 70:936–951.

Zacher K, Bernard M, Daniel Moreno A, Bartsch I (2019) Temperature mediates the outcome of species interactions in early life-history stages of two sympatric kelp species. Mar Biol 166:161.

Zarco-Perello S, Wernberg T, Langlois TJ, Vanderklift MA (2017) Tropicalization strengthens consumer pressure on habitat-forming seaweeds. Sci Rep 7:820.

## f) Contacts

Marie La Rivière UMS Patrimoine Naturel 36 rue Geoffroy Saint-Hilaire 75005 Paris France mlariviere@mnhn.fr

## g) Overview of contribution made by Contracting Parties

Contracting Party	Feature occurs in CP's maritime area	Contribution made to the assessment (e.g. data/information provided)	Names of contributors to the drafting of the document
Belgium	N		
Denmark	Y		
European Commission			
France	Y	Y	Florian de Bettignies, Thibaut de Bettignies, Alice Boiffin, Laureline Gauthier, Marie La Rivière
Germany	Y	Υ	Miriam Mueller, Thorsten Werner,

			Janos Hennicke, Inka Bartsch
Iceland	Y		
Ireland	Y	Y	Oliver Ó Cadhla
Netherlands	Ν		
Norway	Y	Y	Trine Bekkby, Hartvig Christie, Frithjof Moy, Kjell Magnus Norderhaug, Henning Steen, Mats Walday
Observers	-	Y	Nicolas Fournier (Oceana), Morven Robertson (Blue Marine Foundation)
Portugal	Y	Y	Ester Serrão, Isabel Sousa Pinto
Spain	Y	Y	Pilar Casado de Amezúa, Ana García, Sandra Hernández, Brezo Martinez
Sweden	Y	Y	Christina Halling, Maria Kilnäs
United Kingdom	Y	Y	Hugh Edwards, Katie Gillham, Marion Harrald, Nova Mieszkowska, Pippa Moore, Megan Parry, Kirsten Ramsay, Trudy Russell, Dan Smale and Margaret Street

## Appendix 1: Prediction of climate change impacts on Kelp Forests distribution using Species Distribution Models (RCPs IPCC climatic scenarios for 2090-2100)

Authors: Sandra Hernández, Ana García, Brezo Martínez. Institution: Universidad Rey Juan Carlos, Spain

#### Methods

#### List of independent predictors

The raster of the environmental conditions known to influence the geographic distribution of macroalgae were gathered from two different sources: Bio-ORACLE (http://www.biooracle.org/), from Uv. of Ghent (Belgium); and OCLE (<u>http://ocle.ihcantabria.com/</u>), from Uv. of Cantabria (Spain). From the long list of available variables, we included only those with a priori knowledge of their importance in the geographical distribution of macroalgae (reviewed in Lüning 1990), and which pairwise Pearson correlations were less than 0.85, to avoid excessive autocorrelation between pairs of predictors (see Elith et al. 2010). We excluded data on ocean pixels not contiguous with land areas because they are outside potential seabed habitat for kelps and pixels not corresponded with the study area, the European Atlantic Ocean. The final environmental layers included a total of 465,687 pixels distributed throughout the European Atlantic coast from the Canary Islands in the south to the White Sea in the north with a resolution of 5 arcmin (~9.2 km). The only exception was the resolution of the layers used to model one of the studied species, Laminaria ochroleuca, because this species presents its northern limit of distribution in the south of UK, so a smaller extension to minimize the area of absence of the model for training was applied with a total of 191,100 pixels between the Canary Islands at South to the North Sea.

Biogeographic models rank first the **maximal and minimal sea surface temperatures** (SSTs), (reviewed by Lüning 1990). With exceptions, upper survival thresholds have been associated to the southern distribution of many European macroalgae, and lower lethal thermal conditions to the northern distribution limits (i.e. August and February isotherms, respectively). Therefore, we included as predictors the mean long term (2000-2014) of the averaged surface temperatures of the warmest and coldest month each year (SSTMax and SSTMin, respectively) as extracted from Bio-ORACLE II. For SSTMax, for example, this corresponds to the average of the 15 values of the August or July mean sea surface temperatures (the warmest in each year). We omitted other variables showing temperature ranges, and mean annual values, which do not represent relevant physiological thresholds.

Low **salinity**, as for example inside the Baltic Sea, represent a strong physiological stress for most seaweed (Lobban and Harrison 1994). This causes the absence of many intertidal and subtidal seaweed along this area, which is defined as a stand-alone ecoregion with unique environmental conditions (Spalding et al. 2007). Besides, low salinity may restrict the presence of stenohaline species in river plumes, or to the inner part of large embayment with freshwater inputs. We thus include the long-term average (2000-2014) of the mean salinity values of the lowest months each year from Bio-ORACLE II (SALINITYMin).

**Waviness** is the most important physical disturbance in rocky shores, tearing and/or dislodging macroalgae (de Bettignies et al. 2013). As there is not a dominant latitudinal gradient, but regional and local variation, biogeographic models have not related waviness to the distribution limits of macroalgae. However, sheltered locations, as for example the embayment of Galicia in

the NO corner of the Iberian Peninsula, or the numerous fjords in the Norwegian coast, are important refuges for subtidal and intertidal macroalgae assemblages. Therefore, we included the average of the significant wave height (m) of the 16 maximal monthly means of each year (from 2000 to 2015) as extracted from OCLE database (WAVESMax).

The **concentration of macronutrients**, mostly Nitrogen, may be transiently lower than the demand of the macroalgae, sometimes resulting in a seasonal limitation at the end of the summer (e.g. Martínez and Rico 2002). Therefore, this variable has not been related to distributional limits, nor to the absence of seaweeds in large geographic areas or entire provinces and is thus of limited biogeographic meaning. However, it may favour physiological performance in summer in regions subjected to river runoff release, to upwelling events, or other localized inputs, increasing algal productivity (Martínez and Rico 2008). The same occurs with the phosphate content that rivers discharge into their mouths, which limited the species distributions as it was mentioned in this document since it is a proxy for eutrophication or contamination. We thus included the long-term averages (2000-2014) of the means of the months with the lowest inorganic nitrogen (nitrate + nitrite) concentration each year (NITROGENMin) and with the highest inorganic phosphate concentration each year (FOSFATEMax), as defined in Bio-ORACLE II. However, despite being included in the models, the resolution of that macronutrients layers is not the most adequate to capture the local or regional effects that they produce (Martínez and Rico 2008).

Aside from the importance of **light** limitation in periods of total darkness in polar areas not included in this study, overall, light radiation has not been related to the distribution limits of seaweed in biogeographic studies. Nevertheless, a well-illuminated and clear water column has been identified as an important factor promoting deep Kelp Forests at marginal areas (Ramos et al. 2016). We thus included the long term averaged of the monthly incoming Photosynthetic Active Radiation reaching sea surface of the brightest month of each year (PARMax), the maximal and minimal Diffuse Attenuation Coefficients of the water column (ATENUAMax and ATENUAMin), from Bio-ORACLE version I. We preferred data from the previous version (1997-2009) over those in the version II because it does not show negative values, making the potential interpretation of results more straightforward.

Variable	Source	Time	Dominant pattern
1 SSTMax	Bio-ORACLE II	2000-2014	Latitudinal pattern increasing south. Colder
			regional temperatures in the Iberian and Saharan
			upwellings. Correlated with SSTMin.
2 SSTMin	Bio-ORACLE II	2000-2014	Latitudinal pattern increasing south. Correlated
			with SSTMax.
3 SALINITYMin	Bio-ORACLE II	2000-2014	Overall little variation but lower values in the
			White Sea and in the water mass between
			Denmark and Sweden, as approaching to the
			Baltic Sea.
4 WAVESMax	OCLE	2000-2015	Regional variation due to the orientation and
			rugosity of the coastline, protection by masses of

#### Table A1. Information about the considered environmental variables

			land, and the enclosure by the continent. Also
			shows the shelter inside large embayments.
5 NITROGENMin	Bio-ORACLE II	2000-2014	Overall little variation but high values in the
			White Sea.
6 FOSFATEMax	Bio-ORACLE II	2000-2014	Lower values in the south and some regional
			variations.
7 PARMax	Bio-ORACLE I	1997-2009	Latitudinal pattern increasing south, with some
			regional variation.
8 ATENUAMax	Bio-ORACLE I	1997-2009	Regional variation. Higher values, i.e. high
			turbidity, around the White and North Seas and
			inner parts of UK and Norway.
9 ATENUAMin	Bio-ORACLE I	1997-2009	Regional variation. Higher values, i.e. high
			turbidity, around the White and North Seas.

#### Target species and presence records

We targeted six laminarian species representing the most dominant kelps forming the subtidal forest at rocky shores around the Atlantic European coastline, namely Alaria esculenta, Laminaria digitata, L. hyperborea, L. ochroleuca, Saccorhiza polyschides, Saccharina latissima. Occurrences were gathered from the Global Biodiversity Information Facility (GBIF, http://www.gbif.org/), the Ocean Biogeographic Information System (OBIS, http://www.iobis.org/mapper/), from the sampling data available to the various scientific collaborators of this report and from the database of the paper published by Assis et al. (2020). We did not consider records and literature older than 1950 as often appear positioned in erroneous locations, as for example on land or too far from the coastline.

#### Species distribution modelling

Species Distribution Models (thereafter SDMs) were developed using Maximum Entropy Modelling (MaxEnt v3.4.1, https://biodiversityinformatics.amnh.org/open\_source/maxent/), a statistical approach that contrasts the actual spatial pattern of the presences, with a random pattern of background points of maximal entropy (i.e. close to uniform), but restricted to occur within the same environmental range of occurrence of the target species (Phillips et al. 2017). We allowed lines, quadratic terms, and hinge features in the regressions relating the occurrence records with the environmental gradients. The importance of each individual environmental variable in the distribution of the species was investigated by means of the percent gain contribution coefficient, the permutation importance score, and the Jackknife ("leave one out") test, as performed by MaxEnt. Model performance was evaluated using the area under the curve (AUC) of a receiver operating characteristic (ROC) plot. Such metric was calculated for the whole dataset, and for datasets obtained using internal (data-splitting) validation performing 10 iterations (avoiding the potential bias associated to the randomization) of a 70-30 partitioning procedure, i.e. 70% points for model training and 30% for testing (Fielding and Bell 1997; Guisan and Zimmermann 2000). AUC values are indicative of the discrimination power: 1-0.9 good, 0.9-0.8 fair, 0.8-0.7 poor, 0.7-0.6 fail, following Swets (1988).

#### Predictions

Projections of the realized climatic niche for each species were done by applying the final model equation of the SDMs under the present to the future climate change scenarios RCP 2.6, RCP 4.5, RCP 6.0 and RCP 8.5 for the year 2090-2100 (from the Intergovernmental Panel on Climate Change-IPCC), as provided by Bio-ORACLE II. Despite having modelled the 4 scenarios proposed by the IPCC in its latest Assessment Report (IPCC 2014), recent studies have suggested that the most likely scenarios are the intermediate ones, RCP4.5 and RCP6.0 (Hausfather and Peters 2020), and for this reason, the results and discussion were focused on these two scenarios.

#### Results

The **Minimal SST** (SSTMin) and **Maximal SST** (SSTMax) were strongly related to the geographic distribution pattern of all kelps studied (Table A2). The SSTMin returned the highest percent gain contribution to the MaxEnt models (from 80.1 to 33.5 when all predictors included) except in *S. latissima* model which was ranked as the second most important variable behind the SSTMax, in agreement with the ranking by the permutation importance scores, and by the jackknife test (not shown). **Minimal salinity** (SalinityMin) was ranked third and returned importance values somewhat around 15 in *L. digitata* and *S. latissima* (values not shown) and thus included in the final model in those species (Table A2). WAVESMax, NITROGENMin, FOSFATEMax, ATENUAMax and ATENUAMin were found minimally related to the latitudinal distribution of kelps, i.e. estimations of variable importance lower than 15, and thus omitted as axes of the projections of the realized niche of the final models (Table A2).

The present projections based on the final models were shown in the Figure A1 at the upper right corner to compare the model reliability with current distribution data for each species (shown in the upper left corner of the Figure A1). All models projected well the current distribution based on the equate entropy of thresholded and original distributions (Morales and Fernández 2020; Liu et al. 2013).

We projected the equations from such final SDMs (Table A2) by using environmental layers projected for 2090-2100. SSTMin and SSTMax were considered in all the models, and SALINITYMin was added in the models for *S. latissima* and *L. digitata* (Figure A1).

#### Table A2. Final SDMs

	SS	TMin	2	STMax	:	SALINITYN	/lin	<sup>e</sup> cells with presences	Threshold presence		
MaxEnt	Perc.	Permu.	Perc.	Perm	iu. Pe	erc. Po	ermu.				
SCORES	Contrb.	Import.	Contri	o. Impo	rt. Cor	ntrb. In	nport.				
Species											
A. esculenta	64.2	62.3	35.8	37.7	7	-	-	774	0.191	0.820	
L. digitata	61.4	60.2	28.7	26.3	1 1	LO	13.8	1195	0.166	0.797	
L. hyperborea	68.9	67.3	31.1	32.7	7	-	-	1246	0.177	0.805	
L. ochroleuca	66	72	34	28		-	-	180	0.202	0.892	
S. latissima	42.2	51.6	43.8	31.9	9 13	3.9	16.5	1356	0.178	0.790	
S. polyschides	86.4	74.8	13.6	25.2	2	-	-	723	0.097	0.872	
	SST	Min	SSTN	Лах	SALIN	ITYMin	PAR	Max	Nº cells	Threshold	
MaxEnt	Perc.	Permu.	Perc.	Permu.	Perc.	Permu.	Perc.	Permu.	with	for	AUC⁵
SCORES	Contrb.	Import.	Contrb.	Import.	Contrb.				WILLI	101	AUC
Species					contro.	Import.	Contrb.	Import.	prosoncos	proconco <sup>a</sup>	
					contro.	Import.	Contrb.	Import.	presences	presence <sup>a</sup>	
A. esculenta	63.6	66.9	36.4	33.1	-	import.	Contrb.	Import.	presences 801	presence <sup>a</sup> 0.164	0.827
A. esculenta L. digitata	63.6 65.4	66.9 66.7	36.4 23.3		- 11.3	- 11.4	Contrb. - -	·	•	•	0.827 0.799
				33.1	-		- - -	-	801	0.164	
L. digitata	65.4	66.7	23.3	33.1 21.9	- 11.3	- 11.4	<b>Contrb.</b> - - - 40.9	-	801 1199	0.164 0.155	0.799
L. digitata L. hyperborea	65.4 66.6	66.7 68.7	23.3 33.4	33.1 21.9 31.3	- 11.3 -	- 11.4 -	- - -	-	801 1199 1480	0.164 0.155 0.150	0.799 0.802

Perc. Contrb. Percent Gain Contribution values of the variables in the final model estimated with MaxEnt.

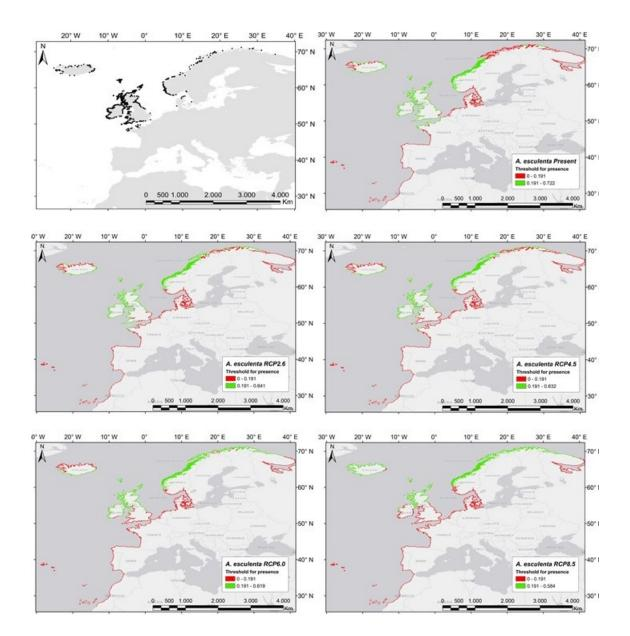
Permu. Import.: Permutation Importance scores of the variables estimated with MaxEnt.

<sup>a</sup> Equate entropy of thresholded and original distributions, habitat suitability values higher than the threshold are indicative of a projected presence.

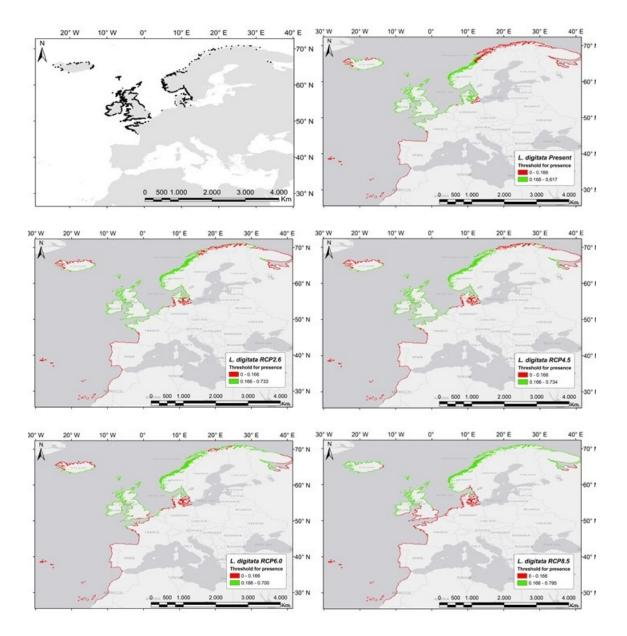
<sup>b</sup> Area under the curve (AUC) of a receiver operating characteristic (ROC) plot: 1-0.9 good, 0.9-0.8 fair, 0.8-0.7 poor, 0.7-0.6 fail, following Sweets (1988).

**Figure A1.** Projections of Kelp Forests distribution based on habitat suitability from species distribution models at present time (upper right corner) and at RCPs IPCC climatic scenarios 2090-2100 (middle and bottom). Present distribution records are shown in the upper left corner of the figure. **A**. *Alaria esculenta*, **B**. *Laminaria digitata*, **C**. *L. hyperborea*, **D**. *L. ochroleuca*, **E**. *Saccharina latissima* and **F**. *Saccorhiza polyschides*.

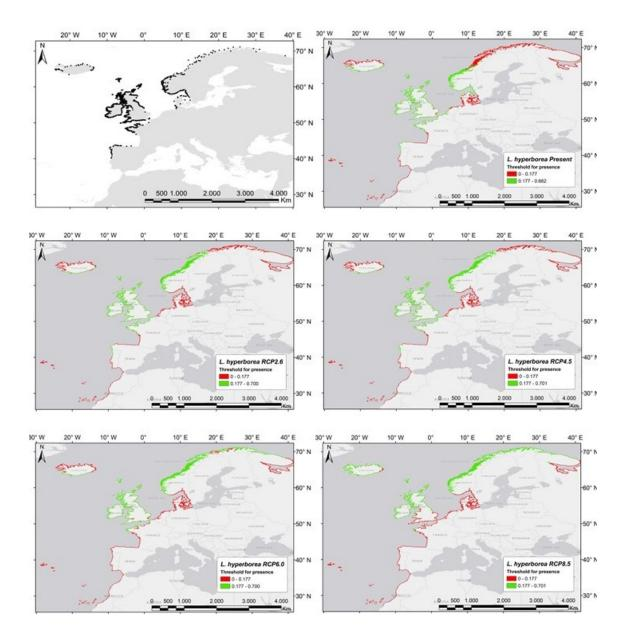
#### A Alaria esculenta

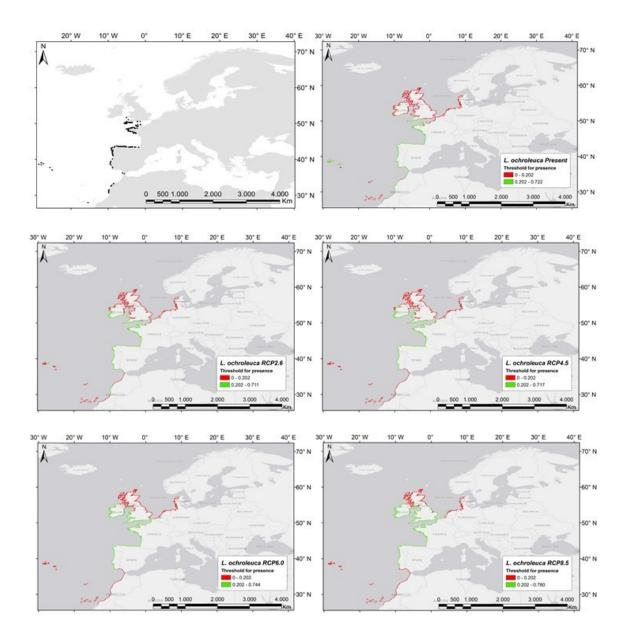


## B Laminaria digitata



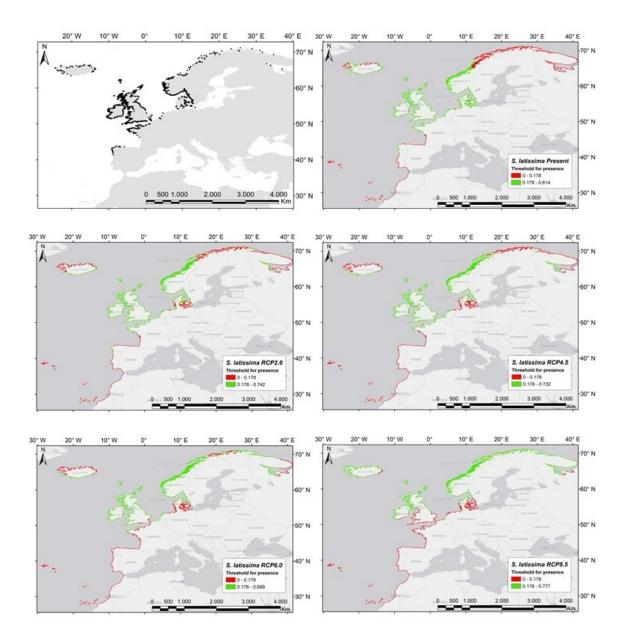
## C Laminaria hyperborea



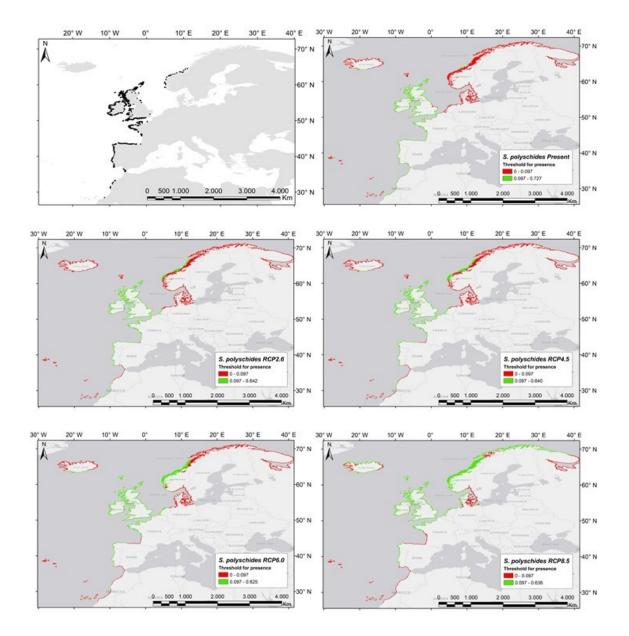


### D Laminaria ochroleuca





## F Saccorhiza polyschides



#### References

- Assis J, Araújo MB, Serrão EA (2017) Projected climate changes threaten ancient refugia of Kelp Forests in the North Atlantic. Glob Change Biol 24:e55–e66.
- Assis J, Fragkopoulou E, Frade D, Neiva J, Oliveira A, Abecasis D, Faugeron S, Serrão EA (2020) A finetuned global distribution dataset of marine forests. Sci Data 7, 119.
- de Bettignies T, Wernberg T, Lavery PS, Vanderklift MA, Mohring MB (2013) Contrasting mechanisms of dislodgement and erosion contribute to production of kelp detritus. Limnol Oceanogr 58:1680– 1688.
- Casado-Amezúa P, Araújo R, Bárbara I, Bermejo R, Borja Á, Díez I, Fernández C, Gorostiaga JM, Guinda X, Hernández I, Juanes JA, Peña V, Peteiro C, Puente A, Quintana I, Tuya F, Viejo RM, Altamirano M, Gallardo T, Martínez B (2019) Distributional shifts of canopy-forming seaweeds from the Atlantic coast of Southern Europe. Biodivers Conserv 28:1151–1172.
- Elith J, Kearney M, Phillips S (2010) The art of modelling range-shifting species. Methods Ecol Evol 1:330–342.
- Fielding AH, Bell JF (1997) A review of methods for the assessment of prediction errors in conservation presence/absence models. Environ Conserv 24:38–49.
- Franco JN, Tuya F, Bertocci I, Rodríguez L, Martínez B, Sousa-Pinto I, Arenas F (2018) The 'golden kelp' *Laminaria ochroleuca* under global change: integrating multiple eco-physiological responses with species distribution models. J Ecol 106:47–58.
- Guisan A, Zimmermann NE (2000) Predictive habitat distribution models in ecology. Ecol Model 135:147–186.
- Hausfather Z, Glen PP (2020) Emissions the 'business as usual' story is misleading. Nature 577:618–620.
- IPCC (2014) Climate Change 2014: Synthesis Report. Contribution of Working Groups I, II and III to the Fifth Assessment Report of the Intergovernmental Panel on Climate Change [Core Writing Team, R.K. Pachauri and L.A. Meyer (eds.)]. IPCC, Geneva, Switzerland, 151 pp.
- Martínez B, Radford B, Thomsen MS, Connell SD, Carreño F, Bradshaw CJA, Fordham DA, Russell BD, Gurgel CFD, Wernberg T (2018) Distribution models predict large contractions of habitat-forming seaweeds in response to ocean warming. Divers Distrib 24:1350–1366.
- Martínez B, Rico JM (2002) Seasonal variation of P content and major N pools in *Palmaria palmata* (Rhodophyta). J Phycol 38:1082–1089.

- Martínez B, Rico JM (2008) Changes in nutrient content of *Palmaria palmata* in response to variable light and upwelling in northern Spain. J Phycol 44:50–59.
- Morales NS, Fernández IC (2020) Land-cover classification using MaxEnt: Can we trust in model quality metrics for estimating classification accuracy? Entropy 22, 342.
- Liu C, White M, Newell G (2013) Selecting thresholds for the prediction of species occurrence with presence-only data. J Biogeogr 40:778–789.
- Lobban CS, Harrison PJ (1994) Seaweed ecology and physiology. Cambridge: Cambridge University Press.
- Lüning K. (1990) Seaweeds. Their environment, biogeography and ecophysiology. New York, NY: John Wiley and Sons.
- Phillips SJ, Anderson R P, Dudík M, Schapire RE, Blair ME (2017) Opening the black box: an open-source release of Maxent. Ecography 40:887–893.
- Ramos M, Bertocci I, Tempera F, Calado G, Albuquerque M, Duarte P (2016) Patterns in megabenthic assemblages on a seamount summit (Ormonde Peak, Gorringe Bank, Northeast Atlantic). Mar Ecol 37:1057–1072.
- Spalding MD, Fox HE, Allen GR, Davidson N, Ferdaña Z, Finlayson M, Halpern BS, Jorge M, Lombana A, Lourie S, Martin KD, Mcmanus E, Molna, J, Recchia C, Robertson J (2007) Marine Ecoregions of the World: A Bioregionalization of Coastal and Shelf Areas. BioScience 57:573.
- Swets J (1988) Measuring the accuracy of diagnostic systems. Science 240:1285–1293.
- Wernberg T, Bennett S, Babcock R, de Bettignies T, Cure K, Depczynski M, Dufois F, Fromont J, Fulton C, Hovey R, Harvey E, Holmes T, Kendrick G, Radford B, Santana-Garcon J, Saunders B, Smale D, Thomsen M, Tuckett C, Wilson S (2016) Climate-driven regime shift of a temperate marine ecosystem. Science 353:169–172.

# Appendix 2: Detailed description of the proposed monitoring and assessment strategy

#### Rationale for the proposed monitoring

Drastic losses of Kelp Forests in the southern part of the OSPAR area and significant declines at several locations have already occurred and changes in habitat distribution are rapid. Multiple stressors including global changes and regional stressors are threatening Kelp Forests. Monitoring programs exists (Table B1) but there is a lack of large-scale consistent monitoring of Kelp Forests distribution and ecological status, and a need of coordination between programs. The proposed monitoring and assessment strategy is composed of three complementary approaches to (i) define the distribution and biomass of Kelp Forests, (ii) precise the threats and pressures and (iii) assess their ecological status.

Different approaches:

1. Distribution and biomass of Kelp Forests

Fine-scale and regular monitoring of Kelp Forests distribution is necessary to better evaluate areas of decline and identify areas that need further protection. Biomass stock gives also information on the status of Kelp Forests. When data are difficult to collect, estimations by predictive modelling can fill this knowledge gap and provide a complementary approach. It also allows to predict future distribution according to changes in environmental parameters (e.g. increase of temperature, change in turbidity). The distribution and biomass monitoring could be based on:

- Direct in-situ surveys
- Remote sensing programs (acoustic, imagery)
- Citizen science projects (presence/absence)

- Predictive modelling (SDMs) based on occurrence data and environmental parameters to compensate lack of records and predict change in distribution.

2. Pressures monitoring

Kelp Forests are subject to multiple threats. Monitoring of environmental parameters (e.g. seawater temperature, nutrient concentration, water clarity, siltation rate) and human activities (e.g. fisheries, aquaculture, dredging, land activity conducting to material run-off, ...) is necessary to better manage Kelp Forests and identify management actions.

3. Monitoring of ecological status of Kelp Forests with associated biota

*In-situ* monitoring can go a step ahead kelp distribution and biomass evaluation through further measurement at different biological scales (community, population, individual) and for different biological components (kelp species, associated biota). These can include measurements on kelp populations, genetic diversity and connectivity, physiological and phenological responses and metrics on community structure for the associated biota. It is necessary to establish a network of stations with an increased effort on range edge populations and climatic refuges areas in which monitoring is carried with consistent methodology and long-term effort for data comparison.

#### Use of existing monitoring programmes

Currently, different local monitoring programs exist for Kelp Forests (Table B1) but there is no clear coordination at the EU level and no harmonisation in monitoring methodologies. Where monitoring programs exist, they often contain few sites and there is a lack of long term and continuous datasets to fully assess the distribution, temporal trends and ecological status of Kelp Forests in Europe.

The European Environment Agency (EEA) works at the moment with two types of actions: Increasing efficiency of monitoring by simplifying, streamlining and making comparable existing marine monitoring data and Convergence of assessments by leading work towards the development of a common set of pan-European marine indicators to be complemented regionally, in order to support the implementation of the European Marine Strategy (EMS) and proposed Marine Strategy Directive's (MSD) as well as to further develop its own pan-European marine assessments (Anon, 2006).

**OSPAR Common Procedure** - Macrophytes including macro-algae shifts from long-lived to short-lived nuisance species. Angiosperms and macroalgae are not used as indicators at the regional sea level but OSPAR does some monitoring in the context of its eutrophication assessment under the Eutrophication Monitoring Programme (OSPAR agreement 2005-4) as part of the Coordinated Environmental Monitoring Programme (CEMP). The parameters measured are biomass, species composition, coverage and depth distribution. Annual monitoring of biomass and species composition of macrophytes (including macroalgae and angiosperms) are carried in (potential) problem areas relating to eutrophication (applied as an assessment parameter). In OSPAR, where the parameter is monitored only for eutrophication problem areas and potential eutrophication problem areas; there are currently limited data available reported by Contracting Parties. National information is made available in the context of eutrophication assessments (2003, 2008 and 2017).

**Table B1:** Kelp Forests monitoring or observation programs within OSPAR area (in 2020, extracted from Duffy et al., 2019)

#### OSPAR Commission 2021

Observing Network	Group of Macrophytes	Spatial scales	Size of Reporting Unit (m)	Replicates per unit	Observing Frequency	Intertidal/ shallow	Measures of Macroalgae	Taxonomic Specificity
Denmark	Macroalgae and seagrass	National	From shallow to deep, variable length	> 100	Every year/2nd year	Subtidal	Cover	Species level for some, functional groups for others
France - Brittany (REBENT monitoring)	Kelps and other macroalgae	Statewide	Subtidal: 1 transect per site between 50 and 100m long, with 0.25m x 0.25m quadrats (10 per bathymetry). Intertidal: 3 replicates of 3 quadrats (33cmx33cm) per community and per site.	27 sites in subtidal and 12 sites in intertidal	Every 3 years since 2004	Both	Subtidal: flora and fauna biodiversity and abundance, colonization of the stipes of <i>L. hyperborea</i> , size and state of perennial kelps in quadrats. Intertidal: flora biodiversity, cover and size (in quadrats).	Species level, all taxa
France - Brittany (Roscoff Observatory)	Kelps	Statewide	Transect parallel to the coast (20m)	5	Every 5 years since 1997	Both	Genetic diversity / same sites each 5 years	Samples only a subset of species
France - Brittany (Roscoff Observatory)	Kelps	Local	10 permanent frame (1 m²). All individuals > 5 cm. tagged.	1	4 times a year (seasonal) since 2013	Subtidal	Demographic parameters: density, recruitment / mortality, size structure, individual stipe and lamina growth, age.	Samples only a subset of species
France - Chanel and Atlantic coast, (WFD, MSFD)	Kelps and other macroalgae	Regional	Subtidal: 1 transect per site between 50 and 100m long, with 0.25m x 0.25m quadrats (10 per bathymetry). Intertidal: 3 replicates of 3 quadrats (33cmx33cm) per	45 sites in subtidal and 38 sites in intertidal	Intertidal: every 3 years since 2007 Subtidal: every 3 years since 2010	Both	Subtidal: flora and fauna biodiversity and abundance, colonization of the stipes of <i>L. hyperborea</i> , size and state of perennial kelps in quadrats. Intertidal: flora biodiversity (and fauna for the WFD), cover and size (in quadrats).	Species level, all taxa
<b>Germany</b> - North Sea, Helgoland (WFD)	All macroalgae	Local	Area approx. 100 x 100 m	140 georeferenced points	twice per year (winter, summer), continuous since 2005	Intertidal	Percentage cover of all species; derived parameters integrated in Helgoland Phytobenthic Index: opportunists, green algal cover, Fucus cover, species richness	Species level, all taxa

Background document on kelp forest habitat

				<b>.</b>				
Observing Network	Group of Macrophytes	Spatial scales	Size of Reporting Unit (m)	Replicates per unit	Observing Frequency	Intertidal/ shallow	Measures of Macroalgae	Taxonomic Specificity
<b>Germany</b> - North Sea, Helgoland (WFD)	Kelps plus all macroscopic macroalgae	Local	120 - 240 m, 3 replicate transects between -4 and -13 m	1; second site since 2016	Minimum: 3 x in 6 years; since 2007	Subtidal	Depth limit of kelp and five red algae, percentage cover of, relative frequency of understorey	Species level, all taxa
Greenland - Young Sund	Kelps	Local	1 collection at 10 m depth	1	Annual	Subtidal	Growth	Species level for some, functional groups for others
<b>Iceland</b> - West coast Breidifjordur	Kelps	Local	Acoustic survey, 500 m between survey lines, photo and video at irregular intervals		Variable	Subtidal	Density, kelp species composition	Species level for Laminarians
Norway - Barents Sea, North Sea, Norwegian Sea, Skagerrak (ECOCOAST)	Macroalgae and seagrass	Regional	Transect (deep, max 30m, to shallow) of subtidal zone or vertical belt of the supralittoral zone (8-15 m)	2 pr region	3 years cycle	Both	Depth limit, index and/ or species distribution	Species level 9 selected species
<b>Norway -</b> Norwegian Program for Mapping of Marine Habitats	Kelps	Regional	S. latissima, L. hyperborea, zostera marina		Variable	Subtidal	Density, canopy cover, depth, epiphytes	
<b>Norway -</b> Skagerrak	S. latissima	Local	Spatial predictive modelling				Distribution	
Norway – Rogaland- Trøndelag, harvesting surveys	L. hyperborea	Local	Videotransects (100-150 m long)	Variable	Yearly	Subtidal	Underwater video in harvesting areas and reference areas (closed for kelp harvesting)	Species level for Laminariales
Norway - Nordland county, harvesting survey	L. hyperborea	local	Videotransects (100-150 m long). Kelp collection at points	Variable	Yearly	Subtidal	Underwater video Kelp collection: morphology, age, growth, epiphytes	Species level for Laminariales
Portugal, NW Spain Iberian Peninsula	Kelps, associated	Regional	(n=5) 25 x 4 m (kelp counts) per site. 1m <sup>2</sup> (n=5) quadrats	25 reefs within the 5 regions	Annual (summer)	Subtidal	Density, biomass	Species level for some, functional

#### OSPAR Commission 2021

Observing Network	Group of Macrophytes	Spatial scales	Size of Reporting Unit (m)	Replicates per unit	Observing Frequency	Intertidal/ shallow	Measures of Macroalgae	Taxonomic Specificity
	macroalgae and fishes							groups for others
<b>Spain</b> - Basque Country (WFD)	Macroalgae and seagrass	Statewide	Transect length depending on the intertidal length	12 estuaries and 35 coastal transects	3 years cycle, since 2002	Intertidal	Cover (%)	Species level, all taxa
<b>Spain</b> - Coastal Monitoring Network of Cantabria (WFD)	Macroalgae	Regional	Transects 25 m	7	3 years cycles but with some gaps	Both	Cover (%)	Samples only a subset of species
<b>Spain</b> - North coast, Asturias	Fucoids and other macroalgae	Regional	Random quadrats (50 x 50 cm)	20 sites	twice a year	Intertidal	Cover (%), species richness	Species level, all taxa
<b>Spain</b> - North coast, Asturias	Kelps	Regional	Transects 500-600 m long	12	Once a year (summer)	Subtidal	Cover (%), density	Species level, all taxa
<b>Spain</b> - North coast, Asturias	Kelps	Regional	random quadrats (50 x 50 cm)	1 site for quantitative estimation, 20 for presence/absence	Twice a year (spring and autumn)	Intertidal	Density, biomass and recruitment	Species level, all taxa
<b>Spain</b> - North- West coast, Iberian Peninsula	Macroalgae	Bioregional	random quadrats (50 x 50 cm)	about 10	Variable	Intertidal	Cover (%)	Samples only a subset of species
Sweden -national monitoring of phytobenthic communities	All macroalgae	Bioregional	Variable	At least 8	Annual	Subtidal	Canopy Cover, density & biomass of invertebrates	
U.K., Northern France (MarClim)	Kelps and other macroalgae	Regional	n/a - SACFOR and % cover measures		Annual	Intertidal	Abundance of key species	Species level, all taxa

#### Synergies with monitoring of other species / habitats and environmental parameters

The parameters related to water quality and eutrophication such as nutrient concentration, light clarity, sedimentation rate and suspended organic particles are important drivers for Kelp Forests. These variables therefore constitute variables to measure in connection with Kelp Forests monitoring programmes. These parameters are measured in the Eutrophication Monitoring Programme (OSPAR agreement 2005-4) and the Eutrophication Assessment of the WFD (2000/60/EC, Guidance Document No. 23) but should be extended.

OSPAR established a set of biodiversity common indicators to assess the status of biodiversity. The Benthic Habitat indicators can be used for Kelp Forests assessment: BH1 (*Typical species composition*, in OSPAR Region IV), BH2 (*Condition of Benthic Habitat Communities*, in OSPAR Region II, III and IV) and BH3 (*Extent of Physical Damage to Predominant and Special Habitats*, in OSPAR Region II, III and IV).

#### Proposed assessment criteria

**Table B2:** Suggested parameters, metrics and proposed methods for basic and enhanced monitoring programs.

Parameters and metrics	Proposed techniques	Basic vs Enhanced monitoring
Spatial distribution and	Remote sensing	Basic monitoring
biomass of Kelp Forests - Presence / absence (biomass if possible)	- Satellite and aerial imagery, LiDAR, multispectral sensors (clear water, low depth)	
- Cover	<ul> <li>Acoustic monitoring (multibeam sound navigation and ranging SONAR)</li> </ul>	
	- Underwater imagery with AUVs	
	Predictive modelling	
	Direct ground surveys	
	Citizen science	
Kelp populations	Direct in-situ surveys	Basic monitoring
- Density of Kelp species	- Transects	
- Depth limit of Kelp Forests	- Quadrats	
- Kelp size class distribution		
- Kelp recruits' density		
Kelp population (cont.)	- Random collection	Enhanced monitoring
- Genetic diversity		
- Genetic connectivity		
Kelp individual	Direct in-situ surveys	Enhanced monitoring
- Epiphytes load	- Individual measurement	

- Kelp morphology and frond state		
Associated biota	Direct in-situ surveys	Enhanced monitoring
- Diversity	- Transects	
<ul> <li>Presence and abundance of filamentous algae (turf)</li> </ul>	- Quadrats	
<ul> <li>Presence and abundance of sensitive/key associated species</li> </ul>		
<ul> <li>Presence and abundance of NIS species</li> </ul>		
Pressure drivers	Satellite imagery, water	Basic monitoring
- Temperature	samples and sensor deployments	
- Nutrient concentration		
- Water transparency		
- Siltation rate		
Activities linked to pressure	?	Basic monitoring

#### Additional details on monitoring methods

Two complementary networks should be established to monitor Kelp Forests with (1) a broad scale survey to assess Kelp Forests distribution and biomass and (2) a series of sentinel sites survey to assess the state of Kelp Forests.

#### Assess Kelp Forests distribution and biomass stock (Basic monitoring - broad scale survey)

To assess the Kelp Forests distribution and biomass stock, a broad scale survey is necessary. This survey should aim to cover as much of the coastline in area with poor knowledge or with old data. The distribution of Kelp Forests can be determined using rapid ground surveys, remote sensing emerging techniques and species distribution models (SDMs) (Burrows et al. 2014). A conceptual framework helps to choose the most appropriate remote sensing method (Figure A2 from Bennion et al. 2019). The ground surveys to monitor distribution of Kelp Forests should use SACFOR estimates of abundance as the minimum level of data collection.

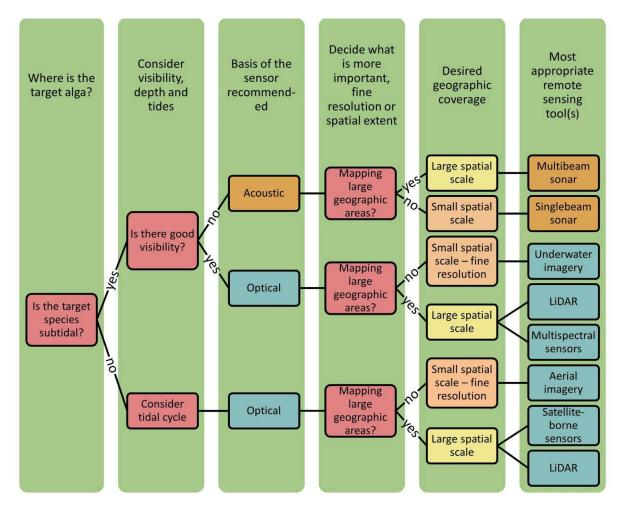


Fig. B1 'Remote sensing of macroalgae decision tree' provided to aid the selection of appropriate remote sensing tools for mapping submerged and intertidal macroalgae. The detection of submerged algae will likely be best achieved using a combination of acoustic and optical techniques as acoustic sensors are ineffective in water <2 m (From Bennion et al., 2018).

#### Kelp population

For the status of Kelp Forests populations, more quantitative methods can be used but required more time and resources. The depth limit of kelp belts is an important indicator of water quality. Random belt transects might be preferred to quadrats given areas with low kelp numbers where quadrats is not ideal. Within each transect divers should record kelp species, density and size of kelps (size class distribution, recruits' density). Samples of kelp can be taken to measure genetic diversity and connectivity.

#### Kelp individual

Within the transects, random collection of adults can be done to assess epiphytes cover (biomass, epifauna and epiphyte species) and morphology (frond width and stipe length) that give information on Kelp Forests maturity and physiological stress.

#### Associated biota

Rapid Assessment Surveys (RAS, using SACFOR scale) methodology might be prefer rather than quadrats or transects to measure all metrics recommended while covering a larger area. The RAS should include algal and faunal diversity, presence and abundance of filamentous algae (turf), sensible/key associated species (e.g. Gorgonian species), presence and density of invasive species.

- Pressures- Temperature
- Nutrient concentration
- Water transparency
- Siltation rate
- Human pressures

#### **Selection of monitoring locations**

The broad scale survey to cover Kelp Forests distribution has to be conducted for most of the coastline with rocky substratum with a focus on range edge distributions, kelp declining areas and areas with a lack of data. It should be conducted at least every 6 years.

The regular sentinel sites survey to assess population status, physiological stress and associated flora and fauna should be conducted regularly (annually) within sentinel sites. Burrows et al. (2014) recommend for UK a split in 6 different bioregions. Three hub locations would be selected per region with three to four sentinel sites surveyed per location, representative of local biogeographic conditions. The same methodology could be applied for each contracting party of OSPAR holding Kelp Forests, with specific national effort depending on national situation (range edge and declining populations, extent of Kelp Forests distribution).

#### **Timing and Frequency of monitoring**

Developing a monitoring programme which would specify the timing and frequency could be developed as a collective action.

#### Data collection and reporting

Data recorded from the samplings should include date, time, site or transect description, quadrat size, number of replicates, GPS location, tide condition and water depth.

## Appendix 3: Threats on Kelp Forests habitats in OSPAR region V

## Judging from the existing studies, climate change seems to be the main threat to the Azores kelp stands.

While benefitting from some buffering from natural and anthropogenic surface stressors, the mesophotic niche occupied by the Azores kelps remains nonetheless vulnerable to climate change. Projections by Assis et al. (2017) estimate that the thermal niche of L. ochroleuca in the archipelago should decline between 23% and 85% depending on the emission scenario retained (RCP 2.6 or RCP 8.5, respectively). We underline that the niche may be constricted simultaneously from above and below. Warmer, more stratified and nutrient-depleted ocean surface conditions (Capotondi et al. 2012) are expected to reduce the niche from the surface downwards (see e.g. Voerman et al. 2013 for L. ochroleuca range reduction on the Iberian shores). On the other hand, enhanced precipitation (Santos et al. 2004; Hernández et al. 2016) may result in increased siltation of island shelves and an attenuation of PAR levels that would diminish the kelps' niche from the lower depth limit upwards.

#### As far as direct exploitation goes, the situation seems to be the following

Although the Formigas kelp population is already enclosed within a marine protected areas this is not the case with the kelp occurrences located in the vicinity of inhabited islands. Their relative accessibility and limited regulation make them susceptible to deliberate collection, especially where the kelp upper range is within reach of conventional SCUBA diving. Although seaweed harvesting using this practice is presently limited to depths above 10 m, this commercial activity is regaining momentum throughout the Azores and has been traditionally important around certain islands. Expanding existing MPAs to cover the most important kelp stands would better safeguard their integrity and associated ecosystem services.

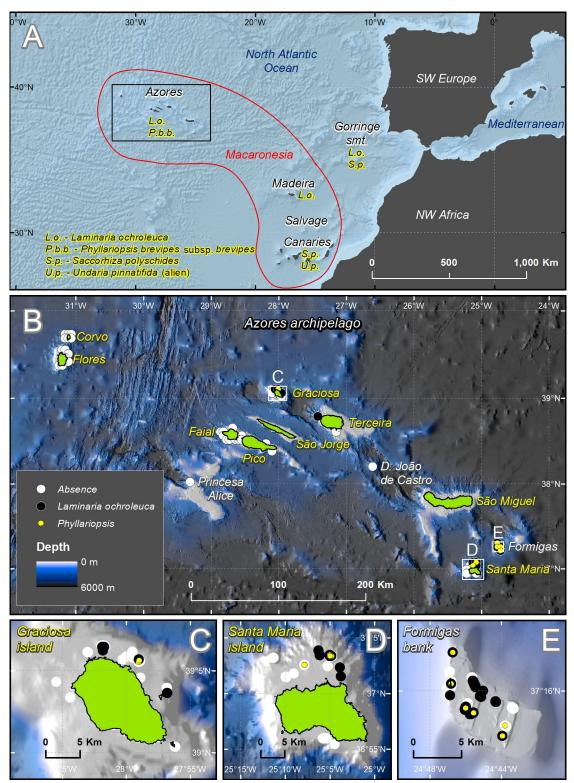


Figure A3-1 : Distribution map from Tempera et al. 2020

Tempera, F., E. Atchoi, A.L. Sinde-Mano & D. Milla-Figueras. 2020. Kelp occurrences in the Azores (NE Atlantic). EMODNET Biology dataset. https://doi.org/10.14284/423.



OSPAR Secretariat The Aspect 12 Finsbury Square London EC2A 1AS United Kingdom t: +44 (0)20 7430 5200 f: +44 (0)20 7242 3737 e: secretariat@ospar.org www.ospar.org

Our vision is a clean, healthy and biologically diverse North-East Atlantic Ocean, which is productive, used sustainably and resilient to climate change and ocean acidification.

ISBN: 978-1-913840-15-0 Publication Number: 788/2021 Cover image: L. *ochroleuca* © J.Franco

© OSPAR Commission, 2021. Permission may be granted by the publishers for the report to be wholly or partly reproduced in publications provided that the source of the extract is clearly indicated.

© Commission OSPAR, 2021. La reproduction de tout ou partie de ce rapport dans une publication peut être autorisée par l'Editeur, sous réserve que l'origine de l'extrait soit clairement mentionnée.