



Post-Glacial Vegetation Trajectories on the Eastern Tibetan Plateau Reflect Millennial-Scale Migration Lags in Complex Mountain Terrain Based on Sedimentary Ancient DNA and Dynamic Dispersal Modeling

¹Alfred Wegener Institute, Helmholtz Centre for Polar and Marine Research, Polar Terrestrial Environmental Systems, Potsdam, Germany | ²Institute of Environmental Science and Geography, University of Potsdam, Potsdam, Germany | ³Department of Community Ecology, Helmholtz Centre for Environmental Research – UFZ, Halle, Germany | ⁴German Centre for Integrative Biodiversity Research (iDiv) Halle-Jena-Leipzig, Leipzig, Germany | ⁵Geobotany and Botanical Garden, Martin Luther University Halle-Wittenberg, Halle, Germany | ⁶Group of Alpine Paleoecology and Human Adaptation (ALPHA), state Key Laboratory of Tibetan Plateau Earth System, Environment and Resources (TPESER), Institute of Tibetan Plateau Research, Chinese Academy of Sciences, Beijing, China | ⁷Germplasm Bank of Wild Species, Kunming Institute of Botany, Chinese Academy of Sciences, Kunming, China | ⁸Institute of Biochemistry and Biology, University of Potsdam, Potsdam, Germany

Correspondence: Ulrike Herzschuh (ulrike.herzschuh@awi.de)

Received: 24 December 2024 | Accepted: 31 December 2024

Funding: This work was supported by the institutional funds of AWI, the Chinesisch-Deutsche Zentrum für Wissenschaftsförderung (Grant M0359 to U.H.), the German Research Foundation (DFG Grant 410561986 to S.K.), and the China Scholarship Council (Grant 201908130164 to W.S.). Further support came from the Science and Technology Basic Resources Investigation Program of China (Grant 2021FY100200), and the Large-scale Scientific Facilities of the Chinese Academy of Sciences (Grant 2017-LSF-GBOWS-02).

Keywords: ancient eDNA | connectivity | dynamic dispersal model | migration lag | refugia | trajectory analysis

ABSTRACT

Mountains with complex terrain and steep environmental gradients are biodiversity hotspots such as the eastern Tibetan Plateau (TP). However, it is generally assumed that mountain terrain plays a secondary role in plant species assembly on a millennial time-scale compared to climate change. Here, we investigate plant richness and community changes during the last 18,000 years at two sites: Lake Naleng and Lake Ximen on the eastern TP with similar elevation and climatic conditions but contrasting terrain. We applied plant DNA metabarcoding to lake sediments leveraging a new regional reference database for taxa identification. Furthermore, we developed a simplified species dispersal model named SMARC. This was used to simulate species migration along river valleys in response to past climate change at the taxonomic resolution of the sedimentary ancient DNA (sedaDNA) approach. Statistical analyses, including ordination-based ecological trajectory analysis, yielded a significant match between sedaDNA and simulated results at single taxon and community levels including certain site-specific differences. Steep terrain downstream of Lake Naleng enhances connectivity to glacial lowland refugia during postglacial warming. In contrast, gentle terrain over long distances implies weak connectivity to the lowland and thus resulted in a strong migration lag at Lake Ximen. Likewise, terrain differences among our sites defined the different connectivity to alpine refugia during late-Holocene cooling. Our consistent proxy- and model-based results, for the first time, indicate that dispersal related migration lags in complex mountain terrain lead to uneven vegetation trajectories at sites with similar climatic conditions mainly because of differences in connectivity to refugia. Ultimately our results indicate that connectivity to refugia is a first-order factor for species migration in

This is an open access article under the terms of the Creative Commons Attribution License, which permits use, distribution and reproduction in any medium, provided the original work is properly cited.

@ 2025 The Author(s). $Ecology\ and\ Evolution$ published by John Wiley & Sons Ltd. addition to elevation-related climatic conditions shaping the postglacial vegetation trajectory in mountainous terrain. This has hitherto largely been ignored when forecasting mountain vegetation responses to climate change and related risk assessment.

1 | Introduction

Mountains with their complex terrain and steep environmental gradients, support diverse habitats and are widely recognized as biodiversity hotspots (Körner 2004). The Hengduan Mountains in the southeastern Tibetan Plateau (TP) are well known for their plant diversity (Sun et al. 2017; Liu et al. 2022). Due to their unique terrain, alpine regions in mountain systems are more sensitive to climate change compared to other terrestrial surfaces (Mountain Research Initiative EDW Working Group 2015). As global warming continues, rapid shifts are expected to result in upward migration of lowland species and regional loss of cold-adapted alpine plants, posing a threat to mountain plant diversity (Thuiller et al. 2005). Therefore, understanding how species assembly along elevation gradients is crucial as it reveals the underlying mechanisms of biodiversity maintenance and provides effective conservation strategies for mountain ecosystems in response to climate change (Pavoine and Bonsall 2011).

Elevation, a surrogate for various environmental factors, is a critical variable to characterize the distribution of plant species in mountain regions (Oke and Thompson 2015). While it is generally assumed that species will shift upslope in response to climate warming, the migration process of plant taxa in mountainous terrain is far more complex and species-specific. Empirical and experimental studies have revealed asynchronous rates and even directions of species range expansion and contraction (Alexander et al. 2018). For instance, it was proposed that "upslope movement" of an alpine meadow assemblage is faster than that of a high mountain forest assemblage (Breshears et al. 2008). In the Alps, nearly half of alpine species have failed to fill their potentially suitable ecological niches (Dullinger et al. 2012). The phenomenon is attributed to dispersal lag caused by complex mountainous terrain (Svenning and Sandel 2013). Multiple studies in Europe and Siberia have even revealed millennium-scale vegetation-climate disequilibrium (Herzschuh et al. 2016; Dallmeyer et al. 2022). However, the underlying processes, drivers, and temporalities that govern such compositional dynamics are still poorly understood, mainly because time-series data for model validation are lacking.

The eastern TP is characterized by steep mountain valleys. They are assumed to serve as migration corridors (Rana et al. 2021) connecting lowland refugia with upland areas and thus helped shape species assembly during the Quaternary (Sun et al. 2017). Molecular phylogeographic studies of modern plant material have revealed three main patterns of upland-lowland connectivity. First is the "contraction/recolonization" hypothesis (Meng et al. 2007) states that warm-adapted species retreated to lowland refugia during glaciations and recolonized the Plateau during interglacial periods, resulting in expansion during warm period. Second is the "platform refugia/local expansion" hypothesis (Ma et al. 2014), suggests in situ survival of species on the upper TP during glaciations with restricted post-glacial expansion (this is conceptually similar to the "microrefugia" hypothesis (Stewart et al. 2010), differing mainly in the scale

of the refugia). In contrast to these postglacial expansions, the "Nunatak/sky island hypothesis" (Dahl 1987; He and Jiang 2014) describes a different pattern. It posits that cold-adapted species expanded downward to lowland during glaciations, followed by a contraction to upland during interglacial periods. Unlike the first two hypotheses, which often exhibit clear phylogeographic structures reflecting post-glacial expansion, species following the "Nunatak/sky island hypothesis" tend to have diffuse or undetectable phylogeographic patterns, likely due to their unique migration dynamics. Hence, the eastern TP is a promising region for studying long-term vegetation migration, evaluating the impact of refugia connectivity on species assembly, and understanding the ecological trajectory under the influence of climatic changes.

Relying solely on modern genomic information or short-term observations, however, is insufficient for accurately assessing long-term migration processes. The mean temperature shift of about 4°C-7°C (Liu et al. 2014; Tierney et al. 2020) since the Last Glacial Maximum (LGM) marked a pivotal period for studying the response mechanisms of past vegetation and plant diversity to global warming. Numerous pollen-based studies have utilized lake sediment archives to trace the post-glacial vegetation history in the eastern TP (Kramer et al. 2010a, 2010b; Herzschuh et al. 2014) yielding a broadly similar pattern. The sparse alpine vegetation became alpine meadows at about 14 calibrated kiloannum before present (cal ka BP) followed by the encroachment of forests during the early Holocene, and ultimately forest retreat in the late Holocene. However, species assembly and how this is impacted by terrain has not yet been assessed. This is because of the limited taxonomic resolution of pollen records and the complexity of pollen source areas in mountain areas, characterized by strong uphill pollen transport (Herzschuh 2007). In contrast, several studies have shown that lake sedimentary ancient DNA (sedaDNA) predominantly reflects local or catchment-scale vegetation signals (Parducci et al. 2017; Alsos et al. 2018; Jia et al. 2022). With advantages such as higher taxonomic resolution and the relative simplicity of its source, sedaDNA is increasingly recognized as the most suitable method for assessing vegetation biodiversity in terrestrial observatories (Liu et al. 2021; Jia et al. 2022).

Past, present, and future species distribution have been simulated using modern environmental factors and present-day species occurrence data (Oke and Thompson 2015) to investigate the spatial patterns and dynamics of species on the TP (Rana et al. 2021; Yu et al. 2015). Most of these studies have utilized static niche-based modeling methods (Guisan and Thuiller 2005), which are based on the assumption of equilibrium between species and climate (Alexander et al. 2018). Generally, only a few studies have incorporated migration into their modeling approaches (Dullinger et al. 2012; Meier et al. 2012; Alexander et al. 2018). River landscapes serve as natural corridors for vegetation migration, particularly in mountainous regions, where they create favorable conditions for the migration of lowland vegetation (Holeštová and Douda 2022). Consequently, migration along river valleys may have played

crucial role in the postglacial assembly of species along the steep mountain margins of the eastern TP (Schalow 1921). A comparative study between modeling and sedaDNA proxy data at the community level is still lacking.

This study aims to investigate how mountain plant species migrate in response to postglacial climate change and to what extent species migration is impacted by connectivity to upland and lowland refugia in mountain terrain. Here, we hypothesize that: (1) The impact on species migration increases with poorer connectivity to refugia, and (2) Steep terrain enhances connectivity to lowland refugia, whereas gentle terrain leads to longer distances to refugia, resulting in migration lag. To test these hypotheses, we selected two glacial lakes, Lake Naleng and Lake Ximen, with contrasting mountain terrain but generally similar climate conditions as research sites. Both alpine lakes have relatively small catchment areas, are situated near forest/meadow ecotones, and are highly sensitive to climate change, making them ideal for studying vegetation trajectories. We followed a sedaDNA plant metabarcoding approach along with a species dispersal modeling approach. This

allows us to track the underlying drivers and processes of taxa richness and community compositional changes The quantitative understanding of mountain species assembly gained will be used to assess basic ecological principles including connectivity to refugia and any dispersal-migrational lag at the community level. Our integrated data-modeling approach evaluates the applicability of the "contraction/recolonization hypothesis", "platform refugia/local expansion hypothesis" and "Nunatak/sky island hypothesis" in explaining eastern TP vegetation migration. These findings will provide a knowledge base for predicting taxa responses in the context of global change.

2 | Material and Methods

2.1 | Regional Setting

The two study sites are located on the eastern TP, approximately 280 km apart (Figure 1). The Naleng Lake catchment in the Hengduan Mountains spans approximately 128 km², with

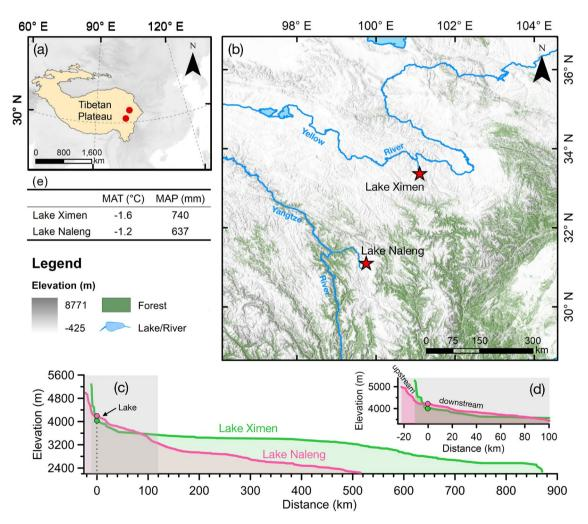


FIGURE 1 | Study area in eastern Tibetan Plateau. (a) Locations of studied Lakes Ximen and Naleng. (b) Detailed map of the study area: Lacustrine core (red pentagram), river (blue), terrain elevation (grayscale), lowland forest (green fill). (c) Topographic profile of the catchments of Lakes Ximen and Naleng. The distance scales are relative to the lakes. Lake Naleng has a steeper downstream terrain (pink line) compared with Lake Ximen (green line). (d) Detailed view of the upper part of the topographic profile. The upland surrounding Lake Ximen (the upper part of which is covered by glacier/snow) is higher than that of Lake Naleng. (e) Estimates of present-day mean annual temperature (MAT) and mean annual precipitation (MAP) for Lakes Ximen and Naleng.

gently sloping terrain up to 4900 m above sea level (a.s.l.) but features extremely steep downstream topography. In contrast, the small catchment area of Lake Ximen, spanning approximately 53.3 km², is dominated by the steep Nianbaoyeze Mountains, reaching elevations of up to 5369 ma.s.l. (with its upper part covered by glaciers and snow), while the lower terrain is relatively flat (Lehmkuhl, 1998). The summer, mainly controlled by the Indian monsoon and the East Asian monsoon, is warm and humid, and the winter, mainly controlled by the Westerlies, is cold and dry. Modern climate conditions are very similar at both sites (Figure 1e; Xu and Zhang 2017).

The vegetation at both sites shows generally similar elevation bands (Kramer et al. 2010a; Herzschuh et al. 2014). Shrubby vegetation composed of *Sibiraea*, *Spiraea*, *Lonicera*, *Salix*, *Rhododendron*, and *Potentilla* grows on shady slopes up to 4400 m a.s.l. in these areas. However, the catchment of Ximen lacks an arboreal layer, and the nearest relict stand of *Picea purpurea*, occurs 10 km away in the Lake Magen valley up to 4250 m, while Naleng has *Picea likiangensis* and *P. purpurea* distributed on north-facing slopes in the catchment. Highalpine meadows are widely distributed covering a wide elevation range from 3500 to 4500 m a.s.l., and are mainly composed of *Polygonum*, *Kobresia*, and Poaceae. In Ximen, sparse alpine vegetation characterized by cushion and rosette plants occurs on mountain slopes above 4800 m a.s.l., which is less well developed in the Naleng catchment.

2.2 | Core and Subsampling

A sediment core of 12.81 m length was cored from the center of Lake Ximen (33.3792°N, 101.1035°E, 4000 m a.s.l.) in February 2004 (Zhang and Mischke 2009). The core was cut into 1cm slices and transferred to the Alfred Wegener Institute for Polar and Marine Research (AWI) in Potsdam, Germany, where they were stored in the cool room at 4°C. The inner part of 135 core sediment samples were subsampled at a 150-year interval, based on the published age-depth model (Herzschuh et al. 2014). Prior to subsampling, the work surface and tools were cleaned with DNA ExitusPlus (VWR, Germany) and distilled water, then irradiated with UV light to decontaminate the surfaces in the working hood. Clean subsampling equipment was used to remove a thin layer of the sediment surface by using disposable sterile scalpels. For further processing, only the inner part of the sediments was used. The subsampling environment was under strict hygienic rules to prevent contamination from modern DNA. In total, 135 core sediment samples were collected into 8 mL sterile tubes (Sarstedt) and stored at -20°C until further use.

2.3 | DNA Extraction and Amplification

DNA extraction and pre-PCR steps were performed in the paleogenetic laboratories at AWI Potsdam, Germany, using strict ancient DNA precautions and protocols (Epp, Zimmermann, and Stoof-Leichsenring 2019). DNA was extracted with the PowerMaxSoil DNA Isolation kit (Mo Bio Laboratories Inc., USA) using approximately 1.0 g of sediment. Each of the 15 extraction batches taken contained 9 samples and an extraction blank control. After extraction, DNA concentration was

measured with a Qubit 2.0 Fluorometer (Invitrogen, USA) and samples were diluted to 3 ng/μL. For amplification, we used the plant universal primers g and h targeting the P6 loop of the chloroplast trnL (UAA) intron, which is the most commonly used DNA marker for vascular plants (Taberlet et al. 2007). Polymerase chain reaction (PCR) was performed on three replicates although only two were used in this study to facilitate comparison to the data from Lake Naleng which only had two PCR replicates. Each PCR reaction contained 3 µL sedaDNA template, 0.4 µM, 1× Platinum Taq DNA Polymerase High Fidelity PCR buffer (Invitrogen, USA), 1U Platinum Taq High Fidelity DNA Polymerase (Invitrogen, USA), 0.25 mM dNTPS, 0.8 mg Bovine Serum Albumin, 2mM MgSO₄ (Invitrogen, USA) and Primers (forward: 5' NNN(8 bp tag)GGGCAATCCTGAGCCAA 3', reverse: 5' NNN(8 bp tag)CCATTGAGTCTCTGCACCTATC 3'). Each PCR batch includes nine DNA extractions, one extraction control and No Template Control (NTC). If the negative control fails, the PCR is repeated until a negative control is achieved. PCRs were performed in a PCR thermocycler separated from the ancient DNA facilities in a post-PCR area. The PCR protocol involves an initial denaturation step at 94°C for 5 min, followed by 40 cycles consisting of denaturation at 94°C for 30s, annealing at 50°C for 30s, extension at 68°C for 30s, and a final extension step at 72°C for 10 min. Further details about the steps of DNA extraction, PCR set-up, amplification, PCR product purification, and pooling are presented in Liu et al. (2021). Next-generation sequencing was conducted on an Illumina NextSeq 500 sequencing platform (2×150 bp, NextSeq Mid kit) at Genesupport Fasteris SA, Switzerland. Our project was sequenced together with three other sequencing projects (using different index primers). The sequencing of our project resulted in 8.2 Gb with 27,307,497 generated clusters with a quality of 85.19% ≥ Q30. The data for Lake Naleng came from Liu et al. (2021) and included 71 samples that were treated in the same manner.

2.4 | Reference Database

Taxonomic classification was facilitated by a customized East Tibetan reference database containing 309 unique amplicon sequence variants (ASVs) derived from 911 specimens representing 890 species (Supporting Information). The database includes species naturally distributed in eastern Tibet at elevations of at least 3000 m a.s.l. To create the reference database, the P6 loop of the trnL (UAA) intron was extracted from chloroplast whole genomes assembled through low-coverage genome skimming conducted at the Kunming Institute of Botany, Chinese Academy of Sciences. Subsequently, we constructed the custom reference database using ecoPCR in OBITools package (Boyer et al. 2016) that involves an in silico amplification with the plant universal primers g and h targeting the P6 loop of the chloroplast trnL (UAA) intron (Taberlet et al. 2007). Finally, the database was formatted for use with OBITools using the build_ref_db function. For simplicity, ASVs are hereafter referred to as taxa.

2.5 | Sequence Analysis

Quality filtering, demultiplexing, and taxonomic classification were performed with the OBITools package (Boyer et al. 2016)

using the steps: Illuminapairedend (aligning read pairs) ngsfilter (assigning sequence reads to samples), obiuniq (dereplicate sequences), obiclean (exclude potential PCR or sequencing errors), and ecotag (taxonomic classification against the Kunming dataset). Only those matches that showed a 100% identity to the reference database (assignment to at least family level), were retained and only when they were present in at least two PCR replicates or samples. The extraction blanks and PCR no template controls (NTC) were mostly without any contamination (0.1% of read counts from total read counts). Only a few Saliceae reads (0.05% of total Saliceae counts in all samples and blanks) and Nolinoideae (3 blank outliers) were identified.

2.6 | Modeling Approach

We aim to explore the impact of mountainous terrain on post-glacial vegetation trajectories and test the hypothesis about the impact of dispersal lags on the colonization of plants in a lake catchment and hence the observable biodiversity. To achieve this, we set up a simplified species migration along river corridors (SMARC) model (see a detailed overview following the ODD protocol, Text S2 of Appendix S1) (Grimm et al. 2006, 2010). SMARC considers the observed elevation distribution range of a taxon under contemporary climate. Using elevation as the predictor for potentially suitable conditions in the past, the occupation of this environmental space is realized with a certain probability and can additionally be constrained by dispersal limitation, which may lead to a migration lag (Svenning, Normand, and Skov 2008).

The simulation approach was set up for species groups (for simplification called taxa) reflecting those with a similar amplicon sequence variant to the sedaDNA approach. We simulated the elevation range distributions of plant taxa for the time period since 18 cal ka BP. In the "Elevation-only" mode, there are no dispersal limitation. In the second "Terrain" mode, dispersal limitation along river corridors is considered, with seed dispersal limitation set at 100 m/year (Svenning and Sandel 2013). For simplification, complex diffusion patterns and differences among species are ignored.

For ease of comparison, we consider only those taxa shared by the two lakes Ximen and Naleng for modeling. We collected modern elevation distribution data of species potentially occurring in the lakes region to provide necessary input data for each taxon on the level of proxy data. Elevation distribution data for plant species was collected from the database of Flora of China (www.iplant.cn, accessed March 8, 2022). For each of the 126 taxon sequences, which correspond to one or more species, we calculated mean elevation values based on their known distribution ranges.

Terrain profiles along the river were extracted from the 90-m resolution SRTM digital elevation model (Jarvis et al. 2008). For climate forcing, we matched the reconstructed (based on $\delta^{18}\text{O})$ high-resolution and variable temperature record from Dongge Cave to fit with the coarsely reconstructed temperature anomaly curve for the Northern Hemisphere (30°–90° N) since the last deglaciation (Dykoski et al. 2005; Shakun et al. 2012). To allow the taxa to reach equilibrium with the climate data at the beginning

of the series, the temperature anomaly for 21.5 cal ka BP was applied to all years back to 50 cal ka BP. Before running the model, the climate and terrain data were linearly interpolated to make the data regular with a specified time step of 25 years and a distance step of 250 m along rivers.

The SMARC simulations have the following sequence at each time step: (1) Calculate the potential ecological niche distribution of the taxa at that time by applying the temperature lapse rate of 0.55°C/100 m (Li et al. 2013) to the temperature anomaly. (2) Simulate taxa colonization and retreat along the terrain. When a taxon is not yet present it can establish in the terrain with a probability of 80% and colonizes the lowest potential position with a 1% chance. Without seed dispersal limitation in the "Elevation-only" mode, the potential cells can be colonized with a chance of 80%. Alternatively, in the "Terrain" mode, a dispersal limitation can be set to 100 m/year (Svenning and Sandel 2013, Snell and Cowling 2015, Tiebel et al. 2020), ignoring complex diffusion patterns and differences among species, for simplification. When a taxon has colonized an area, the probability of it reaching novel positions depends on its median distributional breadth (calculated by the absolute range divided by the median of observations). The colonization probability is moderated by assuming that dispersal ability increases with the number of currently colonized positions (qualitatively for > 1 and ≤ 10 positions, probability is doubled and for > 10 positions, it becomes three times more likely). If it advances, it reaches at least one step in elevation toward the maximum distance. The same procedure applies for retreating to lower elevations. Extinction for environmental conditions outside the species' niche is harsh at both edges. (3) Compute the presence and absence of taxa in the catchment of the lake. If the upper limit of the simulated distribution range of a considered taxon is above the lake elevation, we use 1 to represent presence in the catchment and 0 if it is absent.

We repeated the simulations 30 times for each lake. We restricted model evaluation to those 74 taxa with an abundance > 0.03% in the sedaDNA proxy because rare taxa or taxa with low biomass do not yield a reliable signal in the proxy record. The similarity and correlations are calculated using the simple matching coefficient and corresponding permutation test. We conducted a sensitivity analysis to assess the robustness of the findings to various modeling parameters. We find that simulation results are relatively robust to parameter changes for mid-to-lowland taxa, which exist in a relatively wide range of niches, and will not easily go extinct in the regional environment.

For a more detailed description of the protocol, sensitivity analyses, and workflow of the SMARC model, see the Text S2, S3, S4 of Appendix S1.

2.7 | Statistical Analyses

All statistical analyses were performed in R 4.1.0 (R Core Team 2021). To allow a comparison of Ximen sedaDNA records with Naleng, and to obtain normalized count data, we rarefied the data based on the minimum number of counts (6652) 100 times. Both rarefied datasets were averaged in one-thousand-year increments to achieve the same temporal resolution. Before

analyzing the vegetation trajectory of changes, a Box-Cox-chord transformation with exponent 0 was applied to the community compositional data to reduce the skewness of many zeros and obtain a double-zero asymmetrical matrix (Legendre and Borcard 2018). Species were grouped according to their mean maximum elevation value, and changes in richness for the different subgroups were estimated to show trends in the taxa within different biotopes. Principal component analysis (PCA) was used to plot community trajectory changes, using the 'rda' function of the "vegan" package (Oksanen et al. 2022).

All statistical analyses were performed in R 4.1.0 (R Core Team 2021). To allow a comparison of Ximen sedaDNA records with Naleng, and to obtain normalized count data, we rarefied the data based on the minimum number of counts (6652) 100 times (https://github.com/StefanKruse/R_Rarefaction). The mean values of the 100 resampled data were used for further analysis. To facilitate a visual comparison of how taxa change through time in different records, the 'strat.plot' function from the "rioja" package (Juggins 2020) was used to produce barplots and the stratigraphic diagram for all shared taxa. A constrained hierarchical cluster analysis was performed with the 'dist' and 'chclust' functions by sample depth (Grimm 1987). Both rarefied datasets were averaged in one-thousand-year increments to achieve the same temporal resolution. Before analyzing the vegetation trajectory of changes, a Box-Cox-chord transformation with exponent 0 was applied to the community compositional data to reduce the skewness of many zeros and obtain a double-zero asymmetrical matrix (Legendre and Borcard 2018). Species were grouped according to their mean maximum elevation value, and changes in richness for the different subgroups were estimated to show trends in the taxa within different biotopes. Principal component analysis (PCA) was used to plot community trajectory changes, using the 'rda' function of the "vegan" package (Oksanen et al. 2022). The Pearson correlations of PCA1 scores and trajectory segments between simulation and proxy were computed using the 'cor.test' function in the "stats" package (www.r-project.org). The similarity and correlations of taxa between the sedaDNA and SMARC model are calculated using the simple matching coefficient (SMC) and corresponding permutation test.

3 | Results

3.1 | SedaDNA Plant Metabarcoding From Lake Ximen (New) Compared to Lake Naleng

After bioinformatic filtering of the raw sequencing data, 13,648,770 and 5,405,425 sequence counts were obtained from the 135 (270 PCR replicates) and 71 (138 PCR replicates) sediment samples from Lakes Ximen and Naleng, respectively. Aligning the sequences with the East Tibetan reference database resulted in 192 terrestrial Spermatophyta amplicon sequence variants (for simplification here called taxa) belonging to 46 families with a 100% best-match identity (Appendix S2). Among them, 30 taxa were identified at the family and tribe level, 113 taxa at the genus level, and 49 taxa at the species level.

The LGM and late glacial (18–14calka BP) plant metabarcoding records of Lakes Ximen and Naleng are dominated by taxa

that currently occur in high-alpine sparse vegetation including Saxifraga, Meconopsis, Rhodiola, Pedicularis, Oxytropis, Ranunculus, Saussurea subgen. Eriocoryne, Polygonum, Carex, and Poa (Figure 2). A strong vegetation turnover is inferred between 14 and 9 cal ka BP when many lowland taxa colonized the catchments including Salix, Lonicera, Spiraea, Picea, and Betula. While most trees and shrubs jointly colonized Lake Naleng around 14 cal ka BP, the colonization at Ximen occurred successively (Figures 2 and 3d). The early- to mid-Holocene vegetation is characterized by high values for Picea and thermophilous shrubs like Rhododendron, Spiraeae, and Lonicera. After 8 cal ka BP, upland taxa start to increase in Lake Ximen and, slightly less, in Naleng. In the late Holocene, lowland woody taxa retreated from the catchment in Ximen, while those at Lake Naleng remained relatively stable. Further, high-alpine taxa reappeared in both catchments, particularly at Lake Ximen (Figures 2 and 3b).

Long-term richness changes in Lakes Ximen and Naleng show similar overall trends (Figure 3a). Lake Naleng shows rapid recolonization by lowland taxa (<4000 ma.s.l.) after deglaciation compared with Lake Ximen (Figure 3d). The Lake Ximen record reveals an earlier late-Holocene increase of alpine taxa (>4800 ma.s.l.) compared with Lake Naleng (Figure 3b). There is a clear shift at 14 cal ka BP from high taxa elevation maxima and low mean plant heights at both sites (Figure 3e,f).

These general patterns of compositional change are reflected by the results of the trajectory analyses using a joint PCA for Lake Ximen and Lake Naleng samples summarized on 1ka timeslices (Figure 4a,c). PCA axes 1 and 2 explain 21.6% and 10.6% of the variance, respectively. Both trajectories show a generally similar trend on PCA1 reflecting elevation gradients in the taxa distribution. Both trajectories start from low values during the glacial period, but while Lake Naleng PCA1 axis scores increase suddenly at 14 calka BP, Lake Ximen scores increase more gradually from 14 to 9 calka BP. Both trajectories reach their PCA1 maximum during the early and mid-Holocene and show a reverse during the late Holocene. While PCA2 scores for glacial samples are similar to PCA1, the PCA2 scores for Lake Ximen emphasize the differences in the trajectories during warm periods, that is, the Bölling/Alleröd and early to mid-Holocene. Interestingly, Lake Naleng PCA2 scores approach those of Lake Ximen during the Younger Dryas and late Holocene cold periods.

3.2 | SMARC Simulation for Lake Ximen Compared to Lake Naleng

We ran the SMARC model for 148 comparisons in "Terrain" and "Elevation-only" modes. There is a significant match between the "Terrain" simulation results and the sedaDNA data for 33.8% taxa, among which, 10 out of 16 woody taxa have significant correlations. Overall, the model-proxy similarities are better for the "Terrain" simulations compared to "Elevation-only" mode. This applies especially to lowland thermophilous woody taxa, that is, those that have an upper distribution elevation of <4200 m, where 7 out of 8 taxa in Lake Ximen and 5 out of 8 taxa in Lake Naleng showed an improvement respectively, followed by cushion and rosette taxa. However, similarities did not



FIGURE 2 | Stratigraphic plots showing the relative abundance (%) of terrestrial plant sedaDNA for shared taxa from Lakes Ximen and Naleng. Only shared taxa with 100% match to a customized reference database, frequency > 3 (present in at least 3 samples) and abundance > 0.02% in each lake are shown. The taxa are shown on sequence level. Taxa names are colored as follows: Cushion and rosette taxa (gray), forbs (orange), graminoids (yellow), shrubs (red), and trees (blue). The dots between the stratigraphic plots represent the mean value of the species elevation maximum in the species list corresponding to sequences.

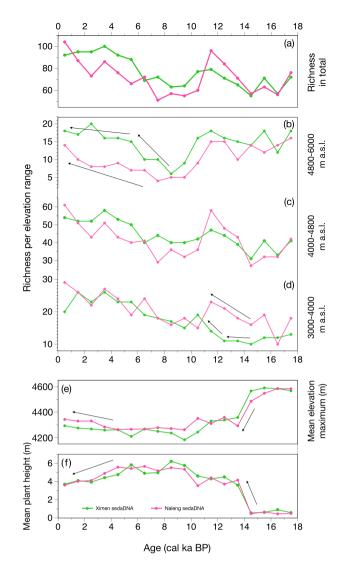


FIGURE 3 | Comparison of long-term richness and traits change between Lakes Ximen (green line) and Naleng (pink line). (a) Total plant richness. (b) Upland taxa assembly after the early-Holocene warming was faster at Lake Ximen than at Lake Naleng. (c, d) Mid- and low-elevation taxa show rapid richness increase after deglaciation at Lake Naleng due to good connectivity to refugia but a delayed pattern at Lake Ximen. (e) Mean taxa elevation maximum decreased strongly around 14calka BP. (f) Mean plant height increased strongly after 14calka BP and slightly decreased after 8 calka BP.

improve for the upland woody taxa, that is, those that have upper elevation limits of > 4200 m, including Saliceae, *Dasiphora*, and *Hippophae* (Figure 5).

Taking the lowland taxon *Picea* as an example, when the "Terrain" mode is used, the simulated colonization is much delayed at Lake Ximen due to the long distance to glacial lowland refugia but only slightly delayed at Lake Naleng because of the steep downstream terrain and much shorter distance to lowland (Figure 1c). Compared to the "Elevation-only" mode, the similarity between simulation and sedaDNA proxy improved to 91.7% (p<0.001) for Lake Naleng and to 72.2% (p=0.007) for Lake Ximen in the "Terrain" mode (Figure 6a–d). For high alpine taxa, such as

Saxifraga.1, the "Terrain" and "Elevation-only" modes present similar results (Figure 6e–h, Appendix S1: Figure S1.2 e–h).

We used the simulations from all 126 taxa since 18 calka BP to set up compositional presence/absence time-series datasets to implement trajectory analysis. The "Terrain" mode reproduced the peculiarities of the Ximen and Naleng trajectories (Figure 4b) but the "Elevation-only" mode simulations did not (Appendix S1: Figure S1.1 b). For example, the trajectory analyses portray longer segments for Lake Naleng compared to Lake Ximen after 14calka BP, which are seen in the "Terrain" mode but not so well in the "Elevation-only" mode. Likewise, the Lake Ximen reversed trajectory reflecting the late Holocene cooling, which is not as obvious for Lake Naleng, is also better captured by the "Terrain" mode. This is confirmed by the correlation tests of the PCA1 scores (Ximen cor = 0.806, p < 0.001; Naleng cor = 0.959, p < 0.001) and trajectory segments (Ximen cor = 0.520, p = 0.032; Naleng cor = 0.609, p = 0.009) between the sedaDNA and the "Terrain" mode simulations (Figure 4c,d).

4 | Discussion

4.1 | Alpine Taxa in the Glacial Vegetation and Recolonization During the Late Holocene

SedaDNA and simulation results consistently indicate that taxa of sparse alpine vegetation, such as *Rhodiola*, *Meconopsis*, *Saxifraga*, *Saussurea* subgen. *Eriocoryne*, *Oxygraphis*, *Draba*, and *Galegeae*, dominated the catchments of both lakes Ximen and Naleng during the LGM until about 14 cal ka BP. This is in agreement with pollen records from the same cores (Kramer et al. 2010a; Herzschuh et al. 2014) and other pollen records from the eastern TP (Wischnewski et al. 2011). The sedaDNA record, in contrast to the pollen record, is not impacted by arboreal plant material originating from the lowlands and transported upslope by topographic winds (Herzschuh 2007). This confirms the local origin of the aDNA source (Pedersen et al. 2013).

A similar vegetation composition in the Lake Naleng and Lake Ximen catchments is indicated by the clustering of samples in ordination space (Figure 4a) and the consistency between the simulation and proxy evidence. Our high-resolution taxonomic data reveal a widespread, homogenous Tibetan glacial flora whose present-day distribution range is mainly in the upper alpine region. The inferred traits of the identified taxa of low mean plant height, high-elevation habitat, and cushion and rosette growth forms (Figure 3e,f) further support a cold and dry climate during the glacial period (Herzschuh et al. 2023). We were able to retrieve many taxa from many samples using sedaDNA, which indicates that they occurred at both sites with sufficiently high biomass during the LGM. This is further evidence that populations were more widely distributed and had better connectivity than today. Compared to the present, this cold-adapted flora was compositionally similar but richer; it does not represent a strongly impoverished relict flora in a restricted area. This aligns with the perspective that the TP was not covered by a massive ice shield but rather hosted several localized mountain glaciers (Shi, Zheng, and Li 1992).

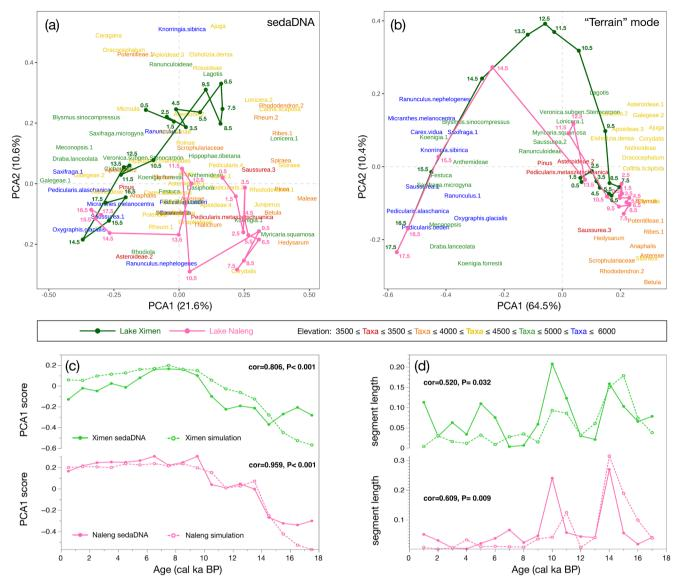


FIGURE 4 | Biplots of ordination-based trajectory analyses of sedaDNA proxy and species migration along river corridors (SMARC) "Terrain" mode simulation results. (a, b) Each line represents a trajectory, with time-slice ages labeled (calka BP). The colors of the taxa labels are determined by their mean elevation maximum. Both biplots show a gradient from high-elevation taxa on the left to low-elevation taxa on the right. Comparison of sedaDNA proxy and "Terrain" mode simulation for (c) principal component analysis axis 1 (PCA1) scores and (d) segment lengths and showing Pearson's r of correlation analysis (cor) and associated p-value. All results point to a similar community trend in proxy and model data.

The vegetation shows similarities with the Eurasian-Beringian glacial vegetation (Willerslev et al. 2014; Courtin et al. 2021; Huang et al. 2021; Wang et al. 2021). Herbaceous plants were the dominant plant group with forbs more abundant than graminoids. The proportion of trees and shrubs is very low. Both forbs and graminoids are more species-rich than previously considered with communities mainly composed of Bistorta, Artemisia, Saxifraga, Pedicularis, Draba, Potentilla, Ranunculus, Salix, Caltha, Carex, Festuca, Poa, and Elymus. This indicates that the vegetation was homogenous in the LGM, and some cold-adapted species ranges are larger during glacials due to their spread to lowland areas (Stewart et al. 2010).

Our results also consistently indicate that some of these glacial flora taxa reappeared during the Late Holocene (Figures 2 and 4a) when the climate became colder and drier (Herzschuh

et al. 2023). These cold-resistant, xerophilous taxa often inhabit alpine gravel slopes and other specific patchy habitats (Xu, Li, and Sun 2014). Interestingly, they appeared earlier and with higher richness in Lake Ximen compared to Lake Naleng during the late-Holocene cooling (Figure 3b). This points to a better connectivity to upland refugia for the Lake Ximen site. Lake Ximen's catchment has substantial nival and subglacial habitats which may have served as refugia for high-alpine flora during the warm early and mid-Holocene (Figure 1d). Such habitats are lacking in Lake Naleng's catchment, which made species more susceptible to extirpation. This implies that late Holocene recolonizations of the Lake Ximen site by alpine plants occurred randomly from other high alpine "islands" where populations survived.

This interpretation of the sedaDNA proxy is confirmed by the SMARC simulation (Figure 6e-h). Hence, our results

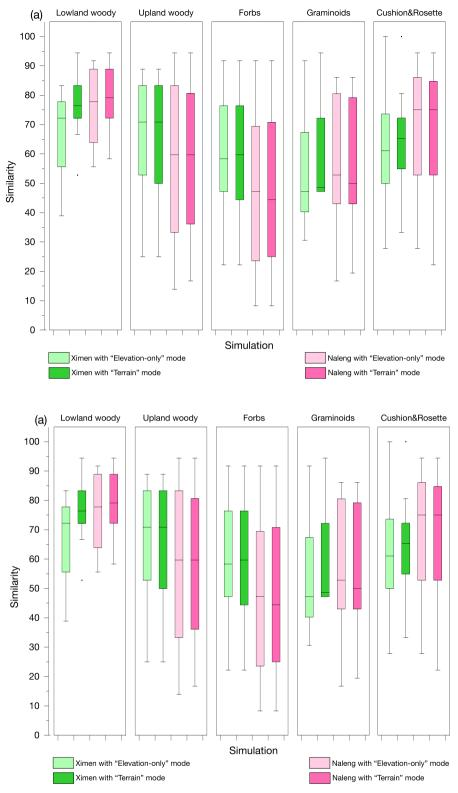


FIGURE 5 | Comparison of species migration along river corridors (SMARC) model results of "Elevation-only" mode and "Terrain" mode for certain growth forms. (a) Boxplot of similarity between SMARC simulation results and sedaDNA proxy. Compared to "Elevation-only" mode (paler shading), the similarity improved with the "Terrain" mode only for Lake Ximen, particularly for lowland woody taxa, followed by cushion and rosette taxa. (b) Barplots of the percentage of taxa for which the proxy-model agreement improved/worsened for "Terrain" mode and "Elevation-only" mode. There is an improvement for most lowland woody taxa.

support the proposed recurrent pattern of glacial expansion and interglacial contraction, known as the "sky island" system. Phylogeographic studies of glacial plant taxa have

revealed highly random haplotypes with low genetic differentiation among populations but high genetic differentiation within populations (Luo et al. 2016). The slight late-Holocene

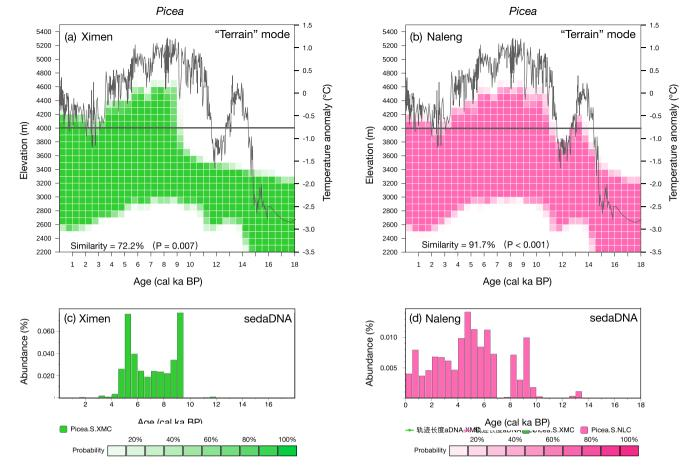


FIGURE 6 | Elevation range changes of *Picea* and *Saxifraga* in species migration along river corridors (SMARC) model "Terrain" mode simulations (30 runs) since 18 cal ka BP compared to the relative abundance in sedaDNA proxy data for Lake Ximen and Lake Naleng. (a–d) *Picea*, a lowland woody taxa, shows a migration lag caused by poor connectivity to distant lowland due to the gentle downstream terrain at Lake Ximen. (e–h) Alpine *Saxifraga.1* reappeared earlier in Lake Ximen compared with Lake Naleng in the late Holocene due to good connectivity to steep upstream terrain.

expansion has often been ignored in past phylogeographic studies (You et al. 2018). This may have obscured the global-interglacial phylogenetic signal, further underlining the relevance of proxy time series.

4.2 | Woody Taxa Migration out of Glacial Refugia in Uplands

Our sedaDNA proxy provides the first paleoecological evidence that several woody plant taxa had refugia on the TP during the LGM. This means that these taxa either survived the LGM directly in the catchments of the studied lakes, such as *Salix* or *Dasiphora*, or they quickly recolonized the catchments after 14 cal ka BP from nearby refugia, such as *Hippophae* and *Caragana*. These taxa are cold-tolerant pioneer species that can survive in glacier- or permafrost-impacted regions (Schlütz and Lehmkuhl 2009), and some of them can reproduce asexually in extremely harsh environments (Bhagwat and Willis 2008). This is reflected in our simulations where both the "Terrain" mode and "Elevation-only" mode are almost indistinguishable in reproducing the proxy-based species dynamics (Figure 5). This suggests that postglacial migration was not constrained by the complex downstream terrain, supporting the idea that

these taxa either persisted in situ or in nearby upland glacial microrefugia, undergoing localized expansion during interglacial or post-glacial periods. Also, phylogeographic studies of these taxa show that their upland populations have higher nucleotide and haplotypic diversities than those from the lowland edge of the TP and often have exclusive haplotypes on the TP platform (Wang et al. 2010; Ma et al. 2014), consistent with our inference of upland refugia.

4.3 | Woody Taxa Migration out of Glacial Refugia at the Edge of the TP

Based on our sedaDNA and SMARC evidence we conclude that thermophilous woody taxa including *Picea*, *Betula*, *Sibiraea*, *Spiraea*, and some species of *Rhododendron* migrated from low-land refugia to the Ximen and Naleng catchments in response to postglacial warming. Our results are in line with molecular evidence from phylogeographic studies (Meng et al. 2007; Chen and Lou 2019; Khan et al. 2018; Fu et al. 2016). For these taxa, higher haplotype diversity is observed in the lowland refugial populations at the eastern edge of the TP compared with the upland populations, pointing to a bottleneck and founder effect when colonizing upland habitats (Gugerli et al. 2001).

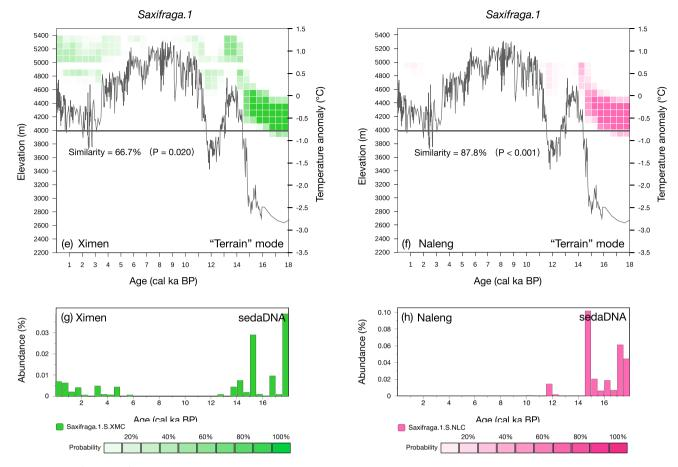


FIGURE 6 | (Continued)

The proxy data show that the upland was colonized between 13 and 10 calka BP, which is considerably later than the rapid glacier melt at around 14 calka BP documented in the Naleng and Ximen lake sediments. This suggests a lag in vegetation response to climate, indicating a disequilibrium between climate and vegetation. This disequilibrium led to the differential response to the Younger Dryas event, which was stronger for Naleng where most warm-loving taxa had already colonized but disappeared again when the climate cooled, becoming again more similar to that around Lake Ximen (Figure 4a).

Our interpretation of colonization being constrained by distance to the lowland refugia is confirmed by the simulations. For example, the similarity for woody taxa with upper elevations of < 4200 m was better for results from the "Terrain" mode compared with the "Elevation-only" mode (Figure 5). This applies not only to individual taxa but is of importance at the community level. The trajectory segment lengths of the proxy data and the "Terrain" mode simulation results show a much better fit than for the "Elevation-only" mode simulation (Figure 4b,d, Appendix S1: Figure S1.1 b,d). Hence consideration of the mountain terrain—in our case, the site-specific migration route along the rivers—represents a first-order factor for the postglacial vegetation trajectory on the TP and emphasizes the complex relationship between temperature and species assembly.

The terrain downstream of Lake Ximen is relatively gentle, while downstream of Lake Naleng is steeper. The Hengduan Mountains river valleys are characterized by nutrient-rich soil that likely served as important natural corridors for the migration of plant species (Rana et al. 2020; Holeštová and Douda 2022). The upper treeline may have been as low as 3350 ma.s.l. in the eastern TP during the LGM (Frenzel, Bräuning, and Adamczyk 2003). The distance to each study site from a corresponding location at this elevation via the river valley is only 100 km for Naleng while it is 400 km for Ximen (Figure 1). Additionally, the downstream area of Naleng is humid, while the downstream area of Ximen is more arid (and was likely even more arid during the glacial period) (Qin, Zhao, and Cao 2022).

We find that the woody taxa *Lonicera*, *Spiraea*, *Sibiraea*, *Rhododendron*, *Picea*, and *Betula* almost synchronously colonized the catchment of Naleng at 13.3–13.0 calka BP. In contrast, they successively colonized the catchment of Lake Ximen between 13.5 and 9.0 calka BP (Figure 2). For example, *Rhododendron* appeared at 13.5 calka BP at Lake Naleng while it reached Lake Ximen as late as 9.2 calka BP. Likewise, *Picea* colonization of Lake Ximen lags behind Lake Naleng. Also, there is no obvious increase of *Betula* in the northeastern TP between 14 and 11 calka BP (Zhou et al. 2010; Herzschuh et al. 2014). The sedaDNA colonization signal at 9.9 calka BP of Ximen lags behind the pollen-based regional colonization signal by more than a thousand years (Herzschuh et al. 2014). In contrast,

there is almost no lag observed for Lake Naleng (13.2 cal ka BP), which shows concomitant results for both sedaDNA and pollen (Kramer et al. 2010a; Liu et al. 2021). Hence, for these taxa, our results support the "expansion" hypothesis (Meng et al. 2007), that is, platform populations are derived from a common colonization event from the edge of the TP. This is in agreement with phylogeographic studies, which have inferred a marked founder effect (Gugerli et al. 2001).

4.4 | General Conclusions About Connectivity in Mountain Terrain and Future Changes

Our results indicate that connectivity to refugia is a first-order factor for species migration in addition to elevation-related species' climatic niches shaping the postglacial vegetation trajectory in mountainous terrain. In our study, connectivity refers to a property of landscapes, that encompasses the degree to which the landscape facilitates or impedes individuals' flows across space among resource patches (Baguette et al. 2013). This has hitherto largely been ignored when predicting mountain vegetation responses to climate change and related risk assessment.

Our modeling study indicates that dispersal-limitation may represent the key process causing migrational lags although we did not systematically assess other processes. Dispersal-limitation implies that not all suitable habitat patches will be occupied by species with corresponding niche properties (Ehrlén and Eriksson 2000) despite occurring in the regional species pools (Ozinga et al. 2005). Our study is among the first that highlights the potential influence of terrain on dispersal-related migrational lags from consistent proxy and simulation time series.

Complex mountain terrain results in uneven vegetation trajectories between sites with similar climate conditions and climate history, mainly because of differences in the connectivity to refugia. Our results indicate that even a single site can show uneven responsiveness to a warm or cold climate depending on the shape of its upstream and downstream relief. We could show that the steep terrain downstream of Lake Naleng enhances its connectivity to glacial lowland refugia. In contrast, gentle terrain over long distances, such as downstream of Lake Ximen, makes for weak connectivity to lowland refugia. For ongoing changes, this implies that colonization of mountain areas by lowland taxa will be uneven, even at a regional scale. Strongly disconnected regions such as the northeastern TP will be reached much later compared to regions with steep terrain on the southern TP.

Likewise, terrain differences among our sites defined the different connectivity to upland refugia in the past. Lake Ximen has direct connectivity to high-alpine habitats and was therefore quickly recolonized during late-Holocene cooling. In contrast, the limited upper elevation maximum in the Lake Naleng catchment restricted recolonization. High-alpine taxa have island-like distribution ranges due to mountain topography making it difficult for them to migrate to new habitats (Jump and Peñuelas 2005). In analogy to early-to-mid Holocene warming, alpine plants will be at risk of local mountain-top extinction, which will become more likely when future warming surpasses past thresholds. Relocation of subnival taxa to colder and more suitable habitats (Liang et al. 2018) making use of alpine plant

seed banks (Breman et al. 2021) may represent a last measure to conserve the rich Tibetan upland flora in natural habitats.

As sedaDNA analyses are time-consuming, only few sites have been investigate so far. However, despite this study is based on data from only two lakes on the eastern TP, our proxy data and simulations consistently show that not only are rare species affected by lagged migration but also the entire plant community. Poor connectivity to regional species pools results in complex site-specific plant assemblies and vegetation trajectories and ultimately vegetation-climate disequilibrium (Svenning, Normand, and Skov 2008). The migration lag of lowland taxa is a major factor in vegetation-climate millennial-scale disequilibrium (Svenning, Normand, and Skov 2008). This might be the reason for the observed strong vegetation lags in remote areas such as Chukotka (Herzschuh et al. 2016) or northern Eurasia (Svenning and Skov 2004).

Author Contributions

Wei Shen: conceptualization (equal), data curation (lead), formal analysis (lead), funding acquisition (equal), investigation (lead), methodology (equal), software (equal), validation (equal), visualization (lead), writing - original draft (lead), writing - review and editing (lead). Stefan Kruse: formal analysis (equal), funding acquisition (equal), methodology (equal), software (lead), supervision (equal), validation (equal), writing - original draft (equal), writing - review and editing (equal). Sisi Liu: writing - review and editing (equal). Kathleen Stoof-Leichsenring: conceptualization (equal), data curation (equal), project administration (equal), resources (equal), supervision (equal), validation (equal), writing - review and editing (equal). Ingolf Kühn: validation (equal), writing - review and editing (equal). Wenjia Li: visualization (supporting), writing - review and editing (lead). Xianyong Cao: writing - review and editing (equal). Zhi-Rong **Zhang:** resources (equal), writing – review and editing (supporting). Chun-Xia Zeng: resources (equal), writing - review and editing (supporting). Jun-Bo Yang: funding acquisition (supporting), resources (equal), writing - review and editing (equal). De-Zhu Li: funding acquisition (supporting), resources (equal), writing - review and editing (equal). Ulrike Herzschuh: conceptualization (lead), data curation (lead), formal analysis (lead), funding acquisition (lead), investigation (lead), methodology (lead), project administration (lead), resources (lead), software (lead), supervision (lead), validation (lead), visualization (lead), writing - original draft (lead), writing - review and editing (lead).

Acknowledgements

We acknowledge Jérémy Courtin for help with OBITools, Sarah Gwen Olischläger, and Janine Klimke for guidance with labwork, and Cathy Jenks for English proofreading. The terrain data is a profile of DEM data provided by the Geospatial Data Cloud site, Computer Network Information Center, Chinese Academy of Sciences (http://www.gscloud.cn). This work was supported by the institutional funds of AWI, the Chinesisch-Deutsche Zentrum für Wissenschaftsförderung (Grant M0359 to U.H.), the German Research Foundation (DFG Grant 410561986 to S.K.), and the China Scholarship Council (Grant 201908130164 to W.S.). Further support came from the Science and Technology Basic Resources Investigation Program of China (Grant 2021FY100200), and the Large-scale Scientific Facilities of the Chinese Academy of Sciences (Grant No.2017-LSF-GBOWS-02). Open Access funding enabled and organized by Projekt DEAL.

Conflicts of Interest

The authors declare no conflicts of interest.

Data Availability Statement

The raw NGS sequencing data that support the findings of this study have been archived in the European Nucleotide Archive (ENA) with the accession code: PRJEB72448. The data processing process of the OBITools pipeline and merging, denoising, and rarefaction was stored at Zenodo: https://doi.org/10.5281/zenodo.10794022. SMARC Model v1.0 is available on Zenodo: https://doi.org/10.5281/zenodo.10732098. The filtered sedaDNA datasets and statistical analyses during this study are provided in Supporting Information.

References

- Alexander, J. M., L. Chalmandrier, J. Lenoir, et al. 2018. "Lags in the Response of Mountain Plant Communities to Climate Change." *Global Change Biology* 24: 563–579.
- Alsos, I. G., Y. Lammers, N. G. Yoccoz, et al. 2018. "Plant DNA Metabarcoding of Lake Sediments: How Does It Represent the Contemporary Vegetation." *PLoS One* 13, no. 4: e0195403.
- Baguette, M., S. Blanchet, D. Legrand, V. M. Stevens, and C. Turlure. 2013. "Individual Dispersal, Landscape Connectivity and Ecological Networks." *Biological Reviews* 88: 310–326.
- Bhagwat, S. A., and K. J. Willis. 2008. "Species Persistence in Northerly Glacial Refugia of Europe: A Matter of Chance or Biogeographical Traits?" *Journal of Biogeography* 35: 464–482.
- Boyer, F., C. Mercier, A. Bonin, Y. L. Bras, P. Taberlet, and E. Coissac. 2016. "Obitools: A Unix-Inspired Software Package for DNA Metabarcoding." *Molecular Ecology Resources* 16: 176–182.
- Breman, E., D. Ballesteros, E. Castillo-Lorenzo, et al. 2021. "Plant Diversity Conservation Challenges and Prospects—The Perspective of Botanic Gardens and the Millennium Seed Bank." *Plants* 10: 2371.
- Breshears, D. D., T. E. Huxman, H. D. Adams, C. B. Zou, and J. E. Davison. 2008. "Vegetation Synchronously Leans Upslope as Climate Warms." *Proceedings of the National Academy of Sciences* 105: 11591.
- Chen, T., and A. Lou. 2019. "Phylogeography and Paleodistribution Models of a Widespread Birch (*Betula platyphylla* Suk.) Across East Asia: Multiple Refugia, Multidirectional Expansion, and Heterogeneous Genetic Pattern." *Ecology and Evolution* 9: 7792–7807.
- Courtin, J., A. A. Andreev, E. Raschke, et al. 2021. "Vegetation Changes in Southeastern Siberia During the Late Pleistocene and the Holocene." *Frontiers in Ecology and Evolution* 9: 625096.
- Dahl, E. 1987. "The Nunatak Theory Reconsidered." *Ecological Bulletins* 38: 77–94.
- Dallmeyer, A., T. Kleinen, M. Claussen, N. Weitzel, X. Cao, and U. Herzschuh. 2022. "The Deglacial Forest Conundrum." *Nature Communications* 13: 6035.
- Dullinger, S., W. Willner, C. Plutzar, et al. 2012. "Post-Glacial Migration Lag Restricts Range Filling of Plants in the European Alps." *Global Ecology and Biogeography* 21: 829–840.
- Dykoski, C., R. Edwards, H. Cheng, et al. 2005. "A High-Resolution, Absolute-Dated Holocene and Deglacial Asian Monsoon Record From Dongge Cave, China." *Earth and Planetary Science Letters* 233: 71–86.
- Ehrlén, J., and O. Eriksson. 2000. "Dispersal Limitation and Patch Occupancy in Forest Herbs." *Ecology* 81: 1667–1674.
- Epp, L. S., H. H. Zimmermann, and K. R. Stoof-Leichsenring. 2019. "Sampling and Extraction of Ancient DNA From Sediments." *Methods in Molecular Biology* 1963: 31–44.
- Frenzel, B., A. Bräuning, and S. Adamczyk. 2003. "On the Problem of Possible Last-Glacial Forest-Refuge-Areas Within the Deep Valleys of Eastern Tibet." *Erdkunde* 57: 182–198.

- Fu, P.-C., Q.-B. Gao, F.-Q. Zhang, et al. 2016. "Responses of Plants to Changes in Qinghai-Tibetan Plateau and Glaciations: Evidence From Phylogeography of a *Sibiraea* (Rosaceae) Complex." *Biochemical Systematics and Ecology* 65: 72–82.
- Grimm, E. C. 1987. "CONISS: A FORTRAN 77 Program for Stratigraphically Constrained Cluster Analysis by the Method of Incremental Sum of Squares." *Computational Geosciences* 13: 13–35.
- Grimm, V., U. Berger, F. Bastiansen, et al. 2006. "A Standard Protocol for Describing Individual-Based and Agent-Based Models." *Ecological Modelling* 198: 115–126.
- Grimm, V., U. Berger, D. L. DeAngelis, J. G. Polhill, J. Giske, and S. F. Railsback. 2010. "The ODD Protocol: A Review and First Update." *Ecological Modelling* 221: 2760–2768.
- Gugerli, F., C. Sperisen, U. Büchler, et al. 2001. "Haplotype Variation in a Mitochondrial Tandem Repeat of Norway Spruce (*Picea abies*) Populations Suggests a Serious Founder Effect During Postglacial Re-Colonization of the Western Alps." *Molecular Ecology* 10: 1255–1263.
- Guisan, A., and W. Thuiller. 2005. "Predicting Species Distribution: Offering More Than Simple Habitat Models." *Ecology Letters* 8: 993–1009.
- He, K., and X. Jiang. 2014. "Sky Islands of Southwest China. I: An Overview of Phylogeographic Patterns." *Chinese Science Bulletin* 59: 585–597.
- Herzschuh, U. 2007. "Reliability of Pollen Ratios for Environmental Reconstructions on the Tibetan Plateau." *Journal of Biogeography* 34: 1265–1273.
- Herzschuh, U., H. J. B. Birks, T. Laepple, A. Andreev, M. Melles, and J. Brigham-Grette. 2016. "Glacial Legacies on Interglacial Vegetation at the Pliocene-Pleistocene Transition in NE Asia." *Nature Communications* 7: 11967.
- Herzschuh, U., T. Böhmer, C. Li, et al. 2023. "LegacyClimate 1.0: A Dataset of Pollen-Based Climate Reconstructions From 2594 Northern Hemisphere Sites Covering the Last 30 kyr and Beyond." *Earth System Science Data* 15: 2235–2258.
- Herzschuh, U., J. Borkowski, J. Schewe, S. Mischke, and F. Tian. 2014. "Moisture-Advection Feedback Supports Strong Early-to-Mid Holocene Monsoon Climate on the Eastern Tibetan Plateau as Inferred From a Pollen-Based Reconstruction." *Palaeogeography Palaeoclimatology Palaeoecology* 402: 44–54.
- Holeštová, A., and J. Douda. 2022. "Plant Species Over-Occupancy Indicates River Valleys Are Natural Corridors for Migration." *Plant Ecology* 223: 71–83.
- Huang, S., K. R. Stoof-Leichsenring, S. Liu, et al. 2021. "Plant Sedimentary Ancient DNA From Far East Russia Covering the Last 28,000 Years Reveals Different Assembly Rules in Cold and Warm Climates." Frontiers in Ecology and Evolution 9: 763747.
- Jarvis, A., E. Guevara, H. I. Reuter, and A. D. Nelson. 2008. "Hole-Filled SRTM for the Globe: Version 4: Data Grid."
- Jia, W., S. Anslan, F. Chen, et al. 2022. "Sedimentary Ancient DNA Reveals Past Ecosystem and Biodiversity Changes on the Tibetan Plateau: Overview and Prospects." *Quaternary Science Reviews* 293: 107703.
- Juggins, S. 2020. "Rioja: Analysis of Quaternary Science Data. Version 0.9–26."
- Jump, A. S., and J. Peñuelas. 2005. "Running to Stand Still: Adaptation and the Response of Plants to Rapid Climate Change." *Ecology Letters* 8: 1010–1020.
- Khan, G., F. Zhang, Q. Gao, P. Fu, Y. Zhang, and S. Chen. 2018. "Spiroides Shrubs on Qinghai-Tibetan Plateau: Multilocus Phylogeography and Palaeodistributional Reconstruction of *Spiraea alpina* and *S. mongolica* (Rosaceae)." *Molecular Phylogenetics and Evolution* 123: 137–148.

- Körner, C. 2004. "Mountain Biodiversity, Its Causes and Function." *Ambio* 33: 11.
- Kramer, A., U. Herzschuh, S. Mischke, and C. Zhang. 2010a. "Late Glacial Vegetation and Climate Oscillations on the Southeastern Tibetan Plateau Inferred From the Lake Naleng Pollen Profile." *Quaternary Research* 73: 324–335.
- Kramer, A., U. Herzschuh, S. Mischke, and C. Zhang. 2010b. "Holocene Treeline Shifts and Monsoon Variability in the Hengduan Mountains (Southeastern Tibetan Plateau), Implications From Palynological Investigations." *Palaeogeography Palaeoclimatology Palaeoecology* 286: 23–41.
- Legendre, P., and D. Borcard. 2018. "Box–Cox-Chord Transformations for Community Composition Data Prior to Beta Diversity Analysis." *Ecography* 41: 1820–1824.
- Lehmkuhl, F. 1998. "Extent and Spatial Distribution of Pleistocene Glaciations in Eastern Tibet." *Quaternary International* 45–46: 123–134.
- Li, X., L. Wang, D. Chen, K. Yang, B. Xue, and L. Sun. 2013. "Near-Surface Air Temperature Lapse Rates in the Mainland China During 1962–2011." *Journal of Geophysical Research: Atmospheres* 118: 7505–7515.
- Liang, Q., X. Xu, K. Mao, et al. 2018. "Shifts in Plant Distributions in Response to Climate Warming in a Biodiversity Hotspot, the Hengduan Mountains." *Journal of Biogeography* 45: 1334–1344.
- Liu, J., R. I. Milne, G.-F. Zhu, et al. 2022. "Name and Scale Matter: Clarifying the Geography of Tibetan Plateau and Adjacent Mountain Regions." *Global and Planetary Change* 215: 103893.
- Liu, S., S. Kruse, D. Scherler, et al. 2021. "Sedimentary Ancient DNA Reveals a Threat of Warming-Induced Alpine Habitat Loss to Tibetan Plateau Plant Diversity." *Nature Communications* 12: 2995.
- Liu, Z., J. Zhu, Y. Rosenthal, et al. 2014. "The Holocene Temperature Conundrum." *Proceedings of the National Academy of Sciences* 111: E3501–E3505.
- Luo, D., J.-P. Yue, W.-G. Sun, et al. 2016. "Evolutionary History of the Subnival Flora of the Himalaya-Hengduan Mountains: First Insights From Comparative Phylogeography of Four Perennial Herbs." *Journal of Biogeography* 43: 31–43.
- Ma, Y.-Z., Z.-H. Li, X. Wang, B.-L. Shang, G.-L. Wu, and Y.-J. Wang. 2014. "Phylogeography of the Genus Dasiphora (Rosaceae) in the Qinghai-Tibetan Plateau: Divergence Blurred by Expansion." *Biological Journal of the Linnean Society* 111: 777–788.
- Meier, E. S., H. Lischke, D. R. Schmatz, and N. E. Zimmermann. 2012. "Climate, Competition and Connectivity Affect Future Migration and Ranges of European Trees." *Global Ecology and Biogeography* 21: 164–178.
- Meng, L., R. Yang, R. J. Abbott, G. Miehe, T. Hu, and J. Liu. 2007. "Mitochondrial and Chloroplast Phylogeography of *Picea crassifolia* Kom. (Pinaceae) in the Qinghai-Tibetan Plateau and Adjacent Highlands." *Molecular Ecology* 16: 4128–4137.
- Mountain Research Initiative EDW Working Group. 2015. "Elevation-Dependent Warming in Mountain Regions of the World." *Nature Climate Change* 5: 424–430.
- Oke, O. A., and K. A. Thompson. 2015. "Distribution Models for Mountain Plant Species: The Value of Elevation." *Ecological Modelling* 301: 72–77.
- Oksanen, J., G. L. Simpson, F. G. Blanchet, et al. 2022. "Vegan: Community Ecology Package." https://cran.r-project.org/web/packages/vegan/index.html.
- Ozinga, W. A., J. H. J. Schaminée, R. M. Bekker, et al. 2005. "Predictability of Plant Species Composition From Environmental Conditions Is Constrained by Dispersal Limitation." *Oikos* 108: 555–561.

- Parducci, L., K. D. Bennett, G. F. Ficetola, et al. 2017. "Ancient Plant DNA in Lake sediments." *New Phytologist* 214: 924–942.
- Pavoine, S., and M. B. Bonsall. 2011. "Measuring Biodiversity to Explain Community Assembly: A Unified Approach." *Biological Reviews* 86: 792–812.
- Pedersen, M. W., A. Ginolhac, L. Orlando, et al. 2013. "A Comparative Study of Ancient Environmental DNA to Pollen and Macrofossils From Lake Sediments Reveals Taxonomic Overlap and Additional Plant Taxa." *Quaternary Science Reviews* 75: 161–168.
- Qin, F., Y. Zhao, and X. Cao. 2022. "Biome Reconstruction on the Tibetan Plateau Since the Last Glacial Maximum Using a Machine Learning Method." *Science China Earth Sciences* 65: 518–535.
- R Core Team. 2021. "R: A Language and Environment for Statistical Computing–R Found. Stat. Comput."
- Rana, H. K., D. Luo, S. K. Rana, and H. Sun. 2020. "Geological and Climatic Factors Affect the Population Genetic Connectivity in *Mirabilis himalaica* (Nyctaginaceae): Insight From Phylogeography and Dispersal Corridors in the Himalaya-Hengduan Biodiversity Hotspot." *Frontiers in Plant Science* 10: 1721.
- Rana, S. K., D. Luo, H. K. Rana, A. R. O'Neill, and H. Sun. 2021. "Geoclimatic Factors Influence the Population Genetic Connectivity of *Incarvillea arguta* (Bignoniaceae) in the Himalaya–Hengduan Mountains Biodiversity Hotspot." *Journal of Systematics and Evolution* 59: 151–168.
- Schalow, E. 1921. "Die Verbreitung der Schlesischen Stromtalpflanzen." Verh. Bot. Vereins Prov. Brandenburg 63: 20–30.
- Schlütz, F., and F. Lehmkuhl. 2009. "Holocene Climatic Change and the Nomadic Anthropocene in Eastern Tibet: Palynological and Geomorphological Results From the Nianbaoyeze Mountains." *Ouaternary Science Reviews* 28: 1449–1471.
- Shakun, J. D., P. U. Clark, F. He, et al. 2012. "Global Warming Preceded by Increasing Carbon Dioxide Concentrations During the Last Deglaciation." *Nature* 484: 49–54.
- Shi, Y., B. Zheng, and S. Li. 1992. "Last Glaciation and Maximum Glaciation in the Qinghai-Xizang (Tibet) Plateau: A Controversy to M. Kuhle's Ice Sheet Hypothesis." *Chinese Geographical Science* 2: 293–311.
- Snell, R. S., and S. A. Cowling. 2015. "Consideration of Dispersal Processes and Northern Refugia Can Improve our Understanding of Past Plant Migration Rates in North America." *Journal of Biogeography* 42: 1677–1688.
- Stewart, J. R., A. M. Lister, I. Barnes, and L. Dalén. 2010. "Refugia Revisited: Individualistic Responses of Species in Space and Time." *Proceedings of the Royal Society B: Biological Sciences* 277: 661–671.
- Sun, H., J. Zhang, T. Deng, and D. E. Boufford. 2017. "Origins and Evolution of Plant Diversity in the Hengduan Mountains, China." *Plant Diversity* 39: 161–166.
- Svenning, J.-C., S. Normand, and F. Skov. 2008. "Postglacial Dispersal Limitation of Widespread Forest Plant Species in Nemoral Europe." *Ecography* 31: 316–326.
- Svenning, J.-C., and B. Sandel. 2013. "Disequilibrium Vegetation Dynamics Under Future Climate Change." *American Journal of Botany* 100: 1266–1286.
- Svenning, J.-C., and F. Skov. 2004. "Limited Filling of the Potential Range in European Tree Species." *Ecology Letters* 7: 565–573.
- Taberlet, P., E. Coissac, F. Pompanon, et al. 2007. "Power and Limitations of the Chloroplast *trnL* (UAA) Intron for Plant DNA Barcoding." *Nucleic Acids Research* 35: e14.
- Thuiller, W., S. Lavorel, M. B. Araújo, M. T. Sykes, and I. C. Prentice. 2005. "Climate Change Threats to Plant Diversity in Europe." *Proceedings of the National Academy of Sciences* 102: 8245–8250.

Tiebel, K., F. Huth, N. Frischbier, and S. Wagner. 2020. "Restrictions on Natural Regeneration of Storm-Felled Spruce Sites by Silver Birch (Betula Pendula Roth) Through Limitations in Fructification and Seed Dispersal." *European Journal of Forest Research* 139: 731–745.

Tierney, J. E., J. Zhu, J. King, S. B. Malevich, G. J. Hakim, and C. J. Poulsen. 2020. "Glacial Cooling and Climate Sensitivity Revisited." *Nature* 584: 569–573.

Wang, H., L. Qiong, K. Sun, et al. 2010. "Phylogeographic Structure of *Hippophae Tibetana* (Elaeagnaceae) Highlights the Highest Microrefugia and the Rapid Uplift of the Qinghai-Tibetan Plateau." *Molecular Ecology* 19: 2964–2979.

Wang, Y., M. W. Pedersen, I. G. Alsos, et al. 2021. "Late Quaternary Dynamics of Arctic Biota From Ancient Environmental Genomics." *Nature* 600: 86–92.

Willerslev, E., J. Davison, M. Moora, et al. 2014. "Fifty Thousand Years of Arctic Vegetation and Megafaunal Diet." *Nature* 506: 47–51.

Wischnewski, J., S. Mischke, Y. Wang, and U. Herzschuh. 2011. "Reconstructing Climate Variability on the Northeastern Tibetan Plateau Since the Last Lateglacial—A Multi-Proxy, Dual-Site Approach Comparing Terrestrial and Aquatic Signals." *Quaternary Science Reviews* 30: 82–97.

Xu, B., Z.-M. Li, and H. Sun. 2014. "Plant Diversity and Floristic Characters of the Alpine Subnival Belt Flora in the Hengduan Mountains, SW China." *Journal of Systematics and Evolution* 52: 271–279.

Xu, X. L., and Y. Q. Zhang. 2017. "China Meteorological Background Data Set. Data Registration and Publishing System of Data Center of Resources and Environment Science." Chinese Academy of Sciences.

You, J., X. Qin, S. Ranjitkar, et al. 2018. "Response to Climate Change of Montane Herbaceous Plants in the Genus *Rhodiola* Predicted by Ecological Niche Modelling." *Scientific Reports* 8: 5879.

Yu, H., Y. Zhang, L. Liu, W. Qi, S. Li, and Z. Hu. 2015. "Combining the Least Cost Path Method With Population Genetic Data and Species Distribution Models to Identify Landscape Connectivity During the Late Quaternary in Himalayan Hemlock." *Ecology and Evolution* 5: 5781–5791.

Zhang, C., and S. Mischke. 2009. "A Lateglacial and Holocene Lake Record From the Nianbaoyeze Mountains and Inferences of Lake, Glacier and Climate Evolution on the Eastern Tibetan Plateau." *Quaternary Science Reviews* 28: 1970–1983.

Zhou, W., S.-Y. Yu, G. S. Burr, et al. 2010. "Postglacial Changes in the Asian Summer Monsoon System: A Pollen Record From the Eastern Margin of the Tibetan Plateau." *Boreas* 39: 528–539.

Supporting Information

Additional supporting information can be found online in the Supporting Information section.