Regular online archival of images as metadata for plankton time series

Alexandra C. Kraberg¹, Helmut Spindler², Thomas Raabe², Karen H. Wiltshire¹

¹Biologische Anstalt Helgoland, Alfred Wegener Institute for Polar and Marine Research, ²AQUAECOLOGY, Oldenburg



Aims:

- Introduce Helgoland Roads (HR) data series
- Types of images archived to support HR (images as metadata)
- Means of image data archival: Introduction PLANKTON*NET (http://planktonnet.awi.de)

Introduction

Helgoland Roads Long-term data series

- started in 1962, samples taken work-daily:
 - Phytoplankton counts (Lugol fixed samples),
 - Inorganic nutrients
 - Temperature, salinity, Secchi depth
- Images archived in PLANKTON*NET and linked to Pangaea



Helgoland Roads

➤ Identify long-term changes in plankton communities

Helgoland Roads phytoplankton data

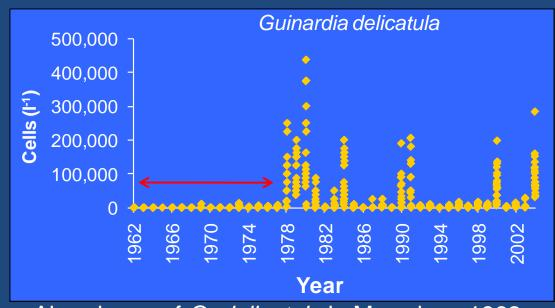
Checklist of 297 taxa (three groups with respect to ease of identification)



G. delicatula: is appearing earlier in the year since the late 70s

1. Easily identifiable species:

Guinardia delicatula: diagnostic features visible in Lugol fixed samples



Abundance of *G. delicatula* in May since 1962

Helgoland Roads phytoplankton data ctd.

2. Partially identified groups: Thalassiosira

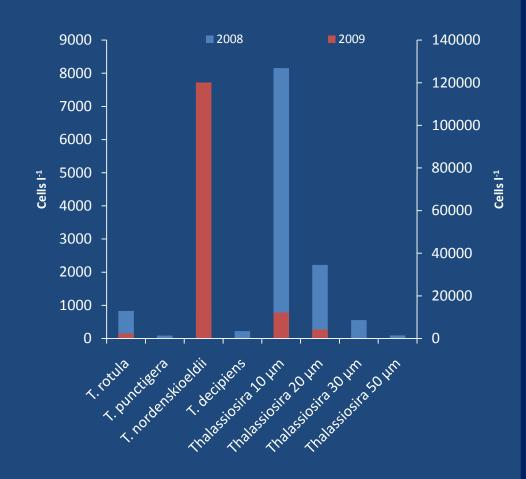




T. punctigera (Lugol)

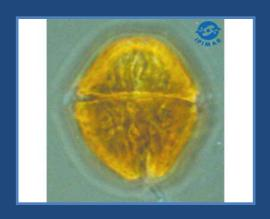
T. punctigera (Live)

- For some species diagnostic features visible in **Lugol fixed** samples
- Others grouped into size classes



Helgoland Roads phytoplankton data ctd.

3. Mostly unidentified groups in Lugol fixed samples



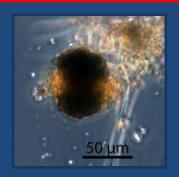
- No identifiable diagnostic features
- Count of size classes
- Size class composition varies throughout the year

Image material can aid data integration




PLANKTON*NET: Types of images

Lugol fixed images as counted for Helgoland Roads series (same magnification etc.)



Intensive taxonomic monitoring: SEMs, images of live organisms







Other supporting images



PLANKTON*NET: Types of images

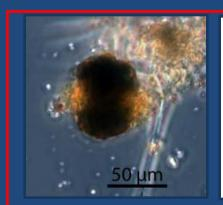
Lugol fixed images as counted for Helgoland Roads series

Purpose

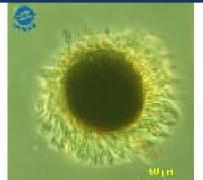
Continuity within time series



Comparability between time series



M. rubra HR



M. rubra Portugal



M. rubra Baltic

Problem: Taxonomic, diagnostic features often not visible

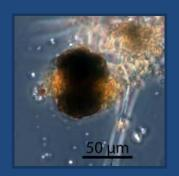
The only purpose ist the documentation of count data

Images archived for size class components as well as identified species

Challenge: how to standardize this image information?


PLANKTON*NET: Types of images


Lugol fixed images as counted for Helgoland Roads series (same magnification etc.)



Intensive taxonomic monitoring:







Other supporting images



PLANKTON*NET: Types of images ctd.

Intensive taxonomic monitoring:

SEMs

images of live organisms

Permanent slides



Purpose

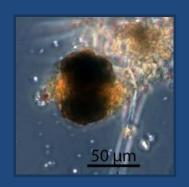
- Aim: Images in which ,traditional' diagnostic features are visible
- Authoritative taxon information
- Higher taxonomic resolution of HR

Images

are taken from additional net samples (not the Lugol fixed sample) Aim is to produce full species list for the sample


PLANKTON*NET: Types of images


Lugol fixed images as counted for Helgoland Roads series (same magnification etc.)



Intensive taxonomic monitoring: SEMs, images of live organisms







Other supporting images



Supporting image material

Stacked images

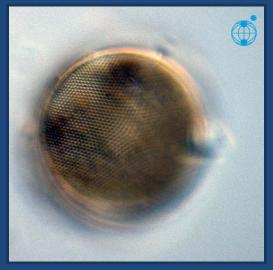
2D stack





3D stack





PLANKTON*NET

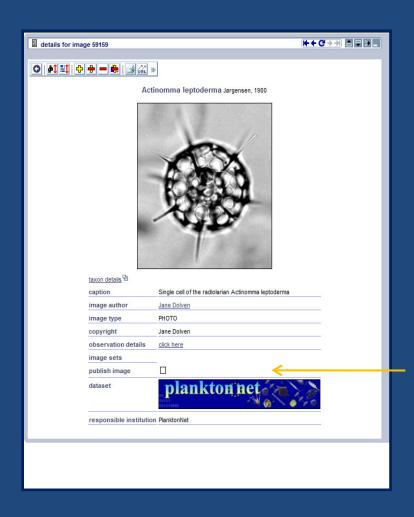
Introduction

- Online database containing 8000 publicly available images by different data providers
- Data entered as observations, with a standardized metadata protocol (Darwin core)
- Several images can be attached to one observation
- Images available in low and high resolution

Aims

- Provide authoritative taxonomic information on plankton
- Build biogeographical inventories of plankton species
- Archival of images as metadata for numerical data series

PLANKTON*NET functionality



Data describing the delivered images:

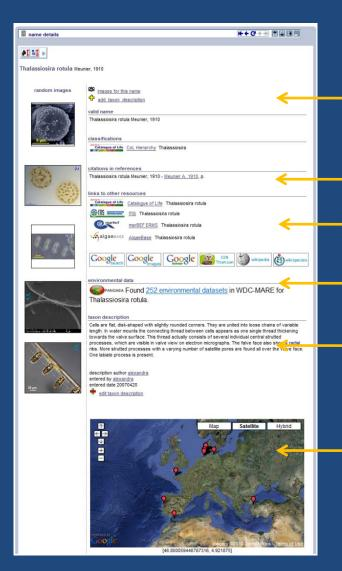
- •Image author
- Type of image
- Copyright information

- Images can be uploaded without publishing them
- User groups for image sub-sets

PLANKTON*NET functionality



PLANKTON*NET functionality: Taxon details



For each species the following information is available:

Link to all images for the taxon:

Links to original literature

Certified links to external resources

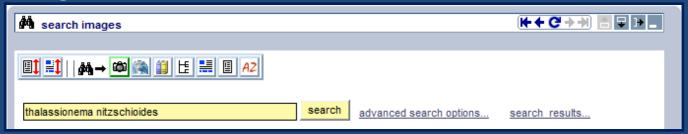
Links to numerical data in Pangaea

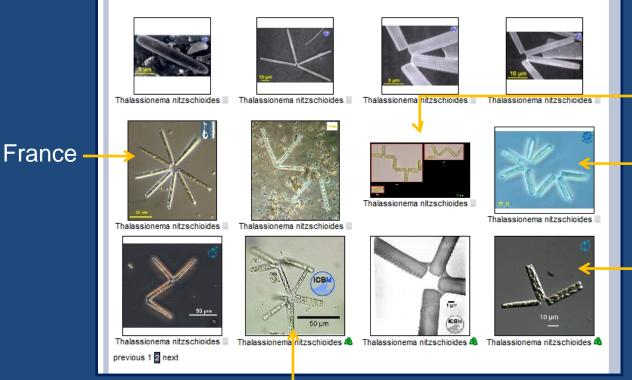
Short descriptions

Biogeographical information

PLANKTON*NET search functions

Images





USA

Portugal

Germany (Helgoland)

Germany (Wadden Sea)

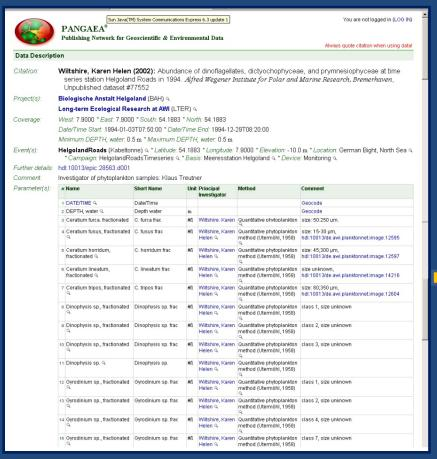
PLANKTON*NET search functions

Observations



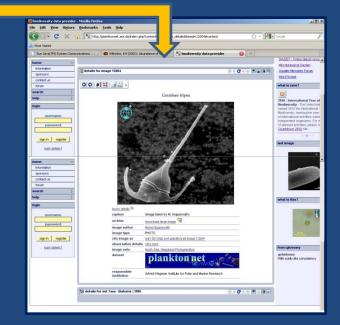


Links to Pangaea



http://www.pangaea.de

- Pangaea = one of the largest databases for environmental data in the world
- Parameter list for Helgoland linked to representative PLANKTON*NET images
- Data sets submitted to Pangaea with links to ,Lugol images'



Summary

1. Image metadata

- Misidentifications become more apparent, when comparing data
- Images facilitate taxonomic continuity within a data series
- Can take pictures of unidentified organisms for later ID by experts
- BUT: Image standardization is till an issue
- Provide documentation of components of size classes (e. g. to document seasonal differences)
- Provide material for automatic image recognition (?)

2. PLANKTON*NET

- Provision of authoritative taxonomic information to support ecological studies
- Provide reliable biogeographic information on the plankton taxa in the database → contributions by partners and external data providers