



CTD Data RV Heincke HE475

Data Processing Report

Contents

| 1 | Introduction | 1 |
|---|----------------|---|
| 2 | Workflow | 1 |
| 3 | Cruise details | 3 |
| 4 | Sensor Layout | 3 |
| 5 | Processing | 3 |
| 6 | Results | 5 |

Contact:

Gerd Rohardt

Alfred-Wegener-Institute

Am Handelshafen 12, D-27570 Bremerhaven, GERMANY

Mail: info@awi.de

Processing Agency:

FIELAX

Schleusenstr. 14, D-27568 Bremerhaven, GERMANY

Mail: info@fielax.de



1 Introduction

This report describes the processing of CTD raw data acquired by Seabird SBE 911plus CTD on board RV Heincke during expedition HE475.

2 Workflow

The different steps of processing and validation are visualized in Figure 1. The CTD raw data are delivered from Gerd Rohardt (AWI). The station book of the RV Heincke cruise is extracted from the DAVIS SHIP data base (https://dship.awi.de). The first CTD station and cast is processed manually in SBE Data Processing to configure the *.psa Seabird routines Data Conversion, Wild Edit, Bottle Summary, Split, Translate, Cell Thermal Mass, Loop Edit and Bin Average. The Seabird routines are then run in a batch job CTDjob in ManageCTD to process the complete CTD data set. The downcast of each CTD station/cast is used for further processing. In CTDjob the start record and the lowest altimeter point of the downcast is selected. With the *Utilities* → *Dship Ebook* function of ManageCTD the DAVIS SHIP station book extraction is used for getting the header information of all CTD stations/casts of the cruise. ManageCTD *Utilities* \rightarrow *Find Profile* function compares station times of the header with the entries in the station book to find out the correct naming of the stations and casts. In CTDheader in ManageCTD the header information of each CTD station/cast is displayed, controlled and corrected if necessary. CTDdespike in ManageCTD is used for a visual check of the data and to erase/interpolate spikes in the data if necessary. Additionally, a sensor pair (Temp1/Sal1 or Temp2/Sal2) is chosen for each station/cast of the RV Heincke cruise in CTDdespike.

ManageCTD *Utilities* \rightarrow *CheckDoubleSensors* controls the quality of temperature and conductivity sensors. For this purpose outliers of too high sensor pair differences could be removed. The data is then converted to spreadsheet format with dsp2odv for visualization of the data in Ocean Data View (ODV). The second visual inspection of the CTD data allows a comparison with data from other CTD casts from close-by stations to verify the oxygen sensor data. Therefore, potential reference cruise data is downloaded from PANGAEA (http://www.PANGAEA.de). The reference data is converted to *.mat format. In the ManageCTD Final Processing the CTD data is displayed together with the reference data. Bad data points, sensors or casts are interpolated or erased from the data set and filters are applied if necessary. The processed CTD data are written to text files and imported to PANGAEA (http://www.PANGAEA.de) for publication.



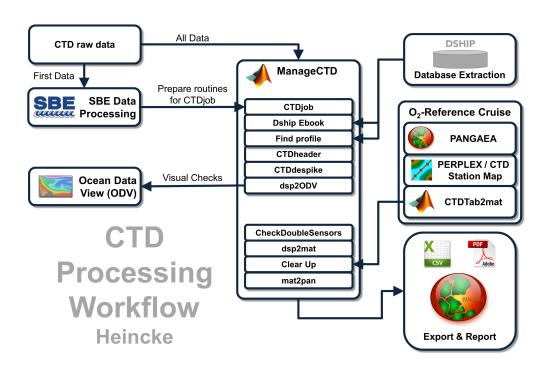


Figure 1: CTD data Processing Workflow



3 Cruise details

Vessel name RV Heincke

Cruise name HE475

Cruise start 25.10.2016 Bremerhaven Cruise end 06.11.2016 Bremerhaven

Cruise duration 13 days

No. of CTD casts 5

4 Sensor Layout

This chapter describes the CTD sensors mounted during this cruise: SBE 911plus CTD (SN: 1015), SBE Instrument Configuration Version 7.23.0.1.

| ID | Sensor Name | Serial No. | Calibration Date |
|----|-------------------------------|------------|------------------|
| 55 | TemperatureSensor | 5354 | 19-Jan-16 |
| 3 | ConductivitySensor | 3810 | 08-Dec-15 |
| 45 | PressureSensor | 1015 | 05-Oct-10 |
| 55 | TemperatureSensor | 5375 | 19-Jan-16 |
| 3 | ConductivitySensor | 2470 | 08-Dec-15 |
| 0 | AltimeterSensor | 46466 | 23-Mar-09 |
| 71 | WET_LabsCStar | 1348DR | 28-Jan-2016 |
| 20 | FluoroWetlabECO_AFL_FL_Sensor | 1365 | 15-Jan-2016 |
| 38 | OxygenSensor | 1597 | 25-May-16 |

5 Processing

Details of processing procedures and processing parameters are described in *CTD Processing Log-book of RV Heincke* (hdl:10013/epic.47427).

Density Inversions and Manual Validation

Obvius outliers were removed manually. For the visual check density inversions > 0.005 kg/m^3 and > 0.01 kg/m^3 were flagged differently for display but removed automatically. Decisions whether the flagged values were manually removed or not are based on the description in *CTD Processing Logbook of RV Heincke* (hdl:10013/epic.47427).



Sensor Differences

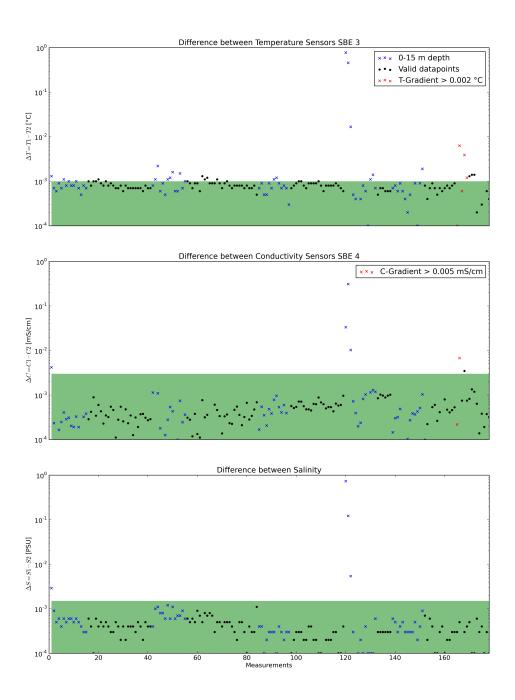


Figure 2: Data accuracy of sensor pairs HE475



6 Results

A complete processing overview for each sensor at each station is summarized in the table in the Appendix (Figure 3).

Double Sensor Check

In Figure 2, the absolute residuals between the two sensorpairs are shown for the measured parameters *Temperature* and *Conductivity* and the derived parameter *Salinity*. Measurements in shallow water depths < 15 m (blue crosses) and gradients between two datapoints exceeding a defined threshold (red crosses) were omitted for accuracy calculation.

| | Accuracy | Measurements re- | Remaining measure- | | |
|--------------|-----------------------|------------------------|--------------------------|--|--|
| | | moved | ments | | |
| Parameter | given by manufacturer | Surface 0-15m + gradi- | within accuracy specifi- | | |
| | | ent filter | cations | | |
| Temperature | $\pm 0.001^{\circ}C$ | 41.01% | 88.57% | | |
| Conductivity | $\pm 0.003mS/cm$ | 39.33% | 99.07% | | |
| Salinity | $\pm 0.0015 PSU$ | 38.20% | 100.00% | | |

Comments

- 5 CTD/RO "on ground" entries in DShip station book
- 5 CTD raw data sets delivered
- 2 CTD casts were made twice on a station (05-1.hex, 05-4.hex)
- 5 CTD casts processed and uploaded
- of these 5 processed CTD casts:
 - 0 data points interpolated
 - 6 data points erased



Result files

Text File (HE475_phys_oce.tab):

The format is a plain text (tab-delimited values) file.

| Column separator | Tabulator "\t" | | | |
|------------------|--|--|--|--|
| Column 1 | Event label | | | |
| Column 2 | Date/Time of event | | | |
| Column 3 | Latitude of event | | | |
| Column 4 | Longitude of event | | | |
| Column 5 | Elevation of event | | | |
| Column 6 | DEPTH, water [m] | | | |
| Column 7 | Pressure, water [dbar] | | | |
| Column 8 | Temperature, water [°C] | | | |
| Column 9 | Conductivity [mS/cm] | | | |
| Column 10 | Salinity [PSU] | | | |
| Column 11 | Temperature, water, potential [°C] | | | |
| Column 12 | Density, sigma-theta [kg/m³] | | | |
| Column 13 | Oxygen [μ mol/l] | | | |
| Column 14 | Oxygen, saturation [%] | | | |
| Column 15 | Attenuation, optical beam transmission | | | |
| Column 16 | Chlorophyll Fluorometer [V] | | | |
| Column 17 | Number of observations | | | |

Processing Report (CTD-HE475-report.pdf):

This PDF document.



| Comments | | | | | | | |
|------------------|--|---|---------------------------------------|--------------------|--------------------|--------------------|---|
| e: | Offset | 0.20 | 0.20 | 0.15 | 0.15 | 0.20 | |
| Oxygen reference | list. (km | 2.11 | 0.03 | 0.03 | 0.01 | 2.54 | |
| охуден | interp erased interp erased interp erased interp erased interp erased interp erased cruise/sss-ccdist. (km) Offset | 0 HE337/17-2 2.11 0.20 | HE337/18-4 | HE337/15-1 | HE337/15-1 | HE337/17-2 | |
| complete | erased | 0 | 0 | 0 | 9 | 0 | 9 |
| lwoo | interp | 0 | 0 | 0 | 0 | 0 | 0 |
| хÀ | erased | | | | 2 | | 2 |
| Oxy | interp | | | | | | 0 |
| Chlorophyll | erased | | | | | | 0 |
| Chlor | interp | | | | | | 0 |
| Trans | erased | | | | 1 | | 1 |
| 1 | interp | | | | | | 0 |
| Sal | erased | | | | 3 | | 9 |
| • | interp | | | | | | 0 |
| Temp | erased | | | | | | 0 |
| ı I | interp | | | | | | 0 |
| Sensor | pair | 1 | 2 | 1 | 1 | 1 | |
| acvan viia | _ LIIE DE4/3_ | 03-1 | 04-1 | 05-1 | 05-4 | 07-1 | |
| Depth | [m] | 38.9 | 40.3 | 38.7 | B 39.5 | B 39.9 | |
| Position | Longitude | 004° 03.40′ [| 004° 05.42' I | 004° 05.43' I | 004° 05.45' E | 004° 03.68′ 8 | |
| Position | Latitude Longitude [m] rile newy 2 pair interp | 5 14:25 55° 18.00' N 004° 03.40' E 38.9 | 06:27 55° 18.41' N 004° 05.42' E 40.3 | 11:28 55° 18.39' N | 14:28 55° 18.38' N | 14:48 55° 17.29' N | |
| Time | - | 14:25 | 06:27 | 11:28 | 14:28 | 14:48 | |
| oted | | 28.10.2016 | 29.10.2016 | 29.10.2016 | 29.10.2016 | 30.10.2016 | |
| Cons Abbs | Gedi Abbi. | CTD/RO | CTD/RO | CTD/RO | CTD/RO | CTD/RO | |
| Station | HE475/ | 0003-1 | 0004-1 | 0005-1 | 0005-4 | 0007-1 | |

Figure 3: CTD data Processing Summary HE475



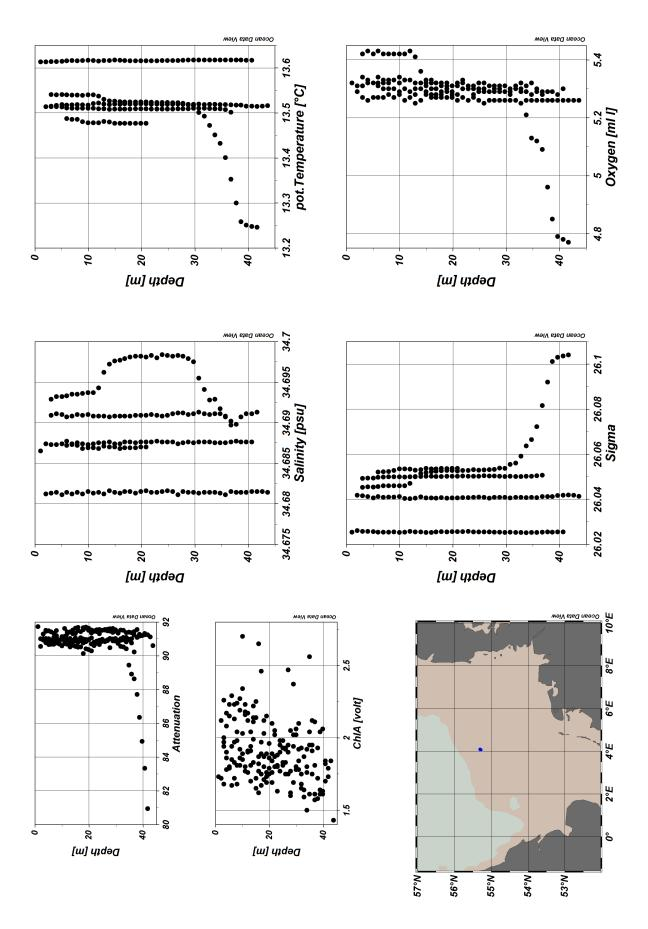


Figure 4: ODV Screenshot of HE475 CTD data Page 8 of 8