



CTD Data RV Heincke HE571

Data Processing Report

Contents

1	Introduction	1
2	Workflow	1
3	Cruise details	3
4	Sensor Layout	3
5	Processing	3
6	Results	5

Contact:

Gerd Rohardt

Alfred-Wegener-Institute

Am Handelshafen 12, D-27570 Bremerhaven, GERMANY

Mail: info@awi.de

Processing Agency:

FIELAX GmbH

Schleusenstr. 14, D-27568 Bremerhaven, GERMANY

Mail: info@fielax.de

Ref.: CTD-HE571-report.pdf	Vers.: 1	Date: 2021/04/08	Status: final	
----------------------------	----------	------------------	---------------	--



1 Introduction

This report describes the processing of CTD raw data acquired by Seabird SBE 911plus CTD on board RV Heincke during expedition HE571.

2 Workflow

The different steps of processing and validation are visualized in Figure 1. The CTD raw data are delivered from Andreas Wisotzki (AWI). The station book of the RV Heincke cruise is extracted from the DAVIS SHIP data base (https://dship.awi.de). The first CTD station and cast is processed manually in SBE Data Processing to configure the *.psa Seabird routines Data Conversion, Wild Edit, Bottle Summary, Split, Translate, Cell Thermal Mass, Loop Edit and Bin Average. The Seabird routines are then run in a batch job CTDjob in ManageCTD to process the complete CTD data set. The downcast of each CTD station/cast is used for further processing. In CTDjob the start record and the lowest altimeter point of the downcast is selected. From the downcast data figures to compare both oxygen sensors are generated. The oxygen sensor choice and the offset between the two oxygen sensors is documented in the processing summary table. With the *Utilities* → *Dship* Ebook function of ManageCTD the DAVIS SHIP station book extraction is used for getting the header information of all CTD stations/casts of the cruise. ManageCTD *Utilities* \rightarrow *Find Profile* function compares station times of the header with the entries in the station book to find out the correct naming of the stations and casts. In CTDheader in ManageCTD the header information of each CTD station/cast is displayed, controlled and corrected if necessary. CTDdespike in ManageCTD is used for a visual check of the data and to erase/interpolate spikes in the data if necessary. Additionally, a sensor pair (Temp1/Sal1 or Temp2/Sal2) is chosen for each station/cast of the RV Heincke cruise in CTDdespike.

ManageCTD *Utilities* \rightarrow *CheckDoubleSensors* controls the quality of temperature and conductivity sensors. For this purpose outliers of too high sensor pair differences could be removed. The data is then converted to spreadsheet format with dsp2odv for visualization of the data in Ocean Data View (ODV). The second visual inspection of the CTD data allows a comparison with data from other CTD casts from close-by stations to verify the oxygen sensor data. Therefore, potential reference cruise data is downloaded from PANGAEA (http://www.PANGAEA.de). The reference data is converted to *.mat format. In the ManageCTD Final Processing the CTD data is displayed together with the reference data. Bad data points, sensors or casts are interpolated or erased from the data set and filters are applied if necessary. The processed CTD data are written to text files and imported to PANGAEA (http://www.PANGAEA.de) for publication.



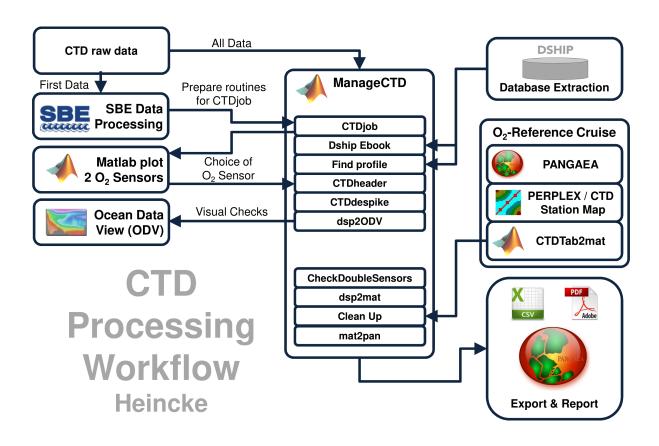


Figure 1: CTD data Processing Workflow



3 Cruise details

Vessel name RV Heincke

Cruise name HE571

Cruise start 21.03.2021 Bremerhaven Cruise end 29.03.2021 Bremerhaven

Cruise duration 9 days
No. of CTD casts 33

4 Sensor Layout

This chapter describes the CTD sensors mounted during this cruise: SBE 911plus CTD (SN: 1015), SBE Instrument Configuration Version 7.23.0.1.

ID	Sensor Name	Serial No.	Calibration Date
55	TemperatureSensor	1373	11-Oct-19
3	ConductivitySensor	1198	17-Sep-19
45	PressureSensor	1015	26-Jan-17
55	TemperatureSensor	2929	13-Sep-19
3	ConductivitySensor	1199	17-Sep-19
0	AltimeterSensor	46466	23-Mar-09
71	WET_LabsCStar	1348DR	28-Jan-2016
20	FluoroWetlabECO_AFL_FL_Sensor	1365	15-Jan-2016
38	OxygenSensor	2292	26-Aug-20
38	OxygenSensor	3654	13-Feb-20

5 Processing

Details of processing procedures and processing parameters are described in *CTD Processing Log-book of RV Heincke* (hdl: 10013/epic.47427).

Density Inversions and Manual Validation

Obvious outliers were removed manually. For the visual check density inversions > 0.005 kg/m^3 and > 0.01 kg/m^3 were flagged differently for display but not removed automatically. Decisions whether the flagged values were manually removed or not are based on the description in *CTD Processing Logbook of RV Heincke* (hdl: 10013/epic.47427).



Sensor Differences

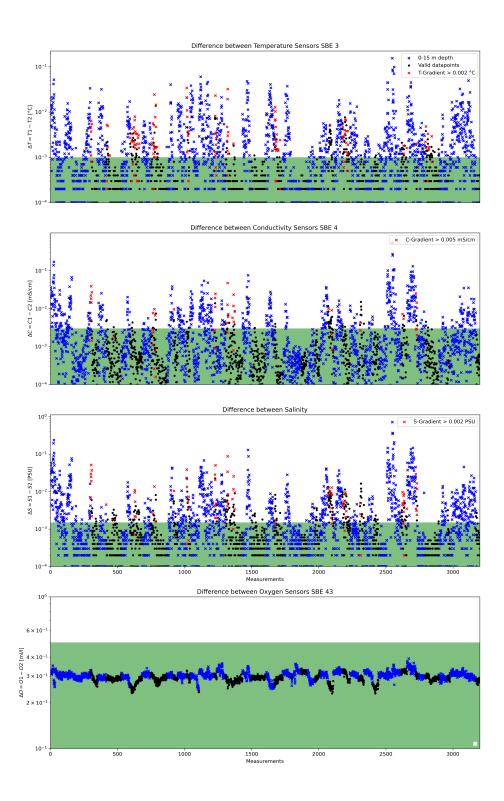


Figure 2: Data accuracy of sensor pairs HE571



6 Results

A complete processing overview for each sensor at each station is summarized in the table in the Appendix (Figure 3).

Double Sensor Check

In Figure 2, the absolute residuals between the sensorpairs are shown for the measured parameters *Temperature* and *Conductivity*, the derived parameter *Salinity* and the measured parameter *Oxygen*. Measurements in shallow water depths < 15 m (blue crosses) and gradients between two datapoints exceeding a defined threshold (red crosses) were omitted for accuracy calculation.

Parameter	Accuracy	Measurements	Remaining
		removed	measurements
	given by manufacturer	Surface 0-15m	within accuracy
		+ gradient filter	specifications
Temperature	±0.001 °C	66.97%	87.32%
Conductivity	$\pm 0.003~mS/cm$	64.31%	94.22%
Salinity	$\pm 0.0015~PSU$	65.34%	81.79%
Oxygen	$\pm 2.0 \% \ of saturation$	62.69%	100.00%

Comments

- 32 CTD "max depth/on ground" entries in DShip station book
- 1 CTD "in the water" entries in DShip station book without comment "max depth/ on ground" (HE571_Stat25_Dship21_1)
- · 33 CTD raw data sets delivered
- 33 CTD casts processed and uploaded
- of these 33 processed CTD casts:
 - 0 oxygen profiles deleted (spiky and not matching to reference casts)
 - 80 data points interpolated
 - 3 data points erased



Result files

Text File (HE571_phys_oce.tab):

The format is a plain text (tab-delimited values) file.

Column separator	Tabulator "\t"
Column 1	Event label
Column 2	Date/Time of event
Column 3	Latitude of event
Column 4	Longitude of event
Column 5	Elevation of event
Column 6	DEPTH, water
Column 7	Pressure, water
Column 8	Temperature, water
Column 9	Conductivity
Column 10	Salinity
Column 11	Temperature, water, potential
Column 12	Density, sigma-theta (0)
Column 13	Oxygen
Column 14	Oxygen, saturation
Column 15	Attenuation, optical beam transmission
Column 16	Fluorometer
Column 17	Number of observations

Processing Report (CTD-HE571-report.pdf):

This PDF document.



Comments																						no "maxdepth/on ground" entry in station book, entry "in the water" used instead													
	Offset	9.0	9.0	9.0	0.5	9.0	0.3	0.2	4.0	9.0	0.3	0.5	9.0	0.5	0.5	0.7	0.5	9.0	9.0	9.0	0.3	0.4 er	0.5	9.0	9.0	9.0	0.7	9.0	0.5	9.0	9.0	0.5	9.0	9.0	
eference	dist. (km)	8.61	11.44	6.02	0.92	16.73	51.29	0.07	80.0	26.18	16.26	13.61	1.16	7.69	0.84	5.32	1.77	0.38	2.73	1.09	0.78	0.55	10.19	0.32	7.18	11.91	1.76	1.57	1.29	1.98	0.77	0.13	13.93	27.47	
Position Depth File Name Sensor Temp Sal Trans Fluor Oxy complete 2 Oxy Sensors Oxygen reference Longitude [m] HE571_ pair	cruise/sss-cc	479/3-1	HE479/23-1	HE479/23-1	HE479/23-1	HE479/12-1	HE479/9-1	HE479/5-1	HE479/7-1	HE479/8-1	HE479/18-1	HE479/8-1	HE479/15-1	HE479/3-1	HE479/23-1	HE479/15-1	HE479/19-1	HE479/18-1	HE479/17-1	HE479/15-1	HE479/10-1	HE479/11-1	HE479/11-1	HE479/12-1	479/3-1	HE479/23-1	HE479/20-1	HE479/21-1	HE479/22-1	HE479/23-1	HE479/14-1	HE479/13-1	HE479/13-1	HE479/13-1	
nsors		0.301	0.310	0.291	0.299	0.294	0.290	0.133	0.289	0.293	0.290	0.297	0.298	0.310	0.288	0.299	0.281	0.278	0.295	0.300	0.288	0.312	908'0	0.304	908'0	0.311	0.311	0.320	0.291	0.313	0.290	0.304	0.322	0.335	
2 Oxy Se	Sensor Offset	3654	3654	3654	3654	3654	3654	3654	3654	3654	3654	3654	3654	3654	3654	3654	3654	3654	3654	3654	3654	3654	3654	3654	3654	3654	3654	3654	3654	3654	3654	3654	3654	3654	
	erased							3																											3
•	sed interp	_				10		3			10	2				2		10	2		2				2	5	5			10		5			3 80
Оху	interp erased					2		.,			2	-				-		2	1		1				1	1	1			2		1			16 3
<u>.</u>	_																																		0
Ξ	interp erased					2					2	-				1		2	1		1				1	-	1			2		1			16
rans	interp erased																																		0
	_					2					2	-				-		2	1		1				+	-	1			2		1			16
Sal	rp erased																																		0
	sed interp	_				2					2	_				_		2	1		1				-	1	1			2		1			0 16
Temp	interp erased					2					2	1				1		2	1		1				1	1	1			2		1			16 0
Sensor	_																																		
File Name HE571		Stat02_Dship1_1	StatD1_Dship2_1	StatD2_Dship3_1	Stat34_Dship4_1	Stat27_Dship5_1	Stat12_Dship6_1	Stat11_Dship7_1	Stat9_Dship8_1	Stat7_Dship9_1	Stat16_Dship10_1	Stat14_Dship11_1	Stat22_Dship12_1	Stat02_Dship13_1	Stat34_Dship14_1	Stat28_Dship15_1	Stat30_Dship16_1	Stat19_Dship17_1	Stat21_Dship18_1	Stat22_Dship19_1	Stat23_Dship20_1	Stat25_Dship21_1	Stat37_Dship22_1	Stat26_Dship23_1	Stat02_Dship24_1	StatD1_Dship25_1	Stat31_Dship26_1	Stat32_Dship27_1	Stat33_Dship28_1	Stat34_Dship29_1	Stat35_Dship30_1	Stat36_Dship31_1	Stat37_Dship32_1	Stat39_Dship33_1	
Depth	[-	-	19.1	-	-	_	-	-	-	-	-	-	10.8			_			_		6.6	_	_	-	$\overline{}$				-	23.3			\neg	
Position	2000	008° 04,863' E	307° 44,184' E	007° 43,960' E	307° 48,315' E	307° 53,240' E	308° 10,887' E	008° 09,763' E	307° 42,288' E	007° 10,403' E	307° 07,277' E	34,882' E	307° 49,612' E	008° 05,858' E	307° 48,127' E	37,784' E	07° 04,695' E	307° 05,579' E	007° 29,641' E	007° 49,580' E	08° 09,492' E	008° 20,981' E	008° 19,963' E	308° 06,780° E	008° 06,372' E	007° 43,528' E	006° 59,839' E	007° 15,411' E	32,522' E	307° 48,642' E	008° 03,955' E	308° 13,678' E	008° 24,647' E	308° 37,106' E	
Position	9	53° 50,533' N (3° 49,465' N (3° 52,840' N	3° 55,097' N	4° 06,155' N (4° 32,220' N (54° 42,478' N (4° 36,743' N (4° 29,874' N (4° 19,133' N (4° 22,536' N (4° 18,461' N (53° 50,294' N (3° 55,609' N (4° 04,602' N (3° 59,745' N (4° 10,621' N (4° 14,225' N (4° 18,434' N	54° 22,373' N (54° 13,974' N	54° 08,222' N (4° 10,803' N (3° 50,132' N (3° 49,331' N (3° 47,552' N (3° 50,398' N (3° 53,288' N (3° 56,160' N (53° 57,419' N (4° 02,684' N (3° 58,920' N (3° 57,355' N	
Time		10:46 5	12:26 5	13:19 5	14:04 5	15:41 5	5:33 5	6:53 5	8:54 5	12:03 5	13:30 5	15:30 5	16:51 5	10:27 5	12:03 5	13:31 5	15:58 5	6:38 5	8:41 5	10:25 5	12:00 5	13:27 5	14:28 5	15:38 5	11:41 5	13:15 5	15:52 5	6:34 5	7:55 5	9:13	10:30	11:43	12:56	14:12	
Date								23.03.2021	23.03.2021	23.03.2021	23.03.2021			24.03.2021		24.03.2021	24.03.2021					25.03.2021	25.03.2021	25.03.2021	26.03.2021	26.03.2021		_			-	27.03.2021	27.03.2021	27.03.2021	
Gear Abbr.		П	Г	Г	Г	Г					Г		Г	CTD ;								СТБ	Г	Г		П					CTD ;			П	
Station HE571	-	1-1	2-1	3-1	4-1	5-1	6-1	7-1	8-1	9-1	10-1	11-1	12-1	13-1	14-1	15-1	16-1	17-2	18-1	19-1	20-1	21-1	22-1	23-1	24-1	25-1	26-1	27-1	28-1	29-1	30-1	31-1	32-1	33-1	

Figure 3: CTD data Processing Summary HE571 Page 7 of 8



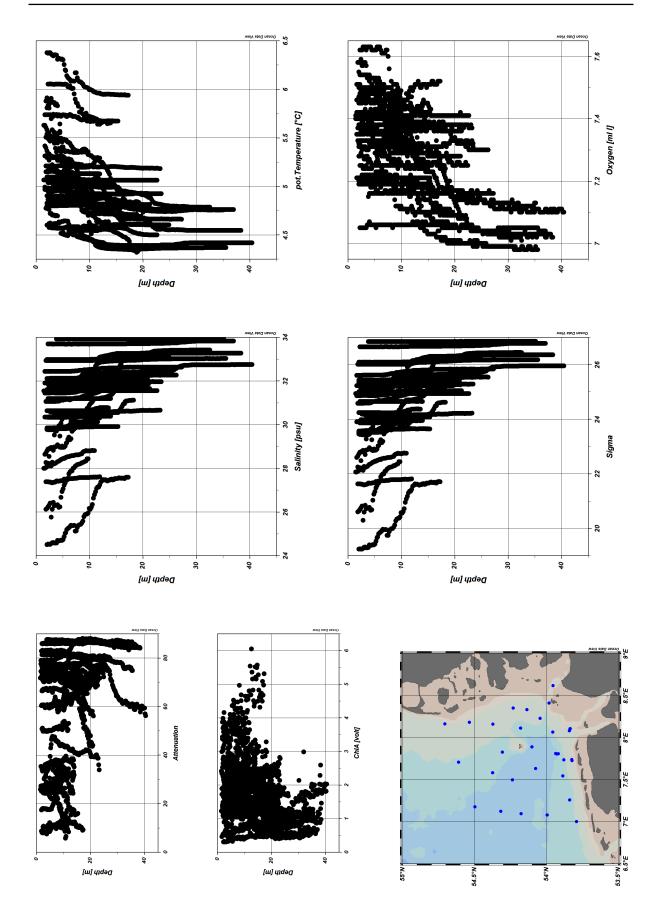


Figure 4: ODV Screenshot of HE571 CTD data

Page 8 of 8